### 3.6.5.1 Aquatic Habitat for High Priority Protection

The QHA analysis resulted in a list of priorities for habitat protection (Figure 28; Appendix 4, Table 32). The rankings are based on the greatest value gained by protecting a given reach. In other words, the highest ranked reach is the reach in the best overall condition resulting in the greatest benefit from protecting it. The South Fork Burnt River 2 was the reach with the highest protection ranking in the subbasin. It was followed by South Fork Burnt River 1, West Fork Camp Creek (Burnt R.), North Fork Burnt River 4 and Pritchard/Lawrence Creek to round out the top 5.

### 3.6.5.2 Aquatic Habitat to Reestablish Access

Several of the subbasin's reaches would benefit from reestablishment of access for fish. Notably, Clark's Creek, Burnt River 7, Auburn Creek, Big Creek, Camp Creek East Fork (Burnt R.), Burnt River 8, Job Creek, Middle Fork Burnt River, North Fork Burnt River 2 & 3 and Trout and Camp Creeks were rated at 25% of optimum or less and would benefit from efforts to reestablish access.

#### 3.6.5.3 Aquatic Habitat for Restoration

The QHA analysis resulted in a list of priorities for habitat restoration (Figure 28; Appendix 4, Table 32). The rankings are based on the greatest habitat value gained by conducting restoration activities. Based on this ranking, the highest priority reach for habitat restoration in the subbasin is Clark's Creek. It was followed by Sisely and Jordan Creeks, North Fork Burnt River 3, Alder Creek 1, and Pritchard and Lawrence Creeks.

# 4. Inventory of Existing Activities (Private, Local, State, Federal)

# 4.1. Existing Legal Protection

#### Protected Areas

### **US Forest Service**

• Monument Rock Wilderness Area. Some of the streams that form the headwaters of the South Fork Burnt River lie within the Monument Rock Wilderness Area. At the southernmost edge of the Blue Mountains, this 19,620-acre wilderness with its alpine, once glaciated ridges offers views across much of northeast Oregon. Elevations of the wilderness range from 5,200 to 7,800 feet. Most recreational use of the wilderness is during hunting seasons.

### **US Bureau of Land Management**

• Oregon Trail Area of Critical Environmental Concern. Seven parcels of public lands with remnants of the Oregon National Historic Trail, encompassing approximately 1,495 acres, are designated and will be managed as an ACEC to preserve the unique historic resource and visual qualities of these areas. These lands are located within both the Burnt and Powder River subbasins.

• Unity Reservoir Bald Eagle Nest Habitat Area of Critical Environmental Concern. Approximately 360 acres of BLM managed lands on the North Fork of the Burnt River will be managed to protect habitat consistent with the Endangered Species Act and Pacific States Bald Eagle Management Plan.

# 4.2. Existing Plans

### **O** US Forest Service and Bureau of Land Management

The U.S. Forest Service is required to manage habitat to maintain viable populations of anadromous fish and other native and desirable non-native vertebrate species. A Land and **Resource Management Plan** (Forest Plan) was developed for the Wallowa-Whitman National Forest (USDA 1990). This Forest Plan guides all natural resource management activities, establishes forest-wide multiple-use goals and objectives, and establishes management standards and guidelines for the Wallowa Whitman National Forest. The forest plan is currently under revision.

The Bureau of Land Management, in accordance with the Federal Land Policy and Management Act of 1976, is required to manage public lands to protect the quality of scientific, scenic, historical, ecological, environmental, air and atmospheric, water resource, and archeological values. A **Resource Management Plan** was developed for the Vale District Office, Baker Resource Area (USDI 1989). Both the USFS and BLM are required by the Clean Water Act to ensure that activities on administered lands comply with requirements concerning the discharge or run-off of pollutants.

In the Columbia River Basin, the Forest Service and the Bureau of Land Management manage salmonid habitat under the direction of **PACFISH** (USDA and USDI 1994) and **INFISH** (Inland Native Fish Strategy; USDA 1995). These interim management strategies aim to protect areas that contribute to salmonid recovery and improve riparian habitat and water quality throughout the Basin, including the Burnt River subbasin. These strategies have also facilitated the ability of the federal land managers to meet requirements of the ESA and avoid jeopardy. PACFISH guidelines are used in areas east of the Cascade Crest for anadromous fish. INFISH is for the protection of habitat and populations of listed resident fishes outside anadromous fish habitat.

The **Interior Columbia Basin Ecosystem Management Project** (ICBEMP) is a regional-scale land-use plan that covers 63 million acres of federal lands in Oregon, Washington, Idaho, and Montana <u>http://www.icbemp.gov/</u>.

The Bureau of Land Management is developing the **Northeastern Oregon Assembled Land Exchange** (NOALE) for the retention, exchange, and disposal of public land (USDI 1998). The goal of the exchange is to enable the BLM to more effectively meet ecosystem management objectives, to consolidate BLM managed lands for more effective and efficient resource protection, enhancement, and use; and to ensure that retained lands have sufficient public benefit to merit the costs of management (Land Exchange Act).

**D** US Fish and Wildlife Service

The U.S. Fish and Wildlife Service administers the Endangered Species Act (ESA) for resident fish and wildlife. This act provides for the development of **Recovery Plans** and directs enforcement of federal protection laws.

The USFWS also administers the **Lower Snake River Fish and Wildlife Compensation Plan (LSRCP)** authorized by the Water Resources Development Act of 1976 (Public Law 94-587). The goal of the LSRCP is to mitigate and compensate for fish and wildlife resource losses caused by construction and operation of the four lower Snake River dams and navigation lock projects (FWS 1998).

# NOAA Fisheries

The National Oceanic and Atmospheric Administration administers the **ESA** as it pertains to anadromous fish only. NOAA Fisheries has jurisdiction over actions pertaining to Snake River spring and fall Chinook salmon and Snake River Basin Steelhead where they occur in the subbasin.

# **Calculation** Environmental Protection Agency

The U.S. Environmental Protection Agency is responsible for implementing and administering the **Clean Water Act** (CWA). Accelerated and strengthened efforts to achieve clean water and aquatic habitats was the intent of the Clean Water Initiative (1998), the core of which is the **Clean Water Action Plan (CWAP)**, a federal partnership to promote and enhance locally based watershed improvements (the Unified Federal Policy for Ensuring a Watershed Approach to Federal Land and Resource Management). Restoration strategies called **Total Maximum Daily Loads (TMDL)** are being developed for the Columbia River mainstem and tributaries (including the Burnt River subbasin), based on court orders and negotiated agreements through CWA litigation. EPA serves an oversight and advisory role in development of TMDLs.

Senate Bill 1010

Senate Bill 1010 gives the Oregon Department of Agriculture (ODA) management authority to develop Water Quality Management plans for agricultural lands where such actions are required by state or federal law, such as TMDL requirements. The **Water Quality Management Plan** should be crafted in such a way to assist landowners in the local area in prevention and control of water pollution resulting from agricultural activities.

Oregon Plan

Passed into law in 1997 by Executive Order, the **Oregon Plan for Salmon and Watersheds** (<u>http://www.oregon-plan.org/</u>) and the **Steelhead Supplement to the Oregon Plan** outlines a statewide approach to ESA concerns based on watershed restoration and ecosystem management to protect and improve salmon and steelhead habitat in Oregon.

**Oregon** Department of Fish and Wildlife

Oregon Department of Fish and Wildlife is responsible for protecting and enhancing Oregon fish and wildlife and their habitats for present and future generations. Management of the fish and wildlife and their habitats in the Burnt River Subbasin is guided by ODFW policies and federal and state legislation. Direction for ODFW fish and wildlife management and habitat protection is based on the amendments and statutes passed by the Oregon Legislature. For example, **Oregon Administrative Rule (OAR) 635 Division 07 – Fish Management and Hatchery Operation** sets forth policies on general fish management goals, the **Natural Production Policy**, the **Wild Fish Management Policy**, and other fish management policies and **OAR 635 Division 008 – Department of Wildlife Lands** sets forth management goals for each State Wildlife Area. Another pertinent ODFW policy is the **Oregon Guidelines for Timing of In-Water Work** to **Protect Fish and Wildlife Resources** (ODFW 1997b). In addition to the OAR's, ODFW has developed a variety of species-specific management plans. http://www.dfw.state.or.us/

- Mule Deer Management Plan (2003)
- Elk Management Plan (2003)
- Bighorn Sheep and Rocky Mountain Goat Management Plan (2003)
- Cougar Management Plan (1993)
- Black Bear Management Plan (1987)
- Migratory Game Bird Program Strategic Management Plan (1993)
- Oregon Wildlife Diversity Plan (1999)
- Oregon's Trout Plan
- Warmwater Fish Plan

- Comprehensive Plan for Production and Management of Oregon's Anadromous Salmon and Trout, Part III: Steelhead Plan
- Native Fish Conservation Policy

# **Oregon** Department of Agriculture

The Department of Agriculture has developed the **Oregon Noxious Weed Strategic Plan** to assist in controlling the spread of noxious weeds on public and private land.

**Oregon** Department of Forestry

The Oregon Department of Forestry enforces the **Oregon Forest Practices Act** (OAR 629-Division 600 to 680 and ORS 527) regulating commercial timber production and harvest on state and private lands. The OFPA contains guidelines to protect fish bearing streams during logging and other forest management activities, which address stream buffers, riparian management, and road maintenance.

**County Governments** 

County Commissioners have established **Comprehensive Plans** for land use within each county in Oregon. The Plan is designed to establish certain regulatory control over specific activities to 1) ensure open space, 2) protect scenic, historic, and natural resources for future generations, and 3) promote healthy and visually attractive environments in harmony with the natural landscape. Big game winter range and certain sensitive species sites are offered some protection by county plans. Some counties also assist with funding of county watershed activities in collaboration with OWEB.

**D** Powder Basin Watershed Council

Under House Bill 2215 and its successor, HB 3441, the State of Oregon has authorized the formation of watershed councils in an attempt to include local knowledge and cooperation in addressing Oregon's environmental issues. Baker County has convened and legally recognizes this Council as empowered to shoulder the responsibility of retaining, restoring and enhancing the health of its watersheds. The Council's mission is to: Analyze watershed conditions, develop short and long-range plans and projects to protect or improve watershed conditions, educate the people in the community about the watershed conditions and function, enlist the people in the community to participate in the projects, develop peer and/or legislative partnerships when needed to achieve results and remain in compliance with legislative and legal requirements.

# 4.3. Existing Management Programs

# Bonneville Power Administration

The Bonneville Power Administration has mitigation responsibility for fish and wildlife restoration under the **Fish and Wildlife Program** of the Northwest Power and Conservation Council as related to hydropower development. It is also accountable and responsible for mitigation related to federal Biological Opinions and Assessments for recovery of threatened, endangered, and sensitive species. The recently released FCRPS Biological Opinion calls for the BPA to expand habitat protection measures on non-federal lands. BPA plans to rely on the Council's program as its primary implementation tool for the FCRPS BiOp off-site mitigation requirements.

# **D** U.S.D.A. Natural Resources Conservation Service

Within the U.S. Department of Agriculture (USDA), the Natural Resources Conservation Service (NRCS) oversees the implementation of conservation programs to help solve natural resource concerns. The **Environmental Quality Incentives Program** (EQIP), established in the 1996 Farm Bill, provides a voluntary conservation program for farmers and ranchers who face serious threats to soil, water, and related natural resources. The **Conservation Reserve Program** (CRP) puts sensitive croplands under permanent vegetative cover. The **Conservation Reserve** 

**Enhancement Program** (CREP) helps to establish forested riparian buffers. The **Wetlands Reserve Program** (WRP) helps with wetland restoration efforts. The NRCS assists landowners to develop farm conservation plans and provides engineering and other support for habitat protection and restoration (PL 566). Additional programs administered by the NRCS include the **Grassland Reserve Program**, **Wildlife Habitat Incentives Program**, **Conservation Security Program**, **Forest Land Enhancement Program** and **Farm and Ranch Lands Protection Program**.

# **Oregon State Police**

The Fish and Wildlife Division of the Oregon State Police (OSP) is responsible for enforcement of fish and wildlife regulations in the State of Oregon. **The Coordinated Enforcement Program** (CEP) promotes effective enforcement by coordinating enforcement priorities and plans by and between OSP officers and ODFW biologists.

# **C** Blue Mountains Elk Initiative

The **Blue Mountains Elk Initiative** is a federal, private, state and tribal partnership to improve elk habitat in the Blue Mountains of Oregon and Washington. The mission of the Initiative is to more effectively manage elk and elk habitat in the Blue Mountains with an emphasis on working closely with landowners to alleviate damage, using more than 90 percent of funding for on-the-ground projects and obtaining consensus on elk management from all partners and interested groups.

# 

OWEB provides funding for locally administered **Small Grants Program** from the watershed improvement fund.

**D** Baker County Noxious Weeds

The **Baker County Noxious Weed Cost Share Program** provides assistance in control of specified weeds and it funded by a county weed levy.

**Oregon** Department of Agriculture

The Weed Board Grants Program is tied to Oregon Lottery funds.

**D** Bureau of Land Management

Taylor Grazing Act **Rangeland Improvement Program** funds are administered by the BLM and funded from grazing fees.

# 4.4. Existing Restoration and Conservation Projects

Much of the Burnt River subbasin is in private ownership. Therefore, much of the conservation and restoration activity undertaken in the subbasin is done on private land and with private funding. There is no central clearinghouse for information on these activities and there is little willingness among landowners to discuss activities on their land with representatives of a government agency. A request from the subbasin planning lead entity, the Baker County Association of Soil and Water Conservation Districts, to government agencies and private landowners for information on projects undertaken in the last five years went unanswered. Therefore, no list of existing projects is presented at this time.

# 4.5. Gap Assessment of Existing Protections, Plans, Programs and Projects

Without a centralized list of the projects under way and/or completed in the subbasin, an assessment of gaps in those projects and programs is problematic. Nevertheless, the aquatic and terrestrial assessments generally validate the direction of recent conservation and restoration activities in the subbasin and emphasize the need to continue these activities on a larger scale.

Much of the conservation and restoration work undertaken recently in the subbasin has been on private land. These projects are approached opportunistically, that is when funding and landowner willingness permit. Private landowners have participated in habitat restoration for a variety of reasons: a desire to improve habitat, fear of future regulation, testimonials from other participating landowners, cost share opportunity, etc. Although there may have been higher priority actions, or higher priority reaches in which to pursue conservation and/or restoration, those actions or areas may have been inaccessible due to lack of landowner participation and/or funding.

We believe there are sufficient protective mechanisms, laws, management plans and programs to provide the framework for habitat protection and restoration in the subbasin. Additionally projects over the last decade have generally targeted the same limiting factors as have been identified in this assessment. The QHA model may assist subbasin planners to more precisely target restoration work to stream reaches, watersheds and fish populations where the work will be the most beneficial to aquatic habitats and fish populations.

# 5. Management Plan

# 5.1. Vision for the Subbasin

### **Our Vision:**

The Vision for the Burnt River subbasin is to work through a collaborative process to achieve a healthy and sustainable ecosystem with diverse and abundant aquatic and terrestrial species and their habitats which also supports the social, cultural and economic well-being of the local communities within the subbasin for the benefit of present and future generations.

#### Goal:

Implementation of a partnership-driven Management Plan that protects and enhances the natural ecological functions, habitats and biological diversity while sustaining the economic and social vitality of the communities in the region.

# 5.2 **Biological Objectives**

#### **Objectives:**

- 1. Promote watershed and community health through innovation and cooperation by engaging all stakeholders through an open, assessable and collaborative process.
- 2. Maintain or improve watershed conditions for water quality and quantity by assessing water supply and use, and developing strategies for meeting current and future both instream and out-of-stream objectives..
- 3. Maintain or improve fish and wildlife habitats to support recovering populations of threatened or endangered species, diverse populations of native species and sustainable populations of recreationally valued species.
- 4. Use credible scientific information to understand, protect and improve the most critical aspects of a healthy watershed.

#### **Guiding Principles:**

- 1. Promote healthy ecosystems within the context of a natural resource based economy.
- 2. Encourage collaborative means to develop projects within small watershed areas (microwatershed projects) and partnerships between private landowners and public agencies on mixed ownerships. This method will allow stakeholders and agencies to work together for the benefit of the watershed and create win-win situations.
- 3. Use methods that result in self-sustaining restoration compared to methods that require continued maintenance or periodic reestablishment.
- 4. Balance the use of passive and active restoration projects. Passive restoration aims at addressing the activities that are causing degradation or preventing recovery. Active restoration is used where past activities prevent natural processes (or cause slow recovery) from being effective.
- 5. Emphasize strategies aimed at restoring watershed processes and functions over treatment of conditions. Priority will be given to projects that benefit a number of factors.
- 6. Use principles of adaptive management to learn from experience compared to using inflexible standards and guides for restoration projects.

# 5.3. Prioritized Strategies

Generic aquatic and terrestrial strategies are listed below. The list is organized by general purpose and type of action or project. When combined with the spatial extent of limiting factors in the subbasin and in watersheds as summarized above in Section 3.5, this list constitutes the Aquatic and Terrestrial Strategies. Site-level projects can then be proposed to carry out the Burnt Subbasin Plan Strategies, and meet the needs of the NWPPC Columbia Fish and Wildlife Program.

The term "Improve" is being used to describe an action that will be set forth by standards of the agencies or landowners on a site specific basis and to a point ecologically, environmentally and economically practical and feasible.

# 5.3.1. Aquatic Species

- 1) Purpose: Improve Riparian and Wetland Habitats
  - a. Proper grazing management
  - b. Establish buffers and riparian fencing
  - c. Reestablish wetlands
  - d. Seeding and planting vegetation
  - e. Conservation Easements
- 2) Purpose: Improve Stream Channel Processes
  - a. Develop off-channel habitat
  - b. Remove/modify levies, berms, or dikes where appropriate
- 3) Purpose: Reduce Water Pollution
  - a. Irrigation and water management
  - b. Pesticide management
  - c. Nutrient management
  - d. Sewage and stormwater

- 4) Purpose: Reduce Upland Erosion and Sedimentation
  - a. Agricultural lands irrigated cropland, pasture and rangeland
  - b. Forest management
- 5) Purpose: Improve In-stream channel habitat
  - a. Large woody debris, boulder placement
  - b. Bank stabilization
- 6) Purpose: Improve habitat connectivity and fish passage
  - a. Fish passage at dams and irrigation water diversion structures
  - b. Barriers at roads (culverts)
  - c. Barriers created by dewatered reaches
  - d. Approved fish screens
- 7) Purpose: Minimize detrimental effects of exotic species
  - a. Education and enforcement to prevent illegal introductions
  - b. Exotic species management
- 5.3.2. Terrestrial Species
  - 1) Purpose: Achieve healthy forest ecosystem function and processes
    - a. Prescribed fire
    - b. Selective thinning and fuels reduction
    - c. Road management and off-road travel
  - 2) Purpose: Improve riparian habitat function
    - a. Develop site-specific grazing management prescriptions
    - b. Provide water developments in adjacent upland areas to encourage cattle/wildlife use of non-riparian habitats
    - c. Pasture and exclosure fencing
    - d. Encourage a diversity of shrub species
    - e. Identify areas with impaired function and prescribe restoration techniques that will restore hydrologic and ecologic functioning
  - 3) Improve Sage-brush steppe habitats
    - a. Control Juniper encroachment
    - b. Sage-brush control in appropriate areas
    - c. Encourage reestablishment of native vegetation
    - d. Noxious weed control

# 5.4 Consistency with ESA/CWA Requirements

These areas are addressed throughout the document.

# 5.5 Research, Monitoring and Evaluation

The focus of our Monitoring and Evaluation program below is on the strategy level, not on the project level. It is not intended to be 'field ready', rather it is a first step in program development. Current or on-going projects frequently incorporate the Monitoring and Evaluation needs identified in this section.

A list of short-term indicators to measure the successful implementation of strategies that achieve desired objectives, and the expected long-term biological outcome, are provided to guide monitoring in the Burnt River subbasin (Table 26, Table 27).

**Table 26.** Indicators and expected biological outcome used to evaluate success of implemented strategies in achieving AQUATIC objectives in the Burnt subbasin.

| Objective   | Strategy  | Short-term Indicators<br>to measure success   | Long-term<br>Biological Outcome  |
|---|---|---|--|
| Maintain and increase<br>bull trout abundance<br>(greater that or equal<br>to 500 adults) within<br>each of the local<br>population<br>watersheds as<br>identified by US Fish<br>and Wildlife | Maintain existing<br>local population<br>levels by protecting or<br>improving existing<br>water temperature,<br>stream flows, habitat<br>quality and invasion<br>from non-native<br>species                                   | Non-declining trends in<br>water temperature,<br>flow, habitat quality,<br>passage  | Non-declining<br>population trends   |
|   | Increase populations<br>to at least 500 adults<br>within each defined<br>watershed  | Increased population  | Increased population   |
|   | By 2020, assess and<br>implement activities<br>which will maintain<br>or improve habitat<br>within each defined<br>watershed  | Improved habitat  | Expanded abundance   |
| Ensure continued<br>existence of redband<br>trout populations at or<br>near current levels  | Expedite analysis of<br>archived data and<br>encourage additional<br>genetic sampling   | Genetic baseline and/or<br>profiles of redband<br>trout   | Long-term<br>population viability  |
|   | Improve degraded<br>habitat to promote<br>natural distribution of<br>native resident fish   | Improved habitat  | Expanded abundance   |
| Improve flow in<br>limited reaches and<br>spring complexes  | Assessments for<br>designation of<br>adequate flow<br>requirements where<br>appropriate   | Number of adequate flow designations  | Improved<br>populations, viability,<br>distribution and<br>abundance of aquatic<br>species |
|   | Continue and expand<br>efforts aimed at<br>increasing base flows<br>and improve flow<br>timing through<br>riparian and wetland<br>enhancements.<br>Implement forest and<br>agricultural Best<br>Management<br>Practices (BMP) | Increase base flows.<br>Hydrograph<br>improvements. Number<br>of forest and<br>agricultural BMPs<br>implemented and<br>acreage affected | Improved population<br>and abundance of<br>aquatic species                                 |

| Reduce water           | Improve riparian and    | Hydrograph               | Improved population |
|------------------------|-------------------------|--------------------------|---------------------|
| temperatures to levels | wetland areas to        | improvement,             | and abundance of    |
| meeting applicable     | restore hydrologic      | increased flows,         | aquatic species     |
| water quality          | function and where      | decreased stream         |                     |
| standards for life     | impairment has          | temperatures             |                     |
| stage specific needs   | impacted                | 1                        |                     |
| of aquatic focal       | temperatures            |                          |                     |
| species                | Promote efforts aimed   | Increased shading,       | Improved population |
|                        | at increasing           | increased miles of       | and abundance of    |
|                        | streamside shading      | streams meeting shade    | aquatic species     |
|                        | _                       | and temperature criteria |                     |
| Reduce instream        | Reduce sediment         | Embeddedness             | Improved population |
| sedimentation to       | inputs by               |                          | and abundance of    |
| levels that meet       | cooperatively           |                          | aquatic species     |
| applicable water       | implementing            |                          | 1 1                 |
| quality standards and  | practices that address  |                          |                     |
| measures and           | problems from           |                          |                     |
| establish and upward   | logging, mining,        |                          |                     |
| trend in the number    | agriculture and other   |                          |                     |
| of stream miles        | historic and current    |                          |                     |
| meeting such criteria  | sediment-producing      |                          |                     |
| C                      | activities              |                          |                     |
| By 2015, develop a     | Target nutrient         |                          |                     |
| nutrient allocation    | additions or reduction  |                          |                     |
| plan for the subbasin  | efforts accordingly to  |                          |                     |
| which investigates the | benefit aquatic and     |                          |                     |
| potential benefits to  | terrestrial species     |                          |                     |
| fish and wildlife of   | <u>^</u>                |                          |                     |
| nutrient additions or  |                         |                          |                     |
| reductions             |                         |                          |                     |
|                        |                         |                          |                     |
| Reduce number of       | Modify or remove, if    | Decreased number of      | Expanded population |
| artificially blocked   | possible, known         | barriers                 | and diversity of    |
| streams                | barriers limiting       |                          | species             |
|                        | aquatic species         |                          |                     |
|                        | Modify or remove, if    | Decreased number of      | Expanded population |
|                        | possible, human-        | barriers                 | and diversity of    |
|                        | caused barriers         |                          | species             |
| Improve aquatic        | Continue aquatic        | Upward trend in habitat  | Improved population |
| habitat diversity and  | habitat improvement     | conditions including:    | and abundance of    |
| complexity in          | efforts consistent with | Embeddedness/fines,      | aquatic species     |
| tributary and          | existing federal, state | temperature, riparian    |                     |
| mainstem where focal   | and local habitat       | condition, high/low      |                     |
| species populations    | improvement plans       | flows, bank stability,   |                     |
| are limited            | and guidelines          | structure                |                     |
|                        |                         | density/distribution,    |                     |
|                        |                         | water quality            |                     |
|                        | Address priority        | Improved riparian        | Improved population |
|                        | problems with           | condition, decreased     | and abundance of    |
|                        | protection and          | temperature, decreased   | aquatic species     |

| restoration activities<br>designed to promote<br>development of more<br>complex and diverse<br>habitats through<br>improved watershed<br>condition and<br>function. This will<br>involve coordination<br>of activities aimed at<br>individual<br>components such as<br>temperature and<br>sedimentation | embeddedness/fines,<br>increased base flow  |  |
|---|---|--|
| Improve ecosystem<br>functions – identify<br>and rehabilitate<br>upland, riparian and<br>wetland areas  | Improved riparian<br>condition, decreased<br>temperature, decreased<br>embeddedness/fines,<br>increased base flow | Improved population<br>and abundance of<br>aquatic species |

**Table 27.** Indicators and expected biological outcome used to evaluated success of implemented strategies in achieving terrestrial objectives in the Burnt subbasin.

| Objective  | Strategy  | Short-term<br>Indicators to<br>measure success of<br>Strategy  | Long-term Biological<br>Outcome   |
|--|---|--|---|
| Protect and improve<br>existing quality,<br>quantity and diversity<br>of native plant<br>communities<br>providing habitat to<br>native wildlife<br>species by preventing<br>the introduction of<br>noxious weeds and<br>invasive exotic plants | Prevent noxious weed<br>infestations by<br>minimizing ground-<br>disturbing activities in<br>habitats highly<br>susceptible to weed<br>invasion through local<br>cooperation and<br>revegetation following<br>disturbance | Reduction in the<br>number of new<br>infestations,<br>decreasing number of<br>acres that need to be<br>treated each year.<br>Reduction of acreage<br>of incidents of<br>invasive noxious plant<br>infestations related to<br>fire impacts. | Native plant<br>communities without<br>invasive noxious plant<br>problems |
| into native habitats   | Prevent dispersal by<br>encouraging the use of<br>weed-free seeds and<br>feeds. Limit the<br>transportation of weed<br>seeds and other<br>propagules from<br>vehicles and livestock                                       | Programs<br>implemented and<br>policies enacted, such<br>as establishment of<br>weed-free regulations,<br>posting of signs<br>regarding weed-free<br>seed use and others   | Fewer opportunities<br>for introductions                                  |

|   | Minimize<br>establishment of new<br>invaders by<br>supporting early<br>detection and<br>eradication programs  | Reduction in the<br>number of new<br>infestations,<br>decreasing number of<br>acres that need to be<br>treated each year. | Native plant<br>communities without<br>invasive noxious plant<br>problems   |
|---|---|---|---|
| Reduce the extent and<br>density of established<br>noxious weeds and<br>restore native habitats         | Treat weed<br>infestations using the<br>area and species<br>identified and<br>prioritized by Baker<br>County Weed Board   | Number of infested<br>acres treated.<br>Number of<br>infestations treated   | Reduced number of<br>infestations.<br>Reduced acreage of<br>infestations  |
|   | Control or mitigate for<br>the adverse impact of<br>invasive vegetation in<br>reservoir drawdown<br>zones   | Number of infested<br>acres in drawdown<br>(net reduction in<br>infestation)  | Reduced acreage of infestations   |
|   | Reestablish native<br>plant communities<br>after successful weed<br>eradication efforts   | Acres of restored native habitat  | Increase in native<br>plant communities<br>without invasive<br>noxious weed<br>problems                                     |
|   | Encourage BMP and<br>land use that will<br>decrease the<br>likelihood of invasion.<br>Use the most effective<br>and environmentally<br>appropriate biological,<br>mechanical or<br>chemical treatments<br>for control | Implementation rates<br>of BMPs   | Native plant<br>communities without<br>invasive noxious<br>weeds problems and<br>more environmentally<br>sound              |
| Manage forest and<br>shrub-steppe habitats<br>that would allow<br>ecosystem processes<br>and succession | Increase fire<br>suppression efforts in<br>shrub-steppe to limit<br>the size and intensity<br>of wildfires to mimic<br>the historic fire regime   | Number of acres<br>burned and long-term<br>alterations to<br>vegetative structure   | Reduced risk of high<br>intensity fires<br>Reduction in coverage<br>of non-native annuals                                   |
|   | Rehabilitate burned<br>area following<br>methods to increase<br>seed germination<br>success. Emphasize<br>use of native shrub,<br>grass and forb species<br>in rehabilitation seed<br>mixture, when<br>possible       | Number of acres<br>successfully treated<br>and restored to native<br>sagebrush habitat                                    | Increased shrub-<br>steppe and forest<br>habitat<br>Improved shrub-<br>steppe and forest<br>habitat quality and<br>quantity |

|   | Avoid damage,                           |                                    | Habitat fore perennial                |
|---|---|------------------------------------|---------------------------------------|
|   | maintain and improve                    |                                    | native species are not                |
|   | existing native species                 |                                    | damaged in the long-                  |
|   | during rehabilitation<br>efforts        |                                    | term by rehabilitation efforts        |
| Deduce the negative                       | Reduce or eliminate                     | Undata allatmanta                  | Increased number of                   |
| Reduce the negative impacts of livestock  | grazing impacts by                      | Update allotments management plans | livestock operations                  |
| grazing on the fish,                      | encouraging                             | and adhere to                      | compatible with                       |
| wildlife and plant                        | establishment of                        | standards and                      | resource objectives                   |
| populations in the                        | riparian pasture                        | guidelines                         | resource objectives                   |
| subbasin.                                 | systems, exclusion                      | Surdennes                          |                                       |
| Protect and improve                       | fences (passable to                     | Number of acres                    |                                       |
| riparian, wet meadow                      | wildlife), off-site                     | exhibiting a change in             |                                       |
| and native upland                         | watering areas,                         | the condition of the               |                                       |
| habitats                                  | riparian conservation                   | vegetation (e.g. from              |                                       |
|   | easements or consider                   | poor to fair, or fair to           |                                       |
|   | retirement of grazing                   | good range condition)              |                                       |
|   | permits in priority                     |                                    |                                       |
|   | areas. Adjust seasonal                  | Number of                          |                                       |
|   | timing of livestock                     | cooperators                        |                                       |
|   | grazing to minimize                     | participating in                   |                                       |
|   | soil compaction,                        | conservation practices             |                                       |
|   | erosion, noxious weed                   |                                    |                                       |
|   | propagation and                         |                                    |                                       |
|   | conflicts with wildlife                 | Number of                          | Improved water                        |
|   | Identify concentrated feeding areas     | concentrated feeding               | Improved water quality                |
|   | negatively impacting                    | operations in                      | quanty                                |
|   | water quality and                       | existence with                     |                                       |
|   | design management                       | adequate safeguards                |                                       |
|   | actions to minimize                     | to reduce water                    |                                       |
|   | sediment inputs to                      | quality impacts                    |                                       |
|   | streams                                 |                                    |                                       |
|   |   | Management actions                 |                                       |
|   |   | taken to reduce                    |                                       |
|   |   | impacts that result in             |                                       |
|   |   | measurable changes                 |                                       |
|   |   | on the ground that                 |                                       |
|   |   | improve water quality              |                                       |
| Deduce en C' (                            | Ducto et incur ( )                      | conditions                         | Maintanana                            |
| Reduce conflicts<br>between livestock and | Protect important                       | Updates to allotment               | Maintenance or restoration of rare or |
| native wildlife and                       | plant populations by developing grazing | management plans on public lands   | culturally important                  |
| plant populations                         | management plans to                     | puolie ialius                      | plant populations                     |
| prant populations                         | limit adverse impacts                   |                                    | piant populations                     |
|   | to rare or culturally                   |                                    |                                       |
|   | important plant                         |                                    |                                       |
|   |   |                                    |                                       |
|   | populations                             |                                    |                                       |
|   | populations<br>Prevent seed dispersal   | Special use permits on             | Fewer opportunities                   |

|   | potential for livestock   | incorporate weed-free   |  |
|---|---|---|--|
|   | to spread noxious<br>weeds through weed-<br>free hay programs,<br>quarantine<br>requirements and<br>other actions   | information   |  |
|   | Alter grazing<br>management to<br>minimize livestock<br>and native species<br>conflicts   | Updates to allotment<br>management plans  | Improved quality   |
| Protect mature<br>pine/fir trees and<br>stand habitats  | Maintain existing<br>stands and individual<br>trees and encourage<br>the planting of<br>ponderosa pine in<br>existing state, federal<br>and private<br>reforestation efforts  | Acres of existing<br>ponderosa pine<br>communities that are<br>protected                | Increase in number of<br>protected acres of<br>ponderosa pine<br>communities     |
|   | Continue existing, and<br>develop new,<br>programs that work to<br>improve low elevation<br>pine/fir forests  | Increase in acreage of<br>low elevation pine/fir<br>forests                             | Improved habitat<br>quality  |
| Protect existing<br>shrub-steppe habitats<br>from additional<br>fragmentation and<br>degradation.   | Protect existing<br>important habitats<br>(particularly big game<br>winter range and rare<br>plant habitat) from<br>conversion  | Increase number of<br>acres of winter range<br>Increase in number of<br>protected areas | Increased winter range<br>available to big game                                  |
| Prevent the additional<br>loss of shrub-steppe<br>habitats<br>Restore areas   | Restore fragmented<br>and degraded<br>sagebrush habitats  | Number of acres of<br>restored shrub-steppe<br>habitat                                  | Increase in number of<br>acres of functioning<br>quality shrub-steppe<br>habitat |
| important for focal<br>species  | On private lands,<br>when possible, assist<br>private landowners in<br>restoring native<br>vegetation   | Number of<br>landowners<br>participating in<br>agricultural land<br>programs            | Increase in the number<br>of protected acres of<br>shrub-steppe habitat          |
| Protect, enhance or<br>restore wetlands and<br>spring habitats or<br>create new wetlands<br>to mitigate for<br>permanently lost<br>wetlands | Protect wetland and<br>springs habitats<br>through public<br>education, promotion<br>of BMPs, promotion<br>of alternative grazing<br>strategies and the<br>installation of<br>alternative forms of<br>water for livestock | Decreasing trend in<br>number of acres of<br>wetland habitat lost                       | Increase in number of<br>protected acres of<br>wetland habitat                   |

|                     | Restore wetland          | Number of acres of    | Number of acres of       |
|---------------------|--------------------------|-----------------------|--------------------------|
|                     | habitats by improving    | restored wetland      | restored wetland         |
|                     | wetland function and     | habitat               | habitat                  |
|                     |                          | naonai                | naonai                   |
|                     | quality<br>Create and/or | Number of same of     | Number of comes of       |
|                     |                          | Number of acres of    | Number of acres of       |
|                     | establish wetlands       | restored wetland      | restored wetland         |
|                     | where it will help       | habitat               | habitat                  |
|                     | mitigate the impacts     |                       |                          |
|                     | of point sources of      |                       |                          |
|                     | pollution                |                       |                          |
|                     | Where priority           | Number of acres of    | Number of acres of       |
|                     | wetlands and springs     | restored wetland      | restored wetland         |
|                     | exist on private land,   | habitat               | habitat                  |
|                     | collaborate with         |                       |                          |
|                     | private landowners,      |                       |                          |
|                     | communicate and          |                       |                          |
|                     | cooperate with           |                       |                          |
|                     | landowners to protect    |                       |                          |
|                     | or improve wetland       |                       |                          |
|                     | and spring habitats      |                       |                          |
|                     | Continue effective       | Number of acres of    | Number of acres of       |
|                     | activities, and develop  | restored wetland      | restored wetland         |
|                     | new activities, that     | habitat               | habitat                  |
|                     | work to protect and      |                       |                          |
|                     | restore wet meadow,      |                       |                          |
|                     | wetland and spring       |                       |                          |
|                     | habitats                 |                       |                          |
| Protect, enhance or | Restore prioritized      | Number of acres of    | Increase in number of    |
| restore riparian    | degraded riparian        | restored habitat      | acres of functioning     |
| habitats            | areas in coordination    |                       | quality riparian habitat |
|                     | with existing plans      |                       |                          |
|                     | and programs             |                       |                          |
|                     | addressing riparian      |                       |                          |
|                     | habitats, when           |                       |                          |
|                     | possible                 |                       |                          |
|                     | Protect riparian         | Decreasing trend in   | Increase in the number   |
|                     | communities through      | number of acres of    | of protected acres of    |
|                     | conservation             | riparian habitat lost | riparian habitat         |
|                     | easements, land          | 1                     | 1                        |
|                     | exchanges, promotion     |                       |                          |
|                     | of BMPs, land            |                       |                          |
|                     | stewardship,             |                       |                          |
|                     | promotion of             |                       |                          |
|                     | alternative grazing      |                       |                          |
|                     | strategies and the       |                       |                          |
|                     | installation of          |                       |                          |
|                     | alternative forms of     |                       |                          |
|                     | water for livestock      |                       |                          |
|                     | Minimize road and        | Miles of roads in     | Improved water           |
|                     | other land use impacts   | riparian areas        | quality                  |
|                     | since rund use impacts   | inpuniun uncus        | quanty                   |

| in riparian areas           |                       |                          |
|-----------------------------|-----------------------|--------------------------|
| Protect and restore         | Number of             | Increase in the number   |
| riparian communities        | landowners            | of protected acres of    |
| in agricultural lands       | participating in      | riparian habitat         |
| through increased           | agricultural land     | I                        |
| enrollment by               | programs              |                          |
| landowners in the           | 1 0                   |                          |
| <b>Conservation Reserve</b> |                       |                          |
| Program (CRP),              |                       |                          |
| conservation                |                       |                          |
| easements and other         |                       |                          |
| agricultural land           |                       |                          |
| programs                    |                       |                          |
| Increase stewardship        | Decreasing trend in   | Increase in number of    |
| and public knowledge        | number of acres of    | acres of functioning     |
| by increasing               | riparian habitat lost | quality riparian habitat |
| understanding of the        |                       |                          |
| importance of riparian      |                       |                          |
| habitat through             |                       |                          |
| education programs          |                       |                          |
| for the general public,     |                       |                          |
| irrigation districts,       |                       |                          |
| water users, land           |                       |                          |
| owners and land             |                       |                          |
| managers                    |                       |                          |

# 6. Appendices

# 6.1 Appendix 1: References

- Aldrich, J. W. and A. J. Duvall. 1955. Distribution of American gallinaceous game birds. U.S. Department of the Interior, Fish and Wildlife Service Circular 34.
- Area and Bruneau Planning Area Resource Management Plan and Environmental Impact Statement.
- Arthur, S., W. Krohn, and J. Gilbert. 1989. Home range characteristics of adult fishers. Journal of Wildlife Management 53(3):674-679.
- Autenrieth, R. E. 1981. Sage grouse management in Idaho Wildlife Bulletin Number 9. Idaho Department of Fish and Game. Boise. 239 p.
- Bailey, V. 1936a. Black bear populations.
- Bailey, V. 1936b. The mammals and life zones of Oregon. USDA Biological Survey, North American Fauna No. 55, Washington, D.C.
- Baker County Association of Conservation Districts. 1996. Powder Basin 1995/1996 water quality monitoring baseline data preliminary results. Baker City, Oregon.
- Barber, H. A. 1991. Strutting behavior, distribution and habitat selection of Sage Grouse in Utah. M.S. thesis, Brigham Young University, Provo, UT.

- Barber, T. A. 1968. Function of the cecal microflora in Sage Grouse nutrition. M.S. thesis, Colorado State University, Fort Collins.
- Barnett, J. F., and J. A. Crawford. 1994. Pre-laying nutrition of sage grouse hens in Oregon. Journal of Range Management 47:114-118.
- Batterson, W. M. and W. B. Morse. 1948. Oregon Sage Grouse. Oregon Game Commission, Portland, Oregon Fauna Service 1.
- Bean, R. W. 1941. Life history studies of the Sage Grouse (Centrocercus urophasianus) in Clark County, Idaho. B.S. thesis, Utah State Agricultural College, Logan.
- Beck, T. D. I. 1975. Attributes of a wintering population of sage grouse, North Park, Colorado. M.S. thesis. Colorado State University, Fort Collins. 49 p.
- Beck, T. D. I. 1977. Sage grouse flock characteristics and habitat selection during winter. Journal of Wildlife Management 41:18-26.
- Bergerud, A. T. 1988. "Population ecology of North American grouse." Pages 578-648 in A.T. Bergerud and M. W. Gratson, eds. Adaptive strategies and population ecology of northern grouse. University of Minnesota Press, Minneapolis. 809 p.
- Berry, J. D., and R. L. Eng. 1985. Interseasonal movements and fidelity to seasonal use areas by female sage grouse. Journal of Wildlife Management 49:237-240.
- Borell, A. E. 1939. Telephone wires fatal to Sage Grouse. Condor 41: 85-86.
- Bottom, D., P. Howell and J. Rodgers. 1985. The Effects of Stream Alterations on Salmon and Trout Habitat in Oregon. Oregon Department of Fish and Wildlife. Portland, Oregon.
- Braun, C. E. 1987. Current issues in sage grouse management. Proceedings of the Western Association of Fish and Wildlife Agencies 67:134-144.
- Braun, C. E. 1998. Sage grouse declines in western North America: what are the problems? Proceedings of the Western Association of State Fish and Wildlife Agencies 78:139-156.
- Browning, M. R. 2002. Taxonomic comments on selected species of birds from the Pacific Northwest. Oregon Birds 28: 69-82.
- Buehler, D. A. 2000. Bald eagle (*Haliaeetus leucocephalus*). in The birds of North America, No. 506 (A. Poole and F. Gill, Eds.). Philadelphia: The Academy of Natural Sciences; Washington, D.C.: The American Ornithologists' Union.
- Bull, E. and B. Wales. In Press. Effects of disturbance on furbearers of conservation concern in eastern Oregon and Washington. U.S. Forest Service, Pacific Northwest Research Station, La Grande Oregon.

Bureau of Land Management, 2002. Snake River Birds of Prey National Conservation

- Buskirk, S. and L. Ruggiero. 1994. American marten *In* L. Ruggiero, K. Aubry, S. Buskirk, L. Lyon and W. Zielinski, eds. American marten, fisher, lynx, and wolverine in the western United States. USDA Forest Service, General Technical Report RM-254. Rocky Mountain Forest and Range Experiment Station, Fort Collins, Colorado.
- Cederholm, J., D. Johnson, R. Bilby, L. Dominguez, A. Garrett, W. Graeber, E. Greda, M. Kunze, B. Marcot, J. Palmisano, R. Plotnikoff, W. Pearcy, C. Simenstad, and P. Trotter. 2001.
  Pacific Salmon and Wildlife-Ecological Contexts, Relationships, and Implications for Management. *In* Johnson, D., and T. O'Neil, Managing Directors. Wildlife-Habitat Relationships in Oregon and Washington. Oregon State University Press, Corvallis, Oregon.
- Chapman, W. 1940. Report of a field trip to the Snake River drainage in Idaho and eastern Oregon, 1940. Unpublished report, Washington Department of Fisheries.
- Coggins, K. A. 1998. Sage grouse habitat use during the breeding season on Hart Mountain National Antelope Refuge. M.S. thesis, Oregon State University, Corvallis 61 p.
- Connelly, J. W., and C. E. Braun. 1997. Long-term changes in sage grouse Centrocercus urophasianus populations in western North America. Wildlife Biology 3:123-128.

- Connelly, J. W., K. P. Reese, W. L. Wakkinen, M. D. Robertson, and R. A. Fischer. 1994. Sage grouse ecology report. Idaho Department of Fish and Game Job Completion Report. W-160-R-19. Subproject 9. 91 p.
- Connelly, J. W., R. A. Fischer, A. D. Apa, K. P. Reese, and W. L. Wakkinen. 1993. Renesting of sage grouse in southeastern Idaho. Condor 95:1041-1043.
- Connelly, J. W., Reese, K. P., Wakkinen, W. L., Robertson, M. D., and R. A. Fischer. 1994. Sage grouse ecology. Idaho Department of Fish and Game, Job Completion Report W-160-R-19, Subproject 9, Boise, Idaho, USA.
- Connelly, J. W., Schroeder, M. A., Sands, A. R., and Braun, C. E. 2000. Guidelines to manage sage grouse populations and their habitats. Wildlife Society Bulletin 28(4):967-985.
- Connelly, J. W., W. J. Arthur, and O. D. Markham. 1981. Sage grouse leks on recently disturbed sites. Journal of Range Management 52:153-154.
- Csuti, B. J. Kimerling, T. O'Neil, M. Shaughnessy, E. Gaines, and M. Huso. 1997. Atlas of Oregon wildlife. Oregon State University Press, Corvallis, Oregon.
- Csuti, B., A. J. Kimerling, T. A. O'Neil, M. M. Shaughnessy, E. p. Gaines, and M. M. P. Huso. 1997. Atlas of Oregon Wildlife: Distribution, Habitat, and Natural History. Oregon State University Press. Corvallis, OR.
- Currens, K. P. 1991. Allozyme and morphological characteristics of rainbow trout in the Burnt and Powder Rivers and McGraw Creek, Oregon. Oregon Department of Fish and Wildlife, Portland, Oregon, USA.
- Dalke, P. D., D. B. Pyrah, D. C. Stanton, J. E. Crawford, and E. F. Schlatterer. 1960. Seasonal movements and breeding behavior of Sage Grouse in Idaho. Trans. North American Wildlife Conference 25: 396-407.
- Dalke, P. D., D. B. Pyrah, D. C. Stanton, J. E. Crawford, and E.F. Schlatterer. 1963. Ecology, productivity, and management of sage grouse in Idaho. Journal of Wildlife Management 27:810-841.
- Drut, M. S., W. H. Pyle, and J. A. Crawford. 1994. Diets and food selection of sage grouse chicks in Oregon. Journal of Range Management 47:90-93.
- Duncan, D. and Associates. 2001. Burnt River water quality draft final report. David Duncan and Associates. Boise, Idaho, April 2001.
- Durbin, K. 1979. The forest drummer: a look at the Ruffed Grouse in Oregon. Oregon Wildlife 3-7.
- Eng, R. L. 1963. Observations on the breeding biology of male sage grouse. Journal of Wildlife Management 27:841-846.
- Eng, R. L., and P. Schladweiler. 1972. Sage grouse winter movements and habitat use in central Montana. Journal of Wildlife Management 36:141-146.
- Enyeart, G. 1956. Responses of sage grouse to grass reseeding in the Pines area, Garfield County, Utah. M.S. thesis, Utah State Agricultural College, Logan. 55 p.
- Federal Caucus. 2000. Conservation of Columbia Basin Salmon-A Coordinated Federal Strategy for the Recovery of the Columbia-Snake River Basin Salmon. final Basinwide Salmon Recovery Strategy. December 21, 2000.
- Fischer, R. A. 1994. The effects of prescribed fire on the ecology of migratory sage grouse in southeastern Idaho.
- Fischer, R. A., K. P. Reese, and J. W. Connelly. 1996. An investigation on fire effects within xeric sage grouse brood habitat. Journal of Range Management 49:194-198.
- FWS (US Fish and Wildlife Service). 1998. Proceedings of the Lower Snake River Compensation Plan Status Review Symposium. USFWS, Boise, ID.
- Gabrielson, I. N., and S. G. Jewett. 1940. Birds of Oregon. Oregon State College, Corvallis. (Reprinted in 1970 as Birds of the Pacific Northwest by Dover Publishing, New York).

- Gates, R. J. 1985. Observations of the formation of a sage grouse lek. Wilson Bulletin 97:219-221.
- Gibson, R. M., and J. W. Bradbury. 1987. Lek organization in Sage Grouse: variations on a territorial theme. Auk 104: 77-84.
- Gill, R. B. 1965. Distribution and abundance of a population of sage grouse in North Park, Colorado. M. S. thesis, Colorado State University, Fort Collins. 187 p.
- Girard, G. L. 1937. Life history, habits and food of the Sage Grouse, Centrocercus urophasianus Bonaparte. University of Wyoming, Laramie. Publication 3.
- Gray, G. M. 1967. An ecological study of sage grouse broods with reference to nesting movements, food habits and sage brush strip spraying in the Medicine Lodge drainage, Clark County, Idaho. M.S. thesis, University of Idaho, Moscow. 200 p.
- Gregg, M. A. 1991. Use and selection of nesting habitat by sage grouse in Oregon. M.S. thesis, Oregon State University Corvallis. 46 p.
- Grouse Conservation Plan.
- Hanf, J. M., P. A. Schmidt, and E. B. Groshens. 1994. Sage grouse in the high desert of central Oregon: results of a study, 1988-1993. U. S. Department of Interior, Bureau of Land Management Series P-SG-01, Prineville, OR. 56 p.
- Hann, W. J., J. L. Jones, M. G. Karl, P. F. Hessburg, R. E. Kean, D. G. Long, J. P. Menakis, C. H. McNicoll, S. G. Leonard, R. A. Gravenmier, and B. G. Smith. 1997. An assessment of ecosystem components in the Interior Columbia Basin and portions of the Klamath and Great Basins, Vol. II. Landscape dynamics of the basin. U.S. Dept. Agric., Pacific Northwest Res. Stat., For. Serv. Gen. Tech. Rep. PNW-GTR-405, Portland, OR.
- Hann, W., J. Jones, M. Karl (et al.). 1997 Landscape Dynamics of the Basin. In T.M. Quigley and S.J. Arbelbide, tech. eds. An Assessment of Ecosystem Components in the Interior Columbia Basin and Portions of the Klamath and Great Basins. Gen. Tech. Rep. PNW-GTR-405. Portland, Oregon: USDA Forest Service, pacific Northwest Research Station: 337-1055. Vol. 2. Chapter 3.
- Hartzler, J. E. 1972. An analysis of Sage Grouse lek behavior. Ph.D. dissertation, University of Montana, Missoula.
- Haulton, G. S. 1999. Ruffed Grouse natality, chick survival, and brood micro-habitat selection in the southern Appalachians. M. S. thesis, Virginia Tech., Blacksburg.
- Henjum, M., J, Karr, D. Bottom, D. Perry, J. Bednarz, S. Wright, S. Beckwitt, and E. Beckwitt. 1994. Interim Protection for Late Successional Forests, Fisheries and Watersheds: National Forest East of the Cascade Crest, Oregon and Washington. The Wildlife Society, Bethesda, Maryland.
- Higby, L. W. 1969. A summary of the Longs Creek sagebrush control project. Proceedings Biennial Western States Sage Grouse Workshop 6:164-168.
- Hjorth, I. 1970. Reproductive behavior in the Tetraonidae with special reference to males. Viltrevy 7: 183-596.
- Hornaday, W. T. 1916. Save the Sage Grouse from extinction, a demand from civilization to the western states. N.Y. Zool. Park Bulletin 5: 179-219.
- Humphreys, D. and D. West. 1980. Fish and wildlife habitat protection plan for Baker County: a report of the Oregon Department of Fish and Wildlife to the Baker County Division of Planning and Development. Oregon Department of Fish and Wildlife, Portland, Oregon.
- Hupp, J. W. and C. E. Braun. 1989. Topographic distribution of sage grouse foraging in winter. Journal of Wildlife Management 53:823-829.
- Hutchison, J. and J. Fortune. 1967. The fish and wildlife resources of the Powder Basin and their water requirements. Basin Investigations Powder Basin. Oregon State Game Commission, Portland, Oregon.

- Idaho Power. 2001. Hells Canyon Complex operations and relicensing. Unpublished report. Idaho Power, Boise, Idaho.
- Isaacs, F. B., and R. G. Anthony. 2003a. Bald Eagle. Pp. 140-144 in Birds of Oregon: A General Reference. D.B. Marshall, M.G. Hunter, and A.L. Contreras, Eds. Oregon State University Press, Corvallis, OR.
- Isaacs, F. B., and R. G. Anthony. 2003b. Bald Eagle nest locations and history of use in Oregon and the Washington portion of the Columbia River Recovery Zone, 1971 through 2003, Oregon Cooperative Fish and Wildlife Resources Unit, Oregon State University, Corvallis.
- Jarbidge Sage Grouse Local Working Group (JSGWG). 2002. Jarbidge Area Sage
- Johnsgard, P. A. 1983. The grouse of the world. University of Nebraska Press, Lincoln.
- Johnsgard, P. A., and S. J. Maxson. 1989. Nesting. Pp. 130-137 in Ruffed Grouse (S. Atwater and J. Schnell, eds.). Stackpole Books, Harrisburg, PA.
- Johnson, G. D., and M. S. Boyce. 1991. Survival, growth, and reproduction of captive-reared Sage Grouse. Wildlife Society Bulletin 19: 88-93.
- Klebenow, D. A., and G. M. Gray. 1968. Food habits of juvenile Sage Grouse. Journal of Range Management 21: 80-83.
- Klott, J. 1997. Sensitive animals of the Jarbidge Resource Area, Idaho Additions. Idaho Bureau of Land Management Technical Bulletin No. 97-5.
- Knowlton, G. F., and H. F. Thornley. 1942. Insect food of the Sage Grouse. Journal of Econ. Entomol. 35: 107-108.
- Kostow, K., Editor. 1995. Biennial Report on the Status of Wild Fish in Oregon. Oregon Department of Fish and Wildlife, Portland, Oregon, USA.
- Leach, H. R., and A. L. Hensley. 1954. The Sage Grouse in California, with special reference to food habits. California Dept. of Fish and Game 40: 385-394.
- Li, H., R. Beschta, J. Kauffman, J. Li, B. McIntosh, P. McDowell. 2000. Hydrologic, Geomorphic, and Ecological Connectivity in Columbia River Watersheds. Implications for Endangered Salmonid. Completion Report to the EPA Star Program, R82-4774-010.
- Locke, S. B. 1932. The sage hen situation and its needs. Trans. American Game Conference 19: 408-410.
- Lowther, P. E., C. Celada, N. K. Klein, C. C. Rimmer and D. A. Spector. 1999. Yellow warbler (*Dendroica petechia*) in The birds of North America, No. 454 (A. Poole and F. Gill, Eds.). Philadelphia: The Academy of Natural Sciences; Washington, D.C.: The American Ornithologists' Union.
- Mack, R. N. and J. N. Thompson. 1982. Evolution in steppe with few large, hoofed mammals. American Naturalist 119:757-773.
- Mader, H. 1984. Animal Habitat Isolation by Roads and Agricultural Fields. Biological Conservation. 19:81-96.
- Maxson, S. J. 1977. Activity patterns of female Ruffed Grouse during the breeding season. Wilson Bulletin 89: 439-455.
- McArthur, E. D. and J. E. Ott. 1996. Potential natural vegetation in the 17 conterminous western United States. pp. 16-28 in Proceedings: Shrub land ecosystem dynamics in a changing environment, J. R. Barrow, E. D. McArthur, R. E. Sosebee and R. J. Tausch, compilers. USDA Forest Service Gen. Tech. Rep. INT-GTR-338. Ogden, UT.
- McClanahan, R. C. 1940. Original and present breeding ranges of certain game birds in the United States. U. S. Department of the Interior, Bur. Biology Survey Wildlife Leaflet BS-158.
- Miller, J., L. Joyce, R. Knight, and R. King. 1996. Forest Roads and Landscape Structure in the Southern Rocky Mountains. Landscape Ecology. 11:115-127.

Moos, L. M. 1941. Sage hen eats grasshoppers. Auk 58: 255.

Myers, O. B. 1992. Sage Grouse habitat enhancement: effects of sagebrush fertilization. Ph.D. dissertation, Colorado State University, Fort Collins.

Nevada Department of Wildlife web site (NDOW). 2003. (http://ndow.org/).

- NMFS (National Marine Fisheries Service). 2000. Endangered Species Act Section 7 Consultation. Biological Opinion. Reinitiation of consultation on operation of the federal Columbia River power system, including the juvenile fish transportation program, and 19 Bureau of Reclamation projects in the Columbia Basin. National Marine Fisheries Service. Northwest Region.
- NWPPC (Northwest Power Planning Council). 1995. Columbia River Basin Fish and Wildlife Program. Portland, Oregon.
- NWPPC (Northwest Power Planning Council). 2000. Columbia River Basin Fish and Wildlife Program. <u>http://www.nwcouncil.org/</u>.
- ODA (Oregon Department of Agriculture). 2001. Oregon noxious weed strategic plan. Oregon Department of Agriculture, Salem, Oregon.
- ODEQ (Oregon Department of Environmental Quality). 2000. Upper Grande Ronde River Sub-Basin Total Maximum Daily Load (TMDL). April, 2000.
- ODFW (Oregon Department of Fish and Wildlife). 1990. Oregon's mule deer plan, Portland, Oregon.
- ODFW (Oregon Department of Fish and Wildlife). 1992a. Oregon's bighorn sheep management plan, Portland, Oregon.
- ODFW (Oregon Department of Fish and Wildlife). 1992b. Oregon's elk management plan, Portland, Oregon.
- ODFW (Oregon Department of Fish and Wildlife). 1993a. Grande Ronde River Basin Plan, unpublished DRAFT report. Oregon Department of Fish and Wildlife, Portland, Oregon.
- ODFW (Oregon Department of Fish and Wildlife). 1993b. Oregon's cougar management plan 1993-1998. Portland, Oregon.
- ODFW (Oregon Department of Fish and Wildlife). 1993c. Oregon's black bear management plan 1993-1998. Portland, Oregon.
- ODFW (Oregon Department of Fish and Wildlife). 1993d. Oregon wildlife diversity plan. Portland, Oregon.
- ODFW (Oregon Department of Fish and Wildlife). 1998. Game bird statistics, 1998. Portland, Oregon.
- ODFW (Oregon Department of Fish and Wildlife). 2000a. Big game statistics, Portland, Oregon.
- ODFW (Oregon Department of Fish and Wildlife). 2000b. Oregon's interim mountain goat management plan, Portland, Oregon.

Ofelt, C. H. 1975. Food habits of nesting bald eagles in southeast Alaska. Condor 77:337-338.

ONHP (Oregon Natural Heritage Program). 2001. Rare, threatened and endangered plants and animals of Oregon. Oregon Natural Heritage Program, Portland, Oregon.

Oregon Department of Fish and Wildlife. 1993. Sage Grouse in Oregon. Wildlife Research Report Number 15. Wildlife Research Section, Portland, Oregon. Oregon Department of Fish and Wildlife. 2002. Oregon Upland Game Bird Harvest 1993-2002. Website: http://www.dfw.state.or.us/ODFWhtml/InfoCntrWild/upland\_ harvest\_summary\_1993\_2002.pdf. Accessed 4/23/04.

Oregon Progress Board. 2000. Oregon state of the environment report 2000. Portland Oregon.

Ortega, J. C. and C. P. Ortega. 2000. Effects of brown-headed cowbirds on the nestinf success or yellow warblers in southwestern Colorado. Journal of Field Ornithology 71:516-524.

Parkhurst, Z. E. 1950. Survey of the Columbia River and its Tributaries, Part VI. U.S. Fish and Wildlife Service, Special Scientific Report, Fisheries No. 39, Washington D. C.

Patterson, R. L. 1952. The sage grouse in Wyoming. Sage Books, Inc. Denver, CO. 341 p.

- Peck, G. and R. James. 1987. Breeding birds of Ontario: nidiology and distribution. Volume 2. Passerines. R. Ontario Mus. Life Sci. Misc. Publ. Toronto, Ontario, Canada.
- Pellant, Mike. 1990. The cheatgrass-wildfire cycle—are there any solutions? In: McArthur, E. Durant; Romney, Evan M.; Smith, Stanley D; Tueller, Paul T., comps. Proceedings symposium on cheatgrass invasion, shrub die-off, and other aspects of shrub biology and management: 1989 April 5-7; Las Vegas, NV. Gen. Tech. Rep. INT-276. Ogden, UT: U.S. Department of Agriculture, Forest Service, Intermountain Research Station: 11-17.
- Pelren, E. C. 2003. Ruffed Grouse. Pp. 176-177 in Birds of Oregon: A General Reference. D.B. Marshall, M.G. Hunter, and A.L. Contreras, Eds. Oregon State University Press, Corvallis, OR.
- Petersen, B. E. 1980. Breeding and nesting ecology of female sage grouse in North Park, Colorado. M.S. thesis, Colorado State University, Fort Collins, CO. 86 p.
- Peterson, J. G. 1970. The food habits and summer distribution of juvenile sage grouse in central Montana. Journal of Wildlife Management 34:147-155.
- Powder Basin Watershed Council. 1996. Preliminary watershed assessment for the Powder Basin drainage. Powder Basin Watershed Council, Baker City, Oregon.
- Powder Basin Watershed Council. 2001. Upper Powder River watershed assessment, **Draft.** May 2001, Baker City, Oregon.
- Pyle, W. H., and J. A. Crawford. 1996. Availability of foods of Sage Grouse chicks following prescribed burning in sagebrush-bitterbrush. Journal of Range Management 49: 320-324.
- Quigley, T.M., and S.J. Arbelbide, technical editors. 1997. Volume II of: An assessment of ecosystem components in the interior Columbia Basin and portions of the Klamath and Great Basins. General Technical Report PNW-GTR-405. U.S. Department of Agriculture, Forest Service, Pacific Northwest Research Station, Portland, OR.
- Quigley, T.M., R.W. Haynes, R.T. Graham, tech. eds. 1996. Integrated Scientific Assessment for Ecosystem Management in the Interior Columbia Basin and Portions of the Klamath and Great Basins. Gen. Tech. Rep. PNW-GTR-382. Portland, Oregon: USDA Forest Service, Pacific Northwest Research Station.
- Rasmussen, D. I., and L. A. Griner. 1938. Life history and management studies of the Sage Grouse in Utah, with special reference to nesting and feeding habits. Trans. North American Wildlife Conference 3: 852-864.
- Rassmussen, L. and P. Wright. 1990a. Wildlife impact assessment, Bonneville Project, Oregon and Washington. Prepared by U.S. Fish and Wildlife Service for U.S. Department of Energy, Bonneville Power Administration, Portland, Oregon. 37pp.
- Rassmussen, L. and P. Wright. 1990b. Draft wildlife impact assessment, John Day Project, Oregon and Washington. U.S. Fish and Wildl. Serv., Portland, Oregon. 27 pp.
- Rassmussen, L. and P. Wright. 1990c. Draft wildlife impact assessment, The Dalles Project, Oregon and Washington. U.S. Fish and Wildl. Serv., Portland, Oregon. 24 pp.

- Rassmussen, L. and P. Wright. 1990d. Draft wildlife impact assessment, McNary Project, Oregon and Washington. U.S. Fish and Wildl. Serv., Portland, Oregon. 28 pp.
- Remington, T. E., and C. E. Braun. 1985. Sage grouse food selection in winter, North Park, Colorado. Journal of Wildlife Management 49:1055-1061.
- Robertson, M. D. 1991. Winter ecology of migratory sage grouse and associated effects of prescribed fire in southeastern Idaho. M.S. thesis, University of Idaho, Moscow, ID.
- Rogers, G. E. 1964. Sage Grouse investigations in Colorado. Colorado Game, Fish and Parks Department, Denver Technical Publication no. 16.
- Ross, I.P., M.G. Jalkotzy, and M. Festa-Bianchet. 1997. Cougar predation on bighorn sheep in southwestern Alberta during winter. Canadian Journal of Zoology 75:771-775.

Rusch, D. H., S. Destefano, M. C. Reynolds, and D. Lauten. 2000. Ruffed Grouse (*Bonasa umbellus*). In The Birds of North America, No. 515 (A. Poole and F. Gill, eds.). The Birds of North America, Inc., Philadelphia, PA.

- Sallabanks, R., B. Marcot, R. Riggs, C. Mehl, and E. Arnett. 2001. Wildlife of eastside (interior) forests and woodlands *In* David H. Johnson and Thomas A. O'Neil, managing Directors. Wildlife-Habitat Relationships in Oregon and Washington. Oregon State University Press, Corvallis, Oregon.
- Sanders, T. A. and W. D. Edge. 1998. Breeding bird community composition in relation to riparian vegetation structure in the western United States. Journal of Wildlife Management 62:461-473.
- Sather-Blair, S., D. Vinson, V. Saab, C. Christianson and R. Ross. 1991. Lower Snake River fish and wildlife compensation plan wildlife habitat compensation evaluation for the Lower Snake River Project. U.S. Army Corps of Engineeers, Walla Walla District.
- Sauer, J. R., J. E. Hines, and J. Fallon. 2003. The North American Breeding Bird Survey, Results and Analysis 1966 - 2002. Version 2003.1, USGS Patuxent Wildlife Research Center, Laurel, MD
- Savage, D. E. 1968. The relationship of Sage Grouse to upland meadows in Nevada. M.S. thesis, University of Nevada, Reno.
- Scheuring, R. W. 2003. Yellow warbler *Dendroica petechia* pages 507-509 in Marshall, D. B., M. G. Hunter and A. L. Contreras, eds. Birds of Oregon: a General Reference. Oregon State University Press, Corvallis, Oregon, USA.
- Schroeder, M. A. 1997. Unusually high reproductive effort by sage grouse in a fragmented habitat in north-central Washington. Condor 99:933-941.
- Schroeder, M. A., J. R. Young and C. E. Braun. 1999. Sage Grouse (Centrocercus urophasianus). In The Birds of North America, No. 425 (A. Poole and F. Gill, eds.). The Birds of North America, Inc., Philadelphia, PA.
- Schroeder, M. A., Young, J. R., and C. E. Braun. 1999. Sage grouse (*Centrocercus urophasianus*). *In* The Birds of North America, No. 425 (A. Poole and F. Gill, eds.). The Birds of North America, Inc., Philadelphia, Pennsylvania, USA.
- Scott, J. W. 1942. Mating behavior of the Sage Grouse. Auk 59: 477-498.
- Sibley, D. A. 2000. National Audubon Society: The Sibley Guide to Birds. Chanticleer Press, Inc., New York.
- Simon, J. R. 1940. Mating performance of the Sage Grouse. Auk 57: 467-471.
- Stevenson, H. M. and B. H. Anderson. 1994. The birdlife of Florida. University Press of Florida, Gainesville, Florida, USA.
- Storch, I. (compiler). 2000. Grouse Status Survey and Conservation Action Plan 2000-2004. WPA/BirdLife/SSC Grouse Specialist Group. IUCN, Gland, Switzerland and Cambridge, UK and the World Pheasant Association, Reading, UK. X + 112pp.

Storch, I. (compiler). 2000. Grouse Status Survey and Conservation Action Plan 2000-2004. WPA/BirdLife/SSC Grouse Specialist Group. IUCN, Gland, Switzerland and Cambridge, UK and the World Pheasant Association, Reading, UK. X + 112pp.

Sullivan, P. T. 1992. "Rattlesnake" behavior. Oregon Birds 18: 56.

- Swenson, J. E. 1986. Differential survival by sex in juvenile sage grouse and gray partridge. Ornis Scandinavica 17:14-17.
- Taylor, D. M. and C. D. Littlefield. 1986. Willow flycatcher and yellow warbler response to cattle grazing. American Birds 40:1169-1173.
- Thompson, R. and J. Haas. 1960. Environmental survey report pertaining to salmon and steelhead in certain rivers of eastern Oregon and the Willamette River and its tributaries. Part I. Survey reports of eastern Oregon rivers. Fish Commission of Oregon, Research Division, Clackamas, Oregon.
- Trueblood, R. W. 1954. The effect of grass reseeding in sagebrush lands on sage grouse populations. M.S. thesis, Utah State Agricultural College, Logan, UT.
- U. S. Fish and Wildlife Service (USFWS). 2002. Birds of conservation concern 2002. Division of Migratory Bird Management, Arlington, Virginia. 99pp. [Online version available at <u>http://migratorybirds.fws.gov/reports/bcc2002.pdf</u>]
- U.S. Department of the Interior, Bureau of Land Management, Fish and Wildlife Service, U.S. Department of Agriculture, Forest Service, Oregon Department of Fish and Wildlife and Department of State Lands. 2000. Greater Sage-Grouse and Sagebrush-Steppe Ecosystems, Management Guidelines. 27 p.
- USBR (US Bureau of Reclamation). 1999. Burnt River temperature study, baseline field data for 1998. US Bureau of Reclamation, Denver, Colorado.
- USBR (US Bureau of Reclamation). 2001. Dataweb. http://dataweb.usbr.gov/
- USDA Forest Service. 1996. Status of the Interior Columbia Basin: Summary of Scientific Findings. Gen. Tech. Rep. PNW-GTR-385. Portland, Oregon. USDA Forest Service, Pacific Northwest Research Station; U.S. Department of Interior, Bureau of Land Management.
- USDI (US Department of Interior). 1989. Baker resource management plan record of decision, rangeland program summary. Vale District, Baker Resource Area. Vale, Oregon
- Valentine, J. F. 1990. Grazing management. Academic Press, Incorporated. San Diego, CA. 553pp.
- Wakkinen, W. L. 1990. Nest site characteristics and spring-summer movements of migratory sage grouse in southeastern Idaho. M. S. thesis, University of Idaho, Moscow. 57 p.
- Wakkinen, W. L., K. P. Reese, and J. W. Connelly. 1992. Sage grouse nest locations in relation to leks. Journal of Wildlife Management 56:381-383.
- Wallestad, R. O. 1975. Life history and habitat requirements of sage grouse in central Montana. Montana Fish and Game Department Technical Bulletin. 66 p.
- Wallestad, R. O., and D. B. Pyrah. 1974. Movement and nesting of sage grouse hens in central Montana. Journal of Wildlife Management 38:630-633.
- Wallestad, R. O., and P. Schladweiller. 1974. Breeding season movements and habitat selection of male sage grouse. Journal of Wildlife Management 38:634-637.
- Wallestad, R. O., J. G. Peterson, and R. L. Eng. 1975. Foods of adult sage grouse in central Montana. Journal of Wildlife Management 39:628-630.
- Wallowa Whitman National Forest. 1990. North Fork Burnt River Basin stream survey report. Wallowa Whitman National Forest, Unity Ranger District, Unity, Oregon.
- Wallowa Whitman National Forest. 1995. North Fork Burnt River watershed analysis report. Wallowa Whitman National Forest.

- Wallowa Whitman National Forest. 1999b. Powder River Haines, North Powder River Wolf Creek watershed analysis. Wallowa Whitman National Forest, Baker Ranger District.
- Wallowa Whitman National Forest. 1999a. South Fork Burnt River watershed analysis. Wallowa Whitman National Forest, Unity Ranger District, Unity, Oregon.
- Welch, B. L., F. J. Wagstaff, and J. A. Roberson. 1991. Preference of wintering Sage Grouse for big sagebrush. Journal of Range Management 44: 462-465.
- Welch, B. L., J. C. Pederson, and R. L. Rodriguez. 1988. Selection of big sagebrush by Sage Grouse. Great Basin Nat. 48: 274-279.
- Wik, P. 2002. Ecology of greater sage-grouse in south-central Owyhee County, Idaho. M. S. Thesis, University of Idaho, Moscow, ID. 141pp.
- Wilcove, D., D. Rothstein, J. Dubow, A. Phillips, and E. Losos. 2000. Leading threats to biodiversity, what's imperiling U.S. species. *In* Bruce A. Stein, Lynn S. Kutner and Jonathan S. Adams, eds. Precious heritage, the status of biodiversity in the United States. Oxford University Press, New York, New York.
- Wiley, R. H., Jr. 1973. Territoriality and nonrandom mating in Sage Grouse, Centrocercus urophasianus. Animal Behavior Monographs 6: 85-169.
- Willis, M., G. Keister Jr., D. Immel, D. Jones, R. Powell and K. Durbin. 1993. Sage grouse in Oregon. Oregon Department of Fish and Wildlife, Wildlife Research Report No. 15, Portland, Oregon.
- Wisdom, M.J., R.S. Holthausen, B.C. Wales, D.C. Lee, C.D. Hargis, V.A. Saab, W.J. Hann, T.D. Rich, M.M. Rowland, W.J. Murphy, and M.R. Eames. 2000. Source habitats for terrestrial vertebrates of focus in the interior Columbia Basin: Broad-scale trends and management implications. General Technical Report PNW-GTR-XXX. U.S. Department of Agriculture, Forest Service, Pacific Northwest Research Station, Portland, OR.
- Wisdom, Michael, J., Richard S. Holthausen, Barbara C. Wales, Christina D. Hargis, Victoria A. Saab, Danny C. Lee, Wendel J. Hann, Terrell D. Rich, Mary M. Rowland, Wally J. Murphy, and Michelle R. Eames. 2000. Source habitats for terrestrial vertebrates of focus in the Interior Columbia Basin: Broad-scale trends and management implications. Volumes 1 and 2. USDA Forest Service General Technical Report PNW-GTR-485, Pacific Northwest Research Station, Portland, Oregon.
- Wissmar, R.C., J.E. Smith, B.A. McIntosh, H.W. Li, G.H. Reevesand J.R.Sedell. 1994. A history of resource use and disturbance in riverine basins of eastern Oregon and Washington (early 1800s-1900s). Northwest Science 68:1-35.
- Wright, H.A., L.F. Neuenschwander, and C.M. Britton. 1979. The role and use of fire in sagebrush-grass and pinyon-juniper plant communities: A state-of-the-art review. General Technical Report INT-GTR-58. U.S. Department of Agriculture, Forest Service, Intermountain Research Station, Ogden, UT.
- Zablan, M. A. 1993. Evaluation of sage grouse banding program in North Park, Colorado. M.S. thesis, Colorado State University, Fort Collins, CO. 59 p.

# 6.2 Appendix 2: Species Tables

Appendix Table 1. Fish Species Known to Occur in the Burnt Rive Subbasin

| Species   | Origin | Distribution               |
|---|--------|----------------------------|
| Redband trout (Oncorhynchus mykiss gibbsi)                  | N      | Widespread                 |
| Rainbow trout (Oncorhychus mykiss)                          | Ι      | Widespread                 |
| White sturgeon (Acipenser transmontanus)                    | Ν      | Rare at mouth of Burnt R.  |
| Mountain whitefish (Prosopium williamsoni)                  | Ν      | Mainstem                   |
| Brook trout (Salvelinus fontinalis)                         | Ι      | Widespread                 |
| Mottled sculpin (Cottus bairdi)                             | Ν      | mainstem and tributaries   |
| Slimy sculpin (Cottus cognatus)                             | Ν      | mainstem and tributaries   |
| Torrent sculpin (Cottus rhotheus)                           | Ν      | mainstem and tributaries   |
| Shorthead sculpin (Cottus confuses)                         | Ν      | mainstem and tributaries   |
| Piaiute sculpin (Cottus beldingi)                           | Ν      | mainstem and tributaries   |
| Carp ( <i>Cyprinus carpio</i> )                             | Ι      | Low Gradient Streams       |
| Northern pikeminnow ( <i>Ptychocheilus oregonensis</i> )    | Ν      | Mainstem                   |
| Chiselmouth (Acrocheilus alutaceus)                         | Ν      | Widespread                 |
| Peamouth (Mylocheilus caurinus)                             | Ν      | Widespread                 |
| Longnose dace ( <i>Rhinichthys cataractae dulcis</i> )      | Ν      | Widespread                 |
| Speckled dace (Rhinichthys osculus)                         | N      | Widespread                 |
| Redside shiner ( <i>Richardsonius balteatus balteatus</i> ) | Ν      | Widespread                 |
| Largescale sucker (Catostomus macrocheilus)                 | Ν      | Widespread                 |
| Mountain sucker (Catostomus platyrhynchus)                  | Ν      | Widespread                 |
| Bridgelip sucker (Catostomus columbianus)                   | Ν      | Widespread                 |
| Black crappie (Poxomis nigromaculatus)                      | Ι      | Lakes, Ponds, Low Gradient |
| White crappie ( <i>Poxomis annularis</i> )                  | Ι      | Lakes, Ponds, Low Gradient |
| Largemouth bass (Micropterus salmoides)                     | Ι      | Lakes, Ponds, Low Gradient |
| Smallmouth bass (Micropterus dolomieui)                     | Ι      | Lakes, Ponds, Low Gradient |
| Bluegill (Lepomis macrochirus)                              | Ι      | Lakes, Ponds, Low Gradient |
| Pumpkinseed (Lepomis gibbosus)                              | Ι      | Lakes, Ponds, Low Gradient |
| Warmouth (Lepomis gulosis)                                  | Ι      | Lakes, Ponds, Low Gradient |
| Yellow perch (Perca flavescens)                             | Ι      | Lakes, Ponds, Low Gradient |
| Channel catfish (Ictalurus punctatus)                       | Ι      | Lakes, Ponds, Low Gradient |
| Flathead catfish (Pylodictis olivaris)                      | Ι      | Lakes, Ponds, Low Gradient |
| Brown bullhead (Ameiurus nebulosus)                         | Ι      | Lakes, Ponds, Low Gradient |

Appendix Table 2. Wildlife Species in the Burnt River Subbasin

| Common Name                   | Scientific Name         | OR<br>Occurrence | OR Breeding<br>Status |
|-------------------------------|-------------------------|------------------|-----------------------|
| Amphibians                    |                         |                  |                       |
| Tiger Salamander              | Ambystoma tigrinum      | occurs           | breeds                |
| Long-toed Salamander          | Ambystoma macrodactylum | occurs           | breeds                |
| Western Red-backed Salamander | Plethodon vehiculum     | occurs           | breeds                |
| Tailed Frog                   | Ascaphus truei          | occurs           | breeds                |

|                             |                           | OR         |                       |
|-----------------------------|---------------------------|------------|-----------------------|
| Common Name                 | Scientific Name           | Occurrence | OR Breeding<br>Status |
| Great Basin Spadefoot       | Scaphiopus intermontanus  | occurs     | breeds                |
| Western Toad                | Bufo boreas               | occurs     | breeds                |
| Woodhouse's Toad            | Bufo woodhousii           | occurs     | breeds                |
| Pacific Chorus (Tree) Frog  | Pseudacris regilla        | occurs     | breeds                |
| Red-legged Frog             | Rana aurora               | occurs     | breeds                |
| Oregon Spotted Frog         | Rana pretiosa             | occurs     | breeds                |
| Columbia Spotted Frog       | Rana luteiventris         | occurs     | breeds                |
| Northern Leopard Frog       | Rana pipiens              | occurs     | breeds                |
| Bullfrog                    | Rana catesbeiana          | non-native | breeds                |
| Total Amphibians:           | 13                        | non-nauve  | biccus                |
| Birds                       | 10                        |            |                       |
| Common Loon                 | Gavia immer               | occurs     | non-breeder           |
| Pied-billed Grebe           | Podilymbus podiceps       | occurs     | breeds                |
| Horned Grebe                | Podiceps auritus          | occurs     | breeds                |
| Red-necked Grebe            | Podiceps grisegena        | occurs     | breeds                |
| Eared Grebe                 | Podiceps nigricollis      | occurs     | breeds                |
| Western Grebe               | Aechmophorus occidentalis | occurs     | breeds                |
| Clark's Grebe               | Aechmophorus clarkii      | occurs     | breeds                |
| American White Pelican      | Pelecanus erythrorhynchos | occurs     | breeds                |
| Double-crested Cormorant    | Phalacrocorax auritus     | occurs     | breeds                |
| American Bittern            | Botaurus lentiginosus     | occurs     | breeds                |
| Least Bittern               | Ixobrychus exilis         | occurs     | breeds                |
| Great Blue Heron            | Ardea herodias            | occurs     | breeds                |
| Great Egret                 | Ardea alba                | occurs     | breeds                |
| Snowy Egret                 | Egretta thula             | occurs     | breeds                |
| Cattle Egret                | Bubulcus ibis             | occurs     | breeds                |
| Green Heron                 | Butorides virescens       | occurs     | breeds                |
| Black-crowned Night-heron   | Nycticorax nycticorax     | occurs     | breeds                |
| White-faced Ibis            | Plegadis chihi            | occurs     | breeds                |
| Turkey Vulture              | Cathartes aura            | occurs     | breeds                |
| Greater White-fronted Goose | Anser albifrons           | occurs     | non-breeder           |
| Snow Goose                  | Chen Ccaerulescens        | occurs     | non-breeder           |
| Ross's Goose                | Chen rossii               | occurs     | non-breeder           |
| Canada Goose                | Branta canadensis         | occurs     | breeds                |
| Trumpeter Swan              | Cygnus buccinator         | occurs     | breeds                |
| Tundra Swan                 | Cygnus columbianus        | occurs     | non-breeder           |
| Wood Duck                   | Aix sponsa                | occurs     | breeds                |
| Gadwall                     | Anas strepera             | occurs     | breeds                |
| Eurasian Wigeon             | Anas penelope             | occurs     | non-breeder           |
| American Wigeon             | Anas americana            | occurs     | breeds                |
| Mallard                     | Anas platyrhynchos        | occurs     | breeds                |
| Blue-winged Teal            | Anas discors              | occurs     | breeds                |
| Cinnamon Teal               | Anas cyanoptera           | occurs     | breeds                |
| Northern Shoveler           | Anas clypeata             | occurs     | breeds                |
| Northern Pintail            | Anas acuta                | occurs     | breeds                |
| Green-winged Teal           | Anas crecca               | occurs     | breeds                |
| Canvasback                  | Aythya valisineria        | occurs     | breeds                |
| Redhead                     | Aythya americana          | occurs     | breeds                |
| Ring-necked Duck            | Aythya collaris           | occurs     | breeds                |
|                             |                           | 0000.0     | 210000                |

|                        |                           | OR           | OR Breeding       |
|------------------------|---------------------------|--------------|-------------------|
| Common Name            | Scientific Name           | Occurrence   | Status            |
| Greater Scaup          | Aythya marila             | occurs       | non-breeder       |
| Lesser Scaup           | Aythya affinis            | occurs       | breeds            |
| Harlequin Duck         | Histrionicus histrionicus | occurs       | breeds            |
| Surf Scoter            | Melanitta perspicillata   | occurs       | non-breeder       |
| Bufflehead             | Bucephala albeola         | occurs       | breeds            |
| Common Goldeneye       | Bucephala clangula        | occurs       | non-breeder       |
| Barrow's Goldeneye     | Bucephala islandica       | occurs       | breeds            |
| Hooded Merganser       | Lophodytes cucullatus     | occurs       | breeds            |
| Common Merganser       | Mergus merganser          | occurs       | breeds            |
| Red-breasted Merganser | Mergus serrator           | occurs       | non-breeder       |
| Ruddy Duck             | Oxyura jamaicensis        | occurs       | breeds            |
| Osprey                 | Pandion haliaetus         | occurs       | breeds            |
| White-tailed Kite      | Elanus leucurus           | occurs       | breeds            |
| Bald Eagle             | Haliaeetus leucocephalus  | occurs       | breeds            |
| Northern Harrier       | Circus cyaneus            | occurs       | breeds            |
| Sharp-shinned Hawk     | Accipiter striatus        | occurs       | breeds            |
| Cooper's Hawk          | Accipiter cooperii        | occurs       | breeds            |
| Northern Goshawk       | Accipiter gentilis        | occurs       | breeds            |
| Red-shouldered Hawk    | Buteo lineatus            | occurs       | breeds            |
| Swainson's Hawk        | Buteo swainsoni           | occurs       | breeds            |
| Red-tailed Hawk        | Buteo jamaicensis         | occurs       | breeds            |
| Ferruginous Hawk       | Buteo regalis             | occurs       | breeds            |
| Rough-legged Hawk      | Buteo lagopus             | occurs       | non-breeder       |
| Golden Eagle           | Aquila chrysaetos         | occurs       | breeds            |
| American Kestrel       | Falco sparverius          | occurs       | breeds            |
| Merlin                 | Falco columbarius         | occurs       | bred historically |
| Gyrfalcon              | Falco rusticolus          | occurs       | non-breeder       |
| Peregrine Falcon       | Falco peregrinus          | occurs       | breeds            |
| Prairie Falcon         | Falco mexicanus           | occurs       | breeds            |
| Chukar                 | Alectoris chukar          | non-native   | breeds            |
| Gray Partridge         | Perdix perdix             | non-native   | breeds            |
| Ring-necked Pheasant   | Phasianus colchicus       | non-native   | breeds            |
| Ruffed Grouse          | Bonasa umbellus           | occurs       | breeds            |
| Sage Grouse            | Centrocercus urophasianus | occurs       | breeds            |
| Spruce Grouse          | Falcipennis canadensis    | occurs       | breeds            |
| Blue Grouse            | Dendragapus obscurus      | occurs       | breeds            |
| Sharp-tailed Grouse    | Tympanuchus phasianellus  | reintroduced | breeds            |
| Wild Turkey            | Meleagris gallopavo       | non-native   | breeds            |
| Mountain Quail         | Oreortyx pictus           | occurs       | breeds            |
| California Quail       | Callipepla californica    | occurs       | breeds            |
| Northern Bobwhite      | Colinus virginianus       | non-native   | breeds            |
| Virginia Rail          | Rallus limicola           | occurs       | breeds            |
| Sora                   | Porzana carolina          | occurs       | breeds            |
| American Coot          | Fulica americana          | occurs       | breeds            |
| Sandhill Crane         | Grus canadensis           | occurs       | breeds            |
| Black-bellied Plover   | Pluvialis squatarola      | occurs       | non-breeder       |
| American Golden-Plover | Pluvialis dominica        | occurs       | non-breeder       |
| Pacific Golden-Plover  | Pluvialis fulva           | occurs       | non-breeder       |
| Snowy Plover           | Charadrius alexandrinus   | occurs       | breeds            |
|                        |                           | 000010       | 5.0040            |

| Common Name              | Scientific Name                    | OR<br>Occurrence | OR Breeding<br>Status |
|--------------------------|------------------------------------|------------------|-----------------------|
| Semipalmated Plover      | Charadrius semipalmatus            | occurs           | non-breeder           |
| Killdeer                 | Charadrius vociferus               | occurs           | breeds                |
| Black-necked Stilt       | Himantopus mexicanus               | occurs           | breeds                |
| American Avocet          | Recurvirostra americana            | occurs           | breeds                |
| Greater Yellowlegs       | Tringa melanoleuca                 | occurs           | non-breeder           |
| Lesser Yellowlegs        | Tringa flavipes                    | occurs           | non-breeder           |
| Solitary Sandpiper       | Tringa solitaria                   | occurs           | non-breeder           |
| Willet                   | Catoptrophorus semipalmatus        | occurs           | breeds                |
| Spotted Sandpiper        | Actitis macularia                  | occurs           | breeds                |
| Upland Sandpiper         | Bartramia longicauda               | occurs           | breeds                |
| Whimbrel                 | Numenius phaeopus                  | occurs           | non-breeder           |
| Long-billed Curlew       | Numenius americanus                | occurs           | breeds                |
| Marbled Godwit           | Limosa fedoa                       |                  | non-breeder           |
| Red Knot                 | Calidris canutus                   | OCCUIS           | non-breeder           |
|                          | Calidris canutus<br>Calidris alba  | occurs           | non-breeder           |
| Sanderling               |                                    | occurs           |                       |
| Semipalmated Sandpiper   | Calidris pusilla<br>Calidris mauri | OCCUIS           | non-breeder           |
| Western Sandpiper        |                                    | occurs           | non-breeder           |
| Least Sandpiper          | Calidris minutilla                 | occurs           | non-breeder           |
| Baird's Sandpiper        | Calidris bairdii                   | occurs           | non-breeder           |
| Pectoral Sandpiper       | Calidris melanotos                 | occurs           | non-breeder           |
| Dunlin<br>Otik Conduinen | Calidris alpina                    | occurs           | non-breeder           |
| Stilt Sandpiper          | Calidris himantopus                | occurs           | non-breeder           |
| Short-billed Dowitcher   | Limnodromus griseus                | occurs           | non-breeder           |
| Long-billed Dowitcher    | Limnodromus scolopaceus            | occurs           | non-breeder           |
| Common Snipe             | Gallinago gallinago                | occurs           | breeds                |
| Wilson's Phalarope       | Phalaropus tricolor                | occurs           | breeds                |
| Red-necked Phalarope     | Phalaropus lobatus                 | occurs           | non-breeder           |
| Franklin's Gull          | Larus pipixcan                     | occurs           | breeds                |
| Bonaparte's Gull         | Larus philadelphia                 | occurs           | non-breeder           |
| Mew Gull                 | Larus canus                        | occurs           | non-breeder           |
| Ring-billed Gull         | Larus delawarensis                 | occurs           | breeds                |
| California Gull          | Larus californicus                 | occurs           | breeds                |
| Herring Gull             | Larus argentatus                   | occurs           | non-breeder           |
| Caspian Tern             | Sterna caspia                      | occurs           | breeds                |
| Common Tern              | Sterna hirundo                     | occurs           | non-breeder           |
| Forster's Tern           | Sterna forsteri                    | occurs           | breeds                |
| Black Tern               | Chlidonias niger                   | occurs           | breeds                |
| Rock Dove                | Columba livia                      | non-native       | breeds                |
| Band-tailed Pigeon       | Columba fasciata                   | occurs           | breeds                |
| Mourning Dove            | Zenaida macroura                   | occurs           | breeds                |
| Yellow-billed Cuckoo     | Coccyzus americanus                | occurs           | breeds                |
| Barn Owl                 | Tyto alba                          | occurs           | breeds                |
| Flammulated Owl          | Otus flammeolus                    | occurs           | breeds                |
| Western Screech-owl      | Otus kennicottii                   | occurs           | breeds                |
| Great Horned Owl         | Bubo virginianus                   | occurs           | breeds                |
| Snowy Owl                | Nyctea scandiaca                   | occurs           | non-breeder           |
| Northern Pygmy-owl       | Glaucidium gnoma                   | occurs           | breeds                |
| Burrowing Owl            | Athene cunicularia                 | occurs           | breeds                |
| Barred Owl               | Strix varia                        | occurs           | breeds                |

| Common Name               | Scientific Name          | OR<br>Occurrence | OR Breeding<br>Status |
|---------------------------|--------------------------|------------------|-----------------------|
| Great Gray Owl            | Strix nebulosa           | occurs           | breeds                |
| Long-eared Owl            | Asio otus                | occurs           | breeds                |
| Short-eared Owl           | Asio flammeus            | occurs           | breeds                |
| Boreal Owl                | Aegolius funereus        | occurs           | breeds                |
| Northern Saw-whet Owl     | Aegolius acadicus        | occurs           | breeds                |
| Common Nighthawk          | Chordeiles minor         | occurs           | breeds                |
| Common Poorwill           | Phalaenoptilus nuttallii | occurs           | breeds                |
| Black Swift               | Cypseloides niger        | occurs           | breeds                |
| Vaux's Swift              | Chaetura vauxi           | occurs           | breeds                |
| White-throated Swift      | Aeronautes saxatalis     | occurs           | breeds                |
| Black-chinned Hummingbird | Archilochus alexandri    | occurs           | breeds                |
| Calliope Hummingbird      | Stellula calliope        | occurs           | breeds                |
| Broad-tailed Hummingbird  | Selasphorus platycercus  | occurs           | breeds                |
| Rufous Hummingbird        | Selasphorus rufus        | occurs           | breeds                |
| Belted Kingfisher         | Ceryle alcyon            | occurs           | breeds                |
| Lewis's Woodpecker        | Melanerpes lewis         | occurs           | breeds                |
| Williamson's Sapsucker    | Sphyrapicus thyroideus   | occurs           | breeds                |
| Red-naped Sapsucker       | Sphyrapicus nuchalis     | occurs           | breeds                |
| Red-breasted Sapsucker    | Sphyrapicus ruber        | occurs           | breeds                |
| Downy Woodpecker          | Picoides pubescens       | occurs           | breeds                |
| Hairy Woodpecker          | Picoides villosus        | occurs           | breeds                |
| White-headed Woodpecker   | Picoides albolarvatus    | occurs           | breeds                |
| Three-toed Woodpecker     | Picoides tridactylus     | occurs           | breeds                |
| Black-backed Woodpecker   | Picoides arcticus        |                  | breeds                |
| Northern Flicker          |                          | occurs           | breeds                |
|                           | Colaptes auratus         | occurs           | breeds                |
| Pileated Woodpecker       | Dryocopus pileatus       | occurs           |                       |
| Olive-sided Flycatcher    | Contopus cooperi         | occurs           | breeds                |
| Western Wood-pewee        | Contopus sordidulus      | occurs           | breeds                |
| Willow Flycatcher         | Empidonax traillii       | occurs           | breeds                |
| Least Flycatcher          | Empidonax minimus        | occurs           | non-breeder           |
| Hammond's Flycatcher      | Empidonax hammondii      | occurs           | breeds                |
| Gray Flycatcher           | Empidonax wrightii       | occurs           | breeds                |
| Dusky Flycatcher          | Empidonax oberholseri    | occurs           | breeds                |
| Pacific-slope Flycatcher  | Empidonax difficilis     | occurs           | breeds                |
| Cordilleran Flycatcher    | Empidonax occidentalis   | occurs           | breeds                |
| Black Phoebe              | Sayornis nigricans       | occurs           | breeds                |
| Say's Phoebe              | Sayornis saya            | occurs           | breeds                |
| Ash-throated Flycatcher   | Myiarchus cinerascens    | occurs           | breeds                |
| Western Kingbird          | Tyrannus verticalis      | occurs           | breeds                |
| Eastern Kingbird          | Tyrannus tyrannus        | occurs           | breeds                |
| Loggerhead Shrike         | Lanius Iudovicianus      | occurs           | breeds                |
| Northern Shrike           | Lanius excubitor         | occurs           | non-breeder           |
| Cassin's Vireo            | Vireo cassinii           | occurs           | breeds                |
| Hutton's Vireo            | Vireo huttoni            | occurs           | breeds                |
| Warbling Vireo            | Vireo gilvus             | occurs           | breeds                |
| Red-eyed Vireo            | Vireo olivaceus          | occurs           | breeds                |
| Gray Jay                  | Perisoreus canadensis    | occurs           | breeds                |
| Steller's Jay             | Cyanocitta stelleri      | occurs           | breeds                |
| Western Scrub-Jay         | Aphelocoma californica   | occurs           | breeds                |

| Common Name                               | Scientific Name                                  | OR<br>Occurrence | OR Breeding<br>Status |
|---|--|------------------|-----------------------|
| Pinyon Jay                                | Gymnorhinus cyanocephalus                        | occurs           | breeds                |
| Clark's Nutcracker                        | Nucifraga columbiana                             | occurs           | breeds                |
| Black-billed Magpie                       | Pica pica  | occurs           | breeds                |
| American Crow                             | Corvus brachyrhynchos                            | occurs           | breeds                |
| Common Raven                              | Corvus corax                                     | occurs           | breeds                |
| Horned Lark                               | Eremophila alpestris                             | occurs           | breeds                |
| Purple Martin                             | Progne subis                                     | occurs           | breeds                |
| Tree Swallow                              | Tachycineta bicolor                              | occurs           | breeds                |
| Violet-green Swallow                      | Tachycineta thalassina                           | occurs           | breeds                |
| Northern Rough-winged Swallow             | Stelgidopteryx serripennis                       | occurs           | breeds                |
| Bank Swallow                              | Riparia riparia                                  | occurs           | breeds                |
| Cliff Swallow                             | Petrochelidon pyrrhonota                         | occurs           | breeds                |
| Barn Swallow                              | Hirundo rustica                                  | occurs           | breeds                |
| Black-capped Chickadee                    | Poecile atricapillus                             | occurs           | breeds                |
| Mountain Chickadee                        | Poecile gambeli                                  | occurs           | breeds                |
| Chestnut-backed Chickadee                 | Poecile rufescens                                | occurs           | breeds                |
| Oak Titmouse                              | Baeolophus inornatus                             | occurs           | breeds                |
| Juniper Titmouse                          | Baeolophus griseus                               | occurs           | breeds                |
| Bushtit                                   | Psaltriparus minimus                             | occurs           | breeds                |
| Red-breasted Nuthatch                     | Satta canadensis                                 | occurs           | breeds                |
| White-breasted Nuthatch                   | Sitta carolinensis                               | occurs           | breeds                |
| Pygmy Nuthatch                            |  | occurs           | breeds                |
| Brown Creeper                             | Sitta pygmaea<br>Certhia americana               |                  | breeds                |
| Rock Wren                                 |  | occurs           | breeds                |
| Canyon Wren                               | Salpinctes obsoletus<br>Catherpes mexicanus      | occurs           | breeds                |
| Bewick's Wren                             |  | occurs           | breeds                |
| House Wren                                | Thryomanes bewickii<br>Trogladutaa aadan         | occurs           | breeds                |
| Winter Wren                               | Troglodytes aedon                                | occurs           | breeds                |
| Marsh Wren                                | Troglodytes troglodytes<br>Cistothorus palustris | occurs           | breeds                |
| American Dipper                           | Cinclus mexicanus                                | occurs           | breeds                |
| Golden-crowned Kinglet                    |  | occurs           | breeds                |
| Ruby-crowned Kinglet                      | Regulus satrapa<br>Regulus calendula             | occurs           | breeds                |
|   | •  | occurs           | breeds                |
| Blue-gray Gnatcatcher<br>Western Bluebird | Polioptila caerulea                              | occurs           | breeds                |
| Mountain Bluebird                         | Sialia mexicana<br>Sialia currucoides            | occurs           | breeds                |
| Townsend's Solitaire                      | Myadestes townsendi                              | occurs           | breeds                |
| Veery                                     | Catharus fuscescens                              | occurs<br>occurs | breeds                |
| Swainson's Thrush                         | Catharus ustulatus                               |                  | breeds                |
| Hermit Thrush                             |  | occurs           | breeds                |
| American Robin                            | Catharus guttatus                                | occurs           | breeds                |
| Varied Thrush                             | Turdus migratorius<br>Ixoreus naevius            | occurs           | breeds                |
|   | Dumetella carolinensis                           | occurs           | breeds                |
| Gray Catbird<br>Northern Mockingbird      |  | occurs           | non-breeder           |
| U U                                       | Mimus polyglottos                                | occurs           |                       |
| Sage Thrasher                             | Oreoscoptes montanus                             | OCCURS           | breeds                |
| European Starling                         | Sturnus vulgaris                                 | non-native       | breeds                |
| American Pipit                            | Anthus rubescens                                 | occurs           | breeds                |
| Bohemian Waxwing                          | Bombycilla garrulus                              | occurs           | non-breeder           |
| Cedar Waxwing                             | Bombycilla cedrorum                              | occurs           | breeds                |
| Orange-crowned Warbler                    | Vermivora celata                                 | occurs           | breeds                |

| Common Name                 | Scientific Name               | OR<br>Occurrence | OR Breeding<br>Status |
|-----------------------------|-------------------------------|------------------|-----------------------|
| Nashville Warbler           | Vermivora ruficapilla         | occurs           | breeds                |
| Yellow Warbler              | Dendroica petechia            | occurs           | breeds                |
| Yellow-rumped Warbler       | Dendroica coronata            | occurs           | breeds                |
| Black-throated Gray Warbler | Dendroica nigrescens          | occurs           | breeds                |
| Townsend's Warbler          | Dendroica townsendi           | occurs           | breeds                |
| Hermit Warbler              | Dendroica occidentalis        | occurs           | breeds                |
| American Redstart           | Setophaga ruticilla           | occurs           | breeds                |
| Northern Waterthrush        | Seiurus noveboracensis        | occurs           | breeds                |
| Macgillivray's Warbler      | Oporornis tolmiei             | occurs           | breeds                |
| Common Yellowthroat         | Geothlypis trichas            | occurs           | breeds                |
| Wilson's Warbler            | Wilsonia pusilla              | occurs           | breeds                |
| Yellow-breasted Chat        | Icteria virens                |                  | breeds                |
| Western Tanager             |                               | occurs           | breeds                |
| Green-tailed Towhee         | Piranga Iudoviciana           | occurs           | breeds                |
|                             | Pipilo chlorurus              | occurs           |                       |
| Spotted Towhee              | Pipilo maculatus              | occurs           | breeds                |
| American Tree Sparrow       | Spizella arborea              | occurs           | non-breeder           |
| Chipping Sparrow            | Spizella passerina            | occurs           | breeds                |
| Clay-colored Sparrow        | Spizella pallida              | occurs           | non-breeder           |
| Brewer's Sparrow            | Spizella breweri              | occurs           | breeds                |
| Vesper Sparrow              | Pooecetes gramineus           | occurs           | breeds                |
| Lark Sparrow                | Chondestes grammacus          | occurs           | breeds                |
| Black-throated Sparrow      | Amphispiza bilineata          | occurs           | breeds                |
| Sage Sparrow                | Amphispiza belli              | occurs           | breeds                |
| Savannah Sparrow            | Passerculus sandwichensis     | occurs           | breeds                |
| Grasshopper Sparrow         | Ammodramus savannarum         | occurs           | breeds                |
| Fox Sparrow                 | Passerella iliaca             | occurs           | breeds                |
| Song Sparrow                | Melospiza melodia             | occurs           | breeds                |
| Lincoln's Sparrow           | Melospiza lincolnii           | occurs           | breeds                |
| Swamp Sparrow               | Melospiza georgiana           | occurs           | non-breeder           |
| White-throated Sparrow      | Zonotrichia albicollis        | occurs           | non-breeder           |
| Harris's Sparrow            | Zonotrichia querula           | occurs           | non-breeder           |
| White-crowned Sparrow       | Zonotrichia leucophrys        | occurs           | breeds                |
| Golden-crowned Sparrow      | Zonotrichia atricapilla       | occurs           | non-breeder           |
| Dark-eyed Junco             | Junco hyemalis                | occurs           | breeds                |
| Lapland Longspur            | Calcarius Iapponicus          | occurs           | non-breeder           |
| Snow Bunting                | Plectrophenax nivalis         | occurs           | non-breeder           |
| Black-headed Grosbeak       | Pheucticus melanocephalus     | occurs           | breeds                |
| Lazuli Bunting              | Passerina amoena              | occurs           | breeds                |
| Bobolink                    | Dolichonyx oryzivorus         | occurs           | breeds                |
| Red-winged Blackbird        | Agelaius phoeniceus           | occurs           | breeds                |
| Tricolored Blackbird        | Agelaius tricolor             | occurs           | breeds                |
| Western Meadowlark          | Sturnella neglecta            | occurs           | breeds                |
| Yellow-headed Blackbird     | Xanthocephalus xanthocephalus | occurs           | breeds                |
| Brewer's Blackbird          | Euphagus cyanocephalus        | occurs           | breeds                |
| Brown-headed Cowbird        | Molothrus ater                | occurs           | breeds                |
| Bullock's Oriole            | Icterus bullockii             | occurs           | breeds                |
| Gray-crowned Rosy-Finch     | Leucosticte tephrocotis       | occurs           | breeds                |
| Black Rosy-finch            | Leucosticte atrata            | occurs           | breeds                |
| Pine Grosbeak               | Pinicola enucleator           | occurs           | breeds                |
|                             |                               |                  | 2.0040                |

|                                 |                            | OR         | OR Breeding |
|---------------------------------|----------------------------|------------|-------------|
| Common Name                     | Scientific Name            | Occurrence | Status      |
| Purple Finch                    | Carpodacus purpureus       | occurs     | breeds      |
| Cassin's Finch                  | Carpodacus cassinii        | occurs     | breeds      |
| House Finch                     | Carpodacus mexicanus       | occurs     | breeds      |
| Red Crossbill                   | Loxia curvirostra          | occurs     | breeds      |
| White-winged Crossbill          | Loxia leucoptera           | occurs     | non-breeder |
| Common Redpoll                  | Carduelis flammea          | occurs     | non-breeder |
| Pine Siskin                     | Carduelis pinus            | occurs     | breeds      |
| Lesser Goldfinch                | Carduelis psaltria         | occurs     | breeds      |
| American Goldfinch              | Carduelis tristis          | occurs     | breeds      |
| Evening Grosbeak                | Coccothraustes vespertinus | occurs     | breeds      |
| House Sparrow                   | Passer domesticus          | non-native | breeds      |
| Total Birds:                    | 294                        |            |             |
| Mammals                         |                            |            |             |
| Virginia Opossum                | Didelphis virginiana       | non-native | breeds      |
| Preble's Shrew                  | Sorex preblei              | occurs     | breeds      |
| Vagrant Shrew                   | Sorex vagrans              | occurs     | breeds      |
| Montane Shrew                   | Sorex monticolus           | occurs     | breeds      |
| Water Shrew                     | Sorex palustris            | occurs     | breeds      |
| Merriam's Shrew                 | Sorex merriami             | occurs     | breeds      |
| Coast Mole                      | Scapanus orarius           | occurs     | breeds      |
| California Myotis               | Myotis californicus        | occurs     | breeds      |
| Western Small-footed Myotis     | Myotis ciliolabrum         | occurs     | breeds      |
| Yuma Myotis                     | Myotis yumanensis          | occurs     | breeds      |
| Little Brown Myotis             | Myotis lucifugus           | occurs     | breeds      |
| Long-legged Myotis              | Myotis volans              | occurs     | breeds      |
| Fringed Myotis                  | Myotis thysanodes          | occurs     | breeds      |
| Long-eared Myotis               | Myotis evotis              | occurs     | breeds      |
| Silver-haired Bat               | Lasionycteris noctivagans  | occurs     | breeds      |
| Western Pipistrelle             | Pipistrellus hesperus      | occurs     | breeds      |
| Big Brown Bat                   | Eptesicus fuscus           | occurs     | breeds      |
| Hoary Bat                       | Lasiurus cinereus          | occurs     | non-breeder |
| Spotted Bat                     | Euderma maculatum          | accidental | non-breeder |
| Townsend's Big-eared Bat        | Corynorhinus townsendii    | occurs     | breeds      |
| Pallid Bat                      | Antrozous pallidus         | occurs     | breeds      |
| American Pika                   | Ochotona princeps          | occurs     | breeds      |
| Pygmy Rabbit                    | Brachylagus idahoensis     | occurs     | breeds      |
| Nuttall's (Mountain) Cottontail | Sylvilagus nuttallii       | occurs     | breeds      |
| Snowshoe Hare                   | Lepus americanus           | occurs     | breeds      |
| White-tailed Jackrabbit         | Lepus townsendii           | occurs     | breeds      |
| Black-tailed Jackrabbit         | Lepus californicus         | occurs     | breeds      |
| Least Chipmunk                  | Tamias minimus             | occurs     | breeds      |
| Yellow-pine Chipmunk            | Tamias amoenus             | occurs     | breeds      |
| Yellow-bellied Marmot           | Marmota flaviventris       | occurs     | breeds      |
| White-tailed Antelope Squirrel  | Ammospermophilus leucurus  | occurs     | breeds      |
| Townsend's Ground Squirrel      | Spermophilus townsendii    | occurs     | breeds      |
| Merriam's Ground Squirrel       | Spermophilus canus         | occurs     | breeds      |
| Piute Ground Squirrel           | Spermophilus mollis        | occurs     | breeds      |
| Belding's Ground Squirrel       | Spermophilus beldingi      | occurs     | breeds      |
| Columbian Ground Squirrel       | Spermophilus columbianus   | occurs     | breeds      |
| -                               |                            |            |             |

|                                |                               | 00               |                       |
|--------------------------------|-------------------------------|------------------|-----------------------|
| Common Name                    | Scientific Name               | OR<br>Occurrence | OR Breeding<br>Status |
| Golden-mantled Ground Squirrel | Spermophilus lateralis        | occurs           | breeds                |
| Eastern Gray Squirrel          | Sciurus carolinensis          | non-native       | breeds                |
| Eastern Fox Squirrel           | Sciurus niger                 | non-native       | breeds                |
| Red Squirrel                   | Tamiasciurus hudsonicus       | occurs           | breeds                |
| Douglas' Squirrel              | Tamiasciurus douglasii        | occurs           | breeds                |
| Northern Flying Squirrel       | Glaucomys sabrinus            | occurs           | breeds                |
| Northern Pocket Gopher         | Thomomys talpoides            | occurs           | breeds                |
| Botta's (Pistol River) Pocket  |                               | 000010           | breede                |
| Gopher                         | Thomomys bottae               | occurs           | breeds                |
| Townsend's Pocket Gopher       | Thomomys townsendii           | occurs           | breeds                |
| Great Basin Pocket Mouse       | Perognathus parvus            | occurs           | breeds                |
| Little Pocket Mouse            | Perognathus longimembris      | occurs           | breeds                |
| Dark Kangaroo Mouse            | Microdipodops megacephalus    | occurs           | breeds                |
| Ord's Kangaroo Rat             | Dipodomys ordii               | occurs           | breeds                |
| Chisel-toothed Kangaroo Rat    | Dipodomys microps             | occurs           | breeds                |
| American Beaver                | Castor canadensis             | occurs           | breeds                |
| Western Harvest Mouse          | Reithrodontomys megalotis     | occurs           | breeds                |
| Deer Mouse                     | Peromyscus maniculatus        | occurs           | breeds                |
| Canyon Mouse                   | Peromyscus crinitus           | occurs           | breeds                |
| Pinon Mouse                    | Peromyscus truei              | occurs           | breeds                |
| Northern Grasshopper Mouse     | Onychomys leucogaster         | occurs           | breeds                |
| Desert Woodrat                 | Neotoma lepida                | occurs           | breeds                |
| Bushy-tailed Woodrat           | Neotoma cinerea               | occurs           | breeds                |
| Southern Red-backed Vole       | Clethrionomys gapperi         | occurs           | breeds                |
| Heather Vole                   | Phenacomys intermedius        | occurs           | breeds                |
| Montane Vole                   | Microtus montanus             | occurs           | breeds                |
| Long-tailed Vole               | Microtus longicaudus          | occurs           | breeds                |
| Water Vole                     | Microtus richardsoni          | occurs           | breeds                |
| Sagebrush Vole                 | Lemmiscus curtatus            | occurs           | breeds                |
| Muskrat                        | Ondatra zibethicus            | occurs           | breeds                |
| Black Rat                      | Rattus rattus                 | non-native       | breeds                |
| Norway Rat                     | Rattus norvegicus             | non-native       | breeds                |
| House Mouse                    | Mus musculus                  | non-native       | breeds                |
| Western Jumping Mouse          | Zapus princeps                | occurs           | breeds                |
| Common Porcupine               | Erethizon dorsatum            | occurs           | breeds                |
| Coyote                         | Canis latrans                 | occurs           | breeds                |
| Gray Wolf                      | Canis lupus                   | extirpated       | bred-historically     |
| Red Fox                        | Vulpes vulpes                 | occurs           | breeds                |
| Kit Fox                        | Vulpes velox                  | occurs           | breeds                |
| Gray Fox                       | ,<br>Urocyon cinereoargenteus | occurs           | breeds                |
| Black Bear                     | Ursus americanus              | occurs           | breeds                |
| Grizzly Bear                   | Ursus arctos                  | extirpated       | bred-historically     |
| Raccoon                        | Procyon lotor                 | occurs           | breeds                |
| American Marten                | Martes americana              | occurs           | breeds                |
| Fisher                         | Martes pennanti               | occurs           | breeds                |
| Ermine                         | Mustela erminea               | occurs           | breeds                |
| Long-tailed Weasel             | Mustela frenata               | occurs           | breeds                |
| Mink                           | Mustela vison                 | occurs           | breeds                |
| Wolverine                      | Gulo gulo                     | occurs           | breeds                |
|                                | -                             | -                | -                     |

| Common Name                      | Scientific Name                  | OR<br>Occurrence | OR Breeding<br>Status |
|----------------------------------|----------------------------------|------------------|-----------------------|
| American Badger                  | Taxidea taxus                    | occurs           | breeds                |
| Western Spotted Skunk            | Spilogale gracilis               | occurs           | breeds                |
| Striped Skunk                    | Mephitis mephitis                | occurs           | breeds                |
| Northern River Otter             | Lutra canadensis                 | occurs           | breeds                |
| Mountain Lion                    | Puma concolor                    | occurs           | breeds                |
| Lynx                             | Lynx canadensis                  | occurs           | breeds                |
| Bobcat                           | Lynx rufus                       | occurs           | breeds                |
| Feral Horse                      | Equus caballus                   | non-native       | breeds                |
| Rocky Mountain Elk               | Cervus elaphus nelsoni           | occurs           | breeds                |
|                                  | Odocoileus hemionus              | ocouro           | 510000                |
| Black-tailed Deer (westside)     | columbianus                      | occurs           | breeds                |
| White-tailed Deer (eastside)     | Odocoileus virginianus ochrourus | occurs           | breeds                |
| Moose                            | Alces alces                      | accidental       | non-breeder           |
| Pronghorn Antelope               | Antilocapra americana            | occurs           | breeds                |
| Mountain Goat                    | Oreamnos americanus              | reintroduced     | breeds                |
| Bighorn Sheep                    | Ovis canadensis                  | occurs           | breeds                |
| Total Mammals:                   | 99                               |                  |                       |
| Reptiles                         |                                  |                  |                       |
| Painted Turtle                   | Chrysemys picta                  | occurs           | breeds                |
| Western Pond Turtle              | Clemmys marmorata                | occurs           | breeds                |
| Southern Alligator Lizard        | Elgaria multicarinata            | occurs           | breeds                |
| Mojave Black-collared Lizard     | Crotaphytus bicinctores          | occurs           | breeds                |
| Long-nosed Leopard Lizard        | Gambelia wislizenii              | occurs           | breeds                |
| Short-horned Lizard              | Phrynosoma douglassii            | occurs           | breeds                |
| Desert Horned Lizard             | Phrynosoma platyrhinos           | occurs           | breeds                |
| Sagebrush Lizard                 | Sceloporus graciosus             | occurs           | breeds                |
| Western Fence Lizard             | Sceloporus occidentalis          | occurs           | breeds                |
| Side-blotched Lizard             | Uta stansburiana                 | occurs           | breeds                |
| Western Skink                    | Eumeces skiltonianus             | occurs           | breeds                |
| Western Whiptail                 | Cnemidophorus tigris             | occurs           | breeds                |
| Rubber Boa                       | Charina bottae                   | occurs           | breeds                |
| Racer                            | Coluber constrictor              | occurs           | breeds                |
| Ringneck Snake                   | Diadophis punctatus              | occurs           | breeds                |
| Night Snake                      | Hypsiglena torquata              | occurs           | breeds                |
| Common Kingsnake                 | Lampropeltis getula              | occurs           | breeds                |
| California Mountain Kingsnake    | Lampropeltis zonata              | occurs           | breeds                |
| Striped Whipsnake                | Masticophis taeniatus            | occurs           | breeds                |
| Gopher Snake                     | Pituophis catenifer              | occurs           | breeds                |
| Western Ground Snake             | Sonora semiannulata              | occurs           | breeds                |
| Western Terrestrial Garter Snake | Thamnophis elegans               | occurs           | breeds                |
| Common Garter Snake              | Thamnophis sirtalis              | occurs           | breeds                |
| Western Rattlesnake              | Crotalus viridis                 | occurs           | breeds                |
| Total Reptiles:                  | 24                               |                  |                       |

Total Species: 430

**Appendix Table 3.** Terrestrial Focal Species Selection Matrix for the Burnt River Subbasin indicating species with any state or federal special status, critical functional link and/or functional specialization with additional annotations for number of KEFs, habitat associations, Partners in Flight species (PIF) and Habitat Evaluation Procedure species (HEP). Focal Species selected are highlighted.

|                              | Oregon<br>Federal   | Oregon<br>State     | Functional | Critical<br>Functional<br>Link | # of | # of<br>Habitats<br>Closely<br>Associated | # of<br>Habitats in<br>Decline or | Oregon<br>Game | Oregon<br>PIF<br>Priority<br>& Focal | HEP     |
|------------------------------|---------------------|---------------------|------------|--------------------------------|------|---|-----------------------------------|----------------|--------------------------------------|---------|
| Common Name                  | Status <sup>1</sup> | Status <sup>2</sup> | Specialist | Species                        | KEFs | With                                      | Threatened                        | Species        | Species                              | Species |
| Long-toed Salamander         |                     |                     |            | Yes                            | 1    | 2   | 0                                 |                |                                      |         |
| Great Basin Spadefoot        |                     |                     |            | Yes                            |      | 2   | 0                                 |                |                                      |         |
| Western Toad                 |                     | SV                  |            |                                |      | 2   | 0                                 |                |                                      |         |
| Woodhouse's Toad             |                     | SPN                 |            |                                |      | 2   | 0                                 |                |                                      |         |
| Columbia Spotted Frog        | С                   | SUS                 |            |                                |      | 2   | 0                                 |                |                                      |         |
| Northern Leopard Frog        |                     | SC                  |            |                                |      | 2   | 0                                 |                |                                      |         |
| Western Pond Turtle          |                     | SC                  | Yes        |                                |      | 2   | 0                                 |                |                                      |         |
| Mojave Black-collared Lizard |                     | SV                  |            |                                |      | 0   | 0                                 |                |                                      |         |
| Desert Horned Lizard         |                     | SV                  |            |                                |      | 0   | 0                                 |                |                                      |         |
| Sagebrush Lizard             |                     | SV                  |            |                                |      | 0   | 0                                 |                |                                      |         |
| Ringneck Snake               |                     |                     | Yes        |                                |      | 0   | 0                                 |                |                                      |         |
| Western Ground Snake         |                     | SPN                 |            |                                |      | 0   | 0                                 |                |                                      |         |
| Western Rattlesnake          |                     | SV                  |            |                                |      | 0   | 0                                 |                |                                      |         |
| Horned Grebe                 |                     | SPN                 |            |                                |      | 2   | 0                                 |                |                                      |         |
| American White Pelican       |                     | SV                  |            |                                |      | 1   | 0                                 |                |                                      |         |
| Double-crested Cormorant     |                     |                     |            | Yes                            |      | 1   | 0                                 |                |                                      |         |
| Great Blue Heron             |                     |                     |            | Yes                            | 3    | 3   | 0                                 |                |                                      |         |
| Snowy Egret                  |                     | SV                  |            |                                |      | 2   | 0                                 |                |                                      |         |
| Turkey Vulture               |                     |                     | Yes        |                                |      | 0   | 0                                 |                |                                      |         |
| Canada Goose                 |                     |                     |            | Yes                            | 1    | 3   | 0                                 | Game<br>Bird   |                                      |         |

| Common Name        | Oregon<br>Federal<br>Status <sup>1</sup> | Oregon<br>State<br>Status <sup>2</sup> | Functional<br>Specialist | Critical<br>Functional<br>Link<br>Species | # of<br>KEFs | # of<br>Habitats<br>Closely<br>Associated<br>With | # of<br>Habitats in<br>Decline or<br>Threatened | Oregon<br>Game<br>Species | Oregon<br>PIF<br>Priority<br>& Focal<br>Species | HEP<br>Species |
|--------------------|--|--|--------------------------|---|--------------|---|---|---------------------------|---|----------------|
| Redhead            |  |  |                          | Yes                                       | 1            | 2   | 0   | Game<br>Bird              |   |                |
| Greater Scaup      |  |  |                          | Yes                                       | 1            | 1   | 0   | Game<br>Bird              |   |                |
| Bufflehead         |  | SUS                                    |                          |   |              | 3   | 0   | Game<br>Bird              |   |                |
| Barrow's Goldeneye |  | SUS                                    |                          |   |              | 3   | 0   | Game<br>Bird              |   |                |
| Osprey             |  |  | Yes                      |   |              | 1   | 0   |                           |   |                |
| Bald Eagle         | LT                                       | LT                                     |                          |   |              | 0   | 0   |                           |   |                |
| Northern Goshawk   |  | SC                                     |                          |   |              | 3   | 2   |                           |   |                |
| Swainson's Hawk    |  | SV                                     |                          |   |              | 3   | 2   |                           | PIF   |                |
| Ferruginous Hawk   |  | SC                                     |                          |   |              | 2   | 2   |                           | PIF   |                |
| Merlin             |  |  | Yes                      |   |              | 0   | 0   |                           |   |                |
| Gyrfalcon          |  |  | Yes                      |   |              | 0   | 0   |                           |   |                |
| Peregrine Falcon   |  | LE                                     | Yes                      |   |              | 0   | 0   |                           |   |                |
| Sage Grouse        |  | SV                                     |                          |   |              | 2   | 2   | Game<br>Bird              |   |                |
| Spruce Grouse      |  | SUS                                    |                          |   |              | 0   | 0   | Game<br>Bird              |   |                |
| Mountain Quail     |  | SUS                                    |                          |   |              | 0   | 0   | Game<br>Bird              |   |                |
| Sandhill Crane     |  | SV                                     |                          |   |              | 2   | 0   |                           |   |                |
| Upland Sandpiper   |  | SC                                     |                          |   |              | 1   | 1   |                           |   |                |
| Long-billed Curlew |  | SV                                     |                          |   |              | 3   | 2   |                           |   |                |
| Franklin's Gull    |  | SPN                                    |                          |   |              | 1   | 0   |                           |   |                |
| Mew Gull           |  |  |                          | Yes                                       | 2            | 1   | 0   |                           |   |                |

| Common Name               | Oregon<br>Federal<br>Status <sup>1</sup> | Oregon<br>State<br>Status <sup>2</sup> | Functional<br>Specialist | Critical<br>Functional<br>Link<br>Species | # of<br>KEFs | # of<br>Habitats<br>Closely<br>Associated<br>With | # of<br>Habitats in<br>Decline or<br>Threatened | Oregon<br>Game<br>Species | Oregon<br>PIF<br>Priority<br>& Focal | HEP     |
|---------------------------|--|--|--------------------------|---|--------------|---|---|---------------------------|--------------------------------------|---------|
| Black Tern                | Status                                   | Status                                 | Specialist               | Yes                                       | <u>r∈rs</u>  | 1   | 0   | Species                   | Species                              | Species |
| Great Horned Owl          |  |  |                          | Yes                                       |              | 0   | 0   |                           |                                      |         |
| Northern Pygmy-owl        |  | SC                                     | Yes                      | 103                                       |              | 1   | 0   |                           |                                      |         |
| Burrowing Owl             |  | SC                                     | 103                      |   |              | 2   | 2   |                           | PIF                                  |         |
| Great Gray Owl            |  | SV                                     |                          |   |              | 2   | 2   |                           | PIF                                  |         |
| Boreal Owl                |  | SUS                                    | Yes                      |   |              | 0   | 0   |                           | 1 11                                 |         |
| Common Nighthawk          |  | SC                                     | Yes                      |   |              | 0   | 0   |                           |                                      |         |
| Common Poorwill           |  | 00                                     | Yes                      |   |              | 0   | 0   |                           | PIF                                  |         |
| Black Swift               |  | SPN                                    | Yes                      |   |              | 0   | 0   |                           | PIF                                  |         |
| Vaux's Swift              |  |  | Yes                      |   |              | 1   | 0   |                           | PIF                                  |         |
| White-throated Swift      |  |  | Yes                      |   |              | 0   | 0   |                           | PIF                                  |         |
| Black-chinned Hummingbird |  |  |                          | Yes                                       | 1            | 0   | 0   |                           |                                      |         |
| Rufous Hummingbird        |  |  |                          | Yes                                       | 2            | 0   | 0   |                           | PIF                                  |         |
| Lewis's Woodpecker        |  | SC                                     |                          |   |              | 0   | 0   |                           | PIF                                  |         |
| Williamson's Sapsucker    |  | SUS                                    |                          | Yes                                       | 1            | 0   | 0   |                           | PIF                                  |         |
| White-headed Woodpecker   |  | SC                                     |                          |   |              | 1   | 1   |                           | PIF                                  |         |
| Three-toed Woodpecker     |  | SC                                     |                          |   |              | 1   | 1   |                           |                                      |         |
| Black-backed Woodpecker   |  | SC                                     |                          |   |              | 1   | 1   |                           | PIF                                  |         |
| Pileated Woodpecker       |  | SV                                     |                          |   |              | 0   | 0   |                           | PIF                                  |         |
| Olive-sided Flycatcher    |  | SV                                     | Yes                      |   |              | 2   | 0   |                           | PIF                                  |         |
| Western Wood-pewee        |  |  | Yes                      |   |              | 0   | 0   |                           | PIF                                  |         |
| Willow Flycatcher         |  | SV/US                                  |                          |   |              | 0   | 0   |                           | PIF                                  |         |
| Loggerhead Shrike         |  | SV                                     |                          |   |              | 3   | 1   |                           | PIF                                  |         |
| American Crow             |  |  |                          | Yes                                       | 2            | 2   | 0   |                           |                                      |         |
| Horned Lark               | FC                                       | SC                                     |                          | Yes                                       |              | 1   | 1   |                           | PIF                                  |         |
| Bank Swallow              |  | SUS                                    |                          |   |              | 1   | 0   |                           | PIF                                  |         |
| Pygmy Nuthatch            |  | SV                                     |                          |   |              | 1   | 1   |                           |                                      |         |

|                             | Oregon<br>Federal   | Oregon<br>State     | Functional | Critical<br>Functional<br>Link | # of | # of<br>Habitats<br>Closely<br>Associated | # of<br>Habitats in<br>Decline or | Oregon<br>Game | Oregon<br>PIF<br>Priority<br>& Focal | HEP     |
|-----------------------------|---------------------|---------------------|------------|--------------------------------|------|---|-----------------------------------|----------------|--------------------------------------|---------|
| Common Name                 | Status <sup>1</sup> | Status <sup>2</sup> | Specialist | Species                        | KEFs | With                                      | Threatened                        | Species        | Species                              | Species |
| Brown Creeper               |                     |                     | Yes        |                                |      | 0   | 0                                 |                | PIF                                  |         |
| Rock Wren                   |                     |                     | Yes        |                                |      | 0   | 0                                 |                |                                      |         |
| Canyon Wren                 |                     |                     | Yes        |                                |      | 0   | 0                                 |                |                                      |         |
| Winter Wren                 |                     |                     | Yes        |                                |      | 0   | 0                                 |                | PIF                                  |         |
| American Dipper             |                     |                     |            |                                |      | 1   | 0                                 |                | PIF                                  |         |
| Western Bluebird            |                     | SV                  |            |                                |      | 1   | 1                                 |                | PIF                                  |         |
| Yellow-breasted Chat        |                     | SC                  |            |                                |      | 0   | 0                                 |                | PIF                                  |         |
| Spotted Towhee              |                     |                     |            | Yes                            |      | 0   | 0                                 |                |                                      |         |
| Vesper Sparrow              |                     | SC                  |            |                                |      | 3   | 2                                 |                | PIF                                  |         |
| Black-throated Sparrow      |                     | SPN                 |            |                                |      | 0   | 0                                 |                | PIF                                  |         |
| Sage Sparrow                |                     | SC                  |            |                                |      | 1   | 1                                 |                | PIF                                  |         |
| Grasshopper Sparrow         |                     | SV/PN               |            |                                |      | 2   | 1                                 |                | PIF                                  |         |
| Bobolink                    |                     | SV                  |            |                                |      | 1   | 0                                 |                |                                      |         |
| Western Meadowlark          |                     | SC                  |            |                                |      | 3   | 2                                 |                | PIF                                  |         |
| Brown-headed Cowbird        |                     |                     |            | Yes                            | 1    | 0   | 0                                 |                |                                      |         |
| Black Rosy-finch            |                     | SPN                 |            |                                |      | 1   | 0                                 |                |                                      |         |
| House Finch                 |                     |                     |            | Yes                            | 3    | 2   | 0                                 |                |                                      |         |
| Virginia Opossum            |                     |                     |            | Yes                            | 1    | 2   | 0                                 |                |                                      |         |
| Preble's Shrew              |                     |                     | Yes        |                                |      | 0   | 0                                 |                |                                      |         |
| Western Small-footed Myotis |                     | SUS                 |            |                                |      | 4   | 2                                 |                |                                      |         |
| Long-legged Myotis          |                     | SUS                 |            |                                |      | 3   | 1                                 |                |                                      |         |
| Fringed Myotis              |                     | SV                  |            |                                |      | 0   | 0                                 |                |                                      |         |
| Long-eared Myotis           |                     | SUS                 | Yes        |                                |      | 0   | 0                                 |                |                                      |         |
| Silver-haired Bat           |                     | SUS                 |            |                                |      | 2   | 1                                 |                |                                      |         |
| Western Pipistrelle         |                     |                     | Yes        |                                |      | 3   | 2                                 |                |                                      |         |
| Big Brown Bat               |                     |                     |            | Yes                            | 1    | 5   | 1                                 |                |                                      |         |
| Townsend's Big-eared Bat    |                     | SC                  |            |                                |      | 1   | 0                                 |                |                                      |         |

|                                   | Oregon<br>Federal   | Oregon<br>State     | Functional | Critical<br>Functional<br>Link | # of | # of<br>Habitats<br>Closely<br>Associated | # of<br>Habitats in<br>Decline or | Oregon<br>Game | Oregon<br>PIF<br>Priority<br>& Focal | HEP     |
|-----------------------------------|---------------------|---------------------|------------|--------------------------------|------|---|-----------------------------------|----------------|--------------------------------------|---------|
| Common Name                       | Status <sup>1</sup> | Status <sup>2</sup> | Specialist | Species                        | KEFs | With                                      | Threatened                        | Species        | Species                              | Species |
| Pallid Bat                        |                     | SV                  |            |                                |      | 3   | 1                                 |                |                                      |         |
| American Pika                     |                     |                     |            | Yes                            | 1    | 1   | 0                                 |                |                                      |         |
| Pygmy Rabbit                      |                     | SV                  |            |                                |      | 1   | 1                                 |                |                                      |         |
| Nuttall's (Mountain) Cottontail   |                     |                     |            | Yes                            |      | 3   | 2                                 |                |                                      |         |
| Snowshoe Hare                     |                     |                     |            | Yes                            | 1    | 3   | 1                                 |                |                                      |         |
| White-tailed Jackrabbit           |                     | SUS                 |            |                                |      | 1   | 1                                 |                |                                      |         |
| White-tailed Antelope Squirrel    |                     | SUS                 |            |                                |      | 1   | 1                                 |                |                                      |         |
| Golden-mantled Ground<br>Squirrel |                     |                     |            | Yes                            | 2    | 4   | 1                                 |                |                                      |         |
| Eastern Gray Squirrel             |                     |                     |            |                                |      | 1   | 0                                 |                |                                      |         |
| Red Squirrel                      |                     |                     |            | Yes                            | 1    | 2   | 1                                 |                |                                      |         |
| Douglas' Squirrel                 |                     |                     |            |                                |      | 0   | 0                                 |                |                                      |         |
| Northern Flying Squirrel          |                     |                     |            |                                |      | 2   | 0                                 |                |                                      |         |
| Northern Pocket Gopher            |                     |                     |            | Yes                            | 1    | 5   | 3                                 |                |                                      |         |
| American Beaver                   |                     |                     |            | Yes                            | 4    | 2   | 0                                 | Game<br>Mammal |                                      |         |
| Deer Mouse                        |                     |                     |            | Yes                            | 3    | 9   | 3                                 |                |                                      |         |
| Bushy-tailed Woodrat              |                     |                     |            | Yes                            | 1    | 6   | 1                                 |                |                                      |         |
| Montane Vole                      |                     |                     |            | Yes                            | 1    | 3   | 1                                 |                |                                      |         |
| Sagebrush Vole                    |                     |                     |            | Yes                            |      | 1   | 1                                 |                |                                      |         |
| Common Porcupine                  |                     |                     |            | Yes                            |      | 4   | 2                                 |                |                                      |         |
| Kit Fox                           |                     | LT                  |            |                                |      | 1   | 1                                 |                |                                      |         |
| Black Bear                        |                     |                     |            | Yes                            | 6    | 0   | 0                                 | Game<br>Mammal |                                      |         |
| Raccoon                           |                     |                     |            | Yes                            | 2    | 3   | 0                                 | Game<br>Mammal |                                      |         |

| Common Name                     | Oregon<br>Federal<br>Status <sup>1</sup> | Oregon<br>State<br>Status <sup>2</sup> | Functional<br>Specialist | Critical<br>Functional<br>Link<br>Species | # of<br>KEFs | # of<br>Habitats<br>Closely<br>Associated<br>With | # of<br>Habitats in<br>Decline or<br>Threatened | Oregon<br>Game<br>Species | Oregon<br>PIF<br>Priority<br>& Focal<br>Species | HEP<br>Species |
|---------------------------------|--|--|--------------------------|---|--------------|---|---|---------------------------|---|----------------|
| American Marten                 |  | SV                                     |                          | · · · · · · · · · · · · · · · · · · ·     |              | 3   | 1   | Game<br>Mammal            | ·   | ·              |
| Mink                            |  |  |                          | Yes                                       | 1            | 2   | 0   | Game<br>Mammal            |   |                |
| Mountain Lion                   |  |  |                          | Yes                                       |              | 0   | 0   | Game<br>Mammal            |   |                |
| Lynx                            | LT                                       |  | Yes                      |   |              | 2   | 1   |                           |   |                |
| Feral Horse                     |  |  |                          | Yes                                       |              | 0   | 0   |                           |   |                |
| Rocky Mountain Elk              |  |  |                          | Yes                                       | 2            | 0   | 0   | Game<br>Mammal            |   |                |
| Mule Deer                       |  |  |                          |   |              | 0   | 0   | Game<br>Mammal            |   |                |
| White-tailed Deer               |  |  |                          |   |              | 0   | 0   |                           |   |                |
| Pronghorn Antelope              |  |  |                          |   |              | 2   | 2   | Game<br>Mammal            |   |                |
| Mountain Goat                   |  |  |                          |   |              | 1   | 0   | Game<br>Mammal            |   |                |
| Rocky Mountain Bighorn<br>Sheep |  |  | <b>P I I I P</b>         |   |              | 1   | 0   | Game<br>Mammal            |   |                |

<sup>1</sup>Federal Status: C = Candidate; LT = Listed Threatened; LE = Listed Endangered <sup>2</sup> State Status OR: SV = Sensitive-Vulnerable; SC = Sensitive-Critical; SUS = Sensitive-Unclear Status; SPN = Sensitive-Peripheral or Naturally Rare; LE = Listed Endangered; LT = Listed Threatened

# 6.3 Appendix 3: Comprehensive Species Accounts

# 6.3.1 Ruffed Grouse



Ruffed Grouse (Bonasa umbellus). Keith Paul, USFWS, La Grande, Oregon.

# Introduction

The ruffed grouse (RG) is distributed throughout deciduous and coniferous forest of North America but is most abundant in early-successional forests dominated by aspens and poplars (*Populus spp.*) (Rusch et al 2000). The distinctive RG is found singly in woods (Sibley 2000).

The RG is named for a series of black iridescent feathers on the sides of the neck called the ruff, which is erected by males to form an umbel-shaped ring around the neck during courtship displays (Pelren 2003). Both sexes are mottled in rich brown, black, and white (Pelren 2003). Two color morphs occur, with some intermediates (Pelren 2003, Rusch et al. 2000). Gray birds have tails barred with alternating banks of black and gray, whereas red birds have tails banded with black and rust (Pelren 2003, Rusch et al. 2000). Most RG in western Oregon are red, while most in eastern Oregon are gray although both morphs can exist in mixed broods on both sides of the state (Pelren 2003).

The male RG's display consists of a series of accelerating, muffed thumps, produced by beating wings rapidly while standing, that sound like a distant motor starting. This low-pitched "drumming" is often felt rather than heard. Both sexes give clucking notes and higher squeal when alarmed (Sibley 2000).

# Life History, Key Environmental Correlates, and Habitat Requirements Life History

# Diet

RG are omnivorous. Their diet in spring consists primarily of leaves, buds, and flowers of grasses and forbs (Pelren 2003, Csuti et al. 1997, Rusch et al. 2000). Microarthropods increase in the diet during summer, and berries and other fruits such as salal, hawthorn, and blackberry become common in the diet as they ripen (Durbin 1979, Pelren 2003). During the winter RG mainly consume buds, seeds, twigs and catkins of deciduous trees (Pelren 2003, Csuti et al. 1997, Rusch et al. 2000). Aspen are a major winter food in Oregon, but where aspen is limited RG may also feed on alder, willow, birch, dogwood, hawthorn, and others (Pelren 2003). Ferns and other ground-level evergreen plants are also utilized during winter (Durbin 1979). Newly hatched young are feed primarily insects and spiders (Csuti et al. 1997).

# Reproduction

In Oregon, breeding at lower elevations can begin in April, and young are fledged by late August (Csuti et al. 1997). Males exhibit territorial behavior throughout the year, but typically in early March territoriality increases and peaks in late March or April, then declines in May (Johnsgard 1983). During this period, male RG select a log, which is used for visual strutting displays and drumming (Pelren 2003). A single drumming log is often used throughout the life of a RG, and many have been used by numerous successive generations (Pelren 2003). Visual displays may include upright strutting, a "bowing" movement, and a rush sequence (Hjorth 1970). Sullivan (1992) described an observation of a display in the Wallowa Mountains as "rattlesnake" behavior due to the rattle-like sound of the tail following the rush sequence (Pelren 2003).

RG are polygamous. After copulation, the female seeks a nest site (Pelren 2003), typically at the base of a tree, stump, or boulder (Rusch et al. 2000). Nests can also be found in deadfalls and brushpiles, in the base of hollowed, partially opened stump, or at the base of multiple-stem shrubs; sometimes nest may be by itself without any object nearby (Johnsgard and Maxson 1989, Rusch et al. 2000). RG prefer nest sites in hardwood stands and stands that are fairly open at ground level (Johnsgard and Maxson 1989). Nests are rarely found in dense vegetation. Some nests are found in wet and brushy habitat (Maxson 1977, Rusch et al. 2000). Nests are shallow depressions lined with feathers (Pelren 2003).

Eggs are laid at a rate of two per three days with an average clutch size of 11. Incubation begins after the last egg is laid and usually lasts 23-24 days. Chicks usually hatch in early to mid-June, and gain flight in approximately two weeks. During the summer RG, and particularly broods, frequent habitat with dense invertebrate populations, such as logging roads or other disturbed locations with herbaceous growth (Pelren 2003).

# Breeding Territory/Home Range

On average, male RG defend a territory of 10-30 acres in the breeding season (Csuti et al. 1997). Available literature shows that home range of both female and male RG vary significantly by region and by habitat type. Females tend to have a smaller home range when they have eggs or chicks. Survivorship

Average annual survival rates of adult males rangewide is about 34% but varies by age class, region, habitat, and phase of population cycle (Rusch et al. 2000). A study conducted in the Appalachians by Haulton (1999), showed that survival was lowest in the first week after hatching with a high incidence of total brood loss (38%). Survival was 13.5% five weeks after hatching and 7% ten weeks after hatching.

# Mortality

RG are rarely found dead from exposure, disease, or starvation (Rusch et al. 2000). Predation, including hunting by humans, is the largest source of mortality (Rusch et al. 2000). In Wisconsin, out of 563 radio-tagged grouse, 29.8% were killed by hunters, 46.2% were killed by hawks and owls, and 20.4% were killed by small mammals (Rusch et al. 2000).

# Habitat Requirements

RG are closely associated with dense deciduous or deciduous/evergreen forest, represented primarily by alder-dominated stands in western Oregon and stands containing alders, quaking aspens, hawthorns, and other small trees and shrubs in eastern Oregon (Durbin 1979, Pelren 2003). In the relatively dry habitat of the Blue and Wallowa Mountains, RG frequently congregate along stream

corridors and drainages that afford dense vegetation and a diversity of berries, catkins and other food sources (Pelren 2003).

Spring habitat for males include their "drumming" log or elevated surface, frequently located in mid-successional deciduous stands, often with conifer and dense understory components (Johnsgard 1983, Pelren 2003).

Nesting habitat is often found in mid-aged deciduous or mixed deciduous-conifer habitat (Johnsgard 1983).

# **Population and Distribution**

#### Distribution

In the western United States, the RG is a resident of the coastal and Cascade mountains of western Washington, Oregon, and northwest California, and the Rocky Mountains of eastern Washington and Oregon, northern Idaho, western Montana, and Wyoming, and northeast Utah (Pelren 2003). There are small populations in northeast Nevada and western North Dakota and South Dakota (Pelren 2003).

In Oregon, RG are a common resident throughout most forested regions of the state (Durbin 1979). *Bonasa umbellus affinis* occupies most forests at low to moderate elevations east of the Cascade crest (Browning 2002, Pelren 2003), primarily the east slope of the Cascades and the Blue Mountains, but also forested extensions into the lowlands (Pelren 2003). The RG is not known to inhabit the riparian or aspen stands of southeast Oregon desert regions (Pelren 2003).

### **Population**

Historic

There is no historic population data for RG.

#### **Current Population and Status**

The population status in Oregon appears favorable (Pelren 2003) and the range remains consistent with that noted by Gabrielson and Jewett (1940). Population density data is unavailable for Oregon. Oregon Department of Fish and Wildlife (ODFW) hunter surveys indicated harvest from 1979-1996 range from an estimated 23,983 in 1985 to 74,290 in 1992 (Pelren 2003). Intensive hunter harvest data in Wallowa County suggest relatively stable populations (Pelren 2003). Populations in some states exhibit 10-year cycles of alternating abundance and relative scarcity (Johnsgard 1983); insufficient data exist on cyclic fluctuations in Oregon (Pelren 2003).

### **Factors Affecting Population Status**

Timber harvest can actually help improve RG habitat by creating a mosaic of young timber stands favorable for the species (Pelren 2003). In the relatively dry Blue and Wallowa Mountains, streamside buffer zones facilitate dense stands of hawthorn and other food-producing shrubs ideals for the species (Pelren 2003). Currently, the outlook for RG in Oregon is positive (Pelren 2003).

#### References

Browning, M. R. 2002. Taxonomic comments on selected species of birds from the Pacific Northwest. Oregon Birds 28: 69-82.

Csuti, B., A. J. Kimerling, T. A. O'Neil, M. M. Shaughnessy, E. p. Gaines, and M. M. P. Huso. 1997. Atlas of Oregon Wildlife: Distribution, Habitat, and Natural History. Oregon State University Press. Corvallis, OR.

Durbin, K. 1979. The forest drummer: a look at the Ruffed Grouse in Oregon. Oregon Wildlife 3-7.

- Gabrielson, I. N., and S. G. Jewett. 1940. Birds of Oregon. Oregon State College, Corvallis. (Reprinted in 1970 as Birds of the Pacific Northwest by Dover Publishing, New York).
- Haulton, G. S. 1999. Ruffed Grouse natality, chick survival, and brood micro-habitat selection in the southern Appalachians. M. S. thesis, Virginia Tech., Blacksburg.

### DRAFT DRAFT DRAFT DRAFT DRAFT DRAFT DRAFT

- Hjorth, I. 1970. Reproductive behavior in the Tetraonidae with special reference to males. Viltrevy 7: 183-596.
- Johnsgard, P. A. 1983. The grouse of the world. University of Nebraska Press, Lincoln.
- Johnsgard, P. A., and S. J. Maxson. 1989. Nesting. Pp. 130-137 *in* Ruffed Grouse (S. Atwater and J. Schnell, eds.). Stackpole Books, Harrisburg, PA.
- Maxson, S. J. 1977. Activity patterns of female Ruffed Grouse during the breeding season. Wilson Bulletin 89: 439-455.
- Pelren, E. C. 2003. Ruffed Grouse. Pp. 176-177 *in* Birds of Oregon: A General Reference. D.B. Marshall, M.G. Hunter, and A.L. Contreras, Eds. Oregon State University Press, Corvallis, OR.
- Rusch, D. H., S. Destefano, M. C. Reynolds, and D. Lauten. 2000. Ruffed Grouse (*Bonasa umbellus*). In The Birds of North America, No. 515 (A. Poole and F. Gill, eds.). The Birds of North America, Inc., Philadelphia, PA.
- Sibley, D. A. 2000. National Audubon Society: The Sibley Guide to Birds. Chanticleer Press, Inc., New York.

Sullivan, P. T. 1992. "Rattlesnake" behavior. Oregon Birds 18: 56.

# 6.3.2 Blue Grouse

#### Blue Grouse (Dendragapus obscurus) Keith Paul, USFWS

### Introduction

The blue grouse is found singly in mature pine or fir forests, generally in open woods or clearings. It is larger and more wary than the spruce grouse (*Falcipennis Canadensis*). The two populations of grouse integrate broadly where ranges meet.

The blue grouse is the largest of Oregon's three forest grouse. This grouse is known for its distinctive hooting call emitted by courting males in the spring and its extravagant courtship display. The hooting is created by air expelled from large yellow air sacs located on the sides of their throat (ODFW 2004).

Blue grouse can attain high population densities and are still distributed throughout most of their historic range. Occupation of relatively inaccessible montane forests during much of the year contributes to a healthy current status in most areas (Zwicklel 1992).

# Description, Life History, and Habitat Requirements Description

The blue grouse is a heavy-bodied grouse with moderately long, rounded wings and a moderately long unspecialized tail (Zwickel 1992). In the Pacific range, the male averages darker overall, tail is slightly rounded or wedge-shaped, and tail feathers are round tipped with narrow, light gray tips. In display, Pacific range males show warty, bright yellow air sacs on their neck with a less extensive white-feathered border (Sibley 2000). Males are predominantly dull gray, while females are mottled brown (Pelren 2003).

#### Life History

#### Diet

During the summer, blue grouse eat the leaves and flowers of herbs, leaves, flowers, and berries of shrubs, conifer needles and invertebrates (Zwickel 1992, Csuti 1997, Pelren 2003). Arthropods compose virtually 100% of the diet of the precocial chicks, but the young birds also begin to eat vegetation in late summer and fall (Pelren 2003). In early fall in eastern Oregon, blue grouse diet increasingly include conifer seeds, western larch needles and the berries of deciduous shrubs (Pelren 2003). Mike Denny reported that huckleberries are a common food source July-September in the Blue Mountains (Pelren 2003). Crawford et al. (1986a) found early fall diets of blue grouse in northeastern Oregon were composed of over 50 plant and animal species, but primarily contained short-horned grasshoppers, prickly lettuce, yellow salsify, wild buckwheat, and snowberry (Pelren 2003). During the winter months blue grouse generally rely heavily on needles, seeds, and buds of conifers, including firs, pine, hemlock, and larch (Csuti 1997, Zwickel 1992, Pelren 2003). In eastern Oregon, needles from Douglas-fir and needles and buds from ponderosa pine composed the majority of the diet during the winter (Pelren 2003).

#### Reproduction

Blue grouse typically begin breeding in April, and young are fledged by September (Csuti et al. 1997). In eastern Oregon, male breeding behavior usually increases in March and peaks in April (Pelren 2003). Blue grouse are polygamous and will usually mate with several females. After copulation, females move to isolated locations to nest (Pelren 2003). The average number of eggs per clutch in northeast Oregon was 7.7, which represents the largest mean clutch size for any blue grouse population for which such data exists (Pelren and Crawford 1999). Egg laying occurs at the approximate rate of one egg every 1.5 days and when all eggs have been laid incubation begins and hatching occurs approximately 26 days later (Zwickel 1992). Hatch dates in northeast Oregon range from May 1 to July 8 (Crawford et al. 1986b), while mean hatch date was May 31 (Pelren and Crawford 1999). Chicks are precocial and gain rudimentary flight in approximately two weeks (Pelren 2003).

Females choose the nest site and the nest is almost always outside male territories (Zwickel 1992), perhaps to avoid repeated courtship advances. Nests are rarely within about 164 ft (50 m) of one another, suggesting spacing (Zwickel 1992). The nest is a scrape filled with grass and leaves, built in cover at the forest edge, and usually near water (Csuti et al. 1997). Pelren and Crawford (1999) observed the greatest nesting success among nests beneath logs (Pelren 2003).

# Breeding Territory/Home Range

As cited in Zwickel (1992) in spring/summer, average size and range in size of territories of adult males: southeast Alberta averaged 1.48 ac (0.6 ha) (Boag1966); Montana averaged 1.98 ac (0.8 ha) (Martinka 1972); Colorado averaged 3.71 ac (1.5 ha) (Hoffman 1981); and coastal British Columbia averaged 5.19 ac (2.1 ha) (McNicholl 1978). Female home range size varies widely and seasonally among females (Bendell and Elliot 1967, Zwickel 1992).

#### Survivorship

The first year survival of blue grouse is low (Zwickel 1992). As few as 10% of the previous year's hatchlings are recruited; the highest rate of mortality is in the first two weeks of life (Zwickel and Bendell 1967). Maximum known longevity for adult male BG is  $\geq$  14 years, and for females  $\geq$  11 years (Zwickel et al. 1989).

# Mortality

Most nest failures result from predation (Zwickel et al. 1988). Nest predation is carried out by both mammals and birds. Known adult predators include northern goshawk (*Accipiter gentiles*), red-tailed hawk (*Buteo jamaicensis*), prairie falcon (*Falco mexicanus*), great-horned owl (*Bubo virginianus*), and Canada lynx (*Lynx Canadensis*). Other birds and mammals are likely predators also.

# Habitat Requirements

#### Breeding/Foraging

Blue grouse may occur in shrub/steppe and grassland communities out to 1.2+ mi (2+ km) from the forest edge; in or along edge of virtually all montane forest communities with relatively open tree canopies; and in alpine/subalpine ecotones (Zwickel 1992). They also use regenerating clearcuts and riparian habitats with dense deciduous cover (Pelren 2003). From south to north, they may occupy some of the hottest and most xeric to some of the coldest (but dry) montane habitats in North America (Zwickel 1992).

Nesting habitat ranges from nearly bare ground with no overhead cover to dense vegetation beneath full forest canopies (Zwickel 1992, Pelren and Crawford 1999, Pelren 2003). Individuals in northeast Oregon were found predominantly on the ground during summer (Popper et al 1996, Pelren 2003).

# Migration

The distance between winter and spring range varies from none to several miles (kilometers) (Pelren 2003). While most upland game birds migrate down from higher elevations in the winter, blue grouse actually migrate up in elevation in the winter (ODFW 2004). An adult female in the Wallowa Mountains moved 7.5 mi (12 km) between winter and spring range (Pelren 1996, 2003). Elevational movements between winter and spring range have been documented in numerous studies (Zwickel 1992), and likely occur in response to spatially separated spring and winter habitats in some areas (Pelren 2003).

# Wintering/Foraging

Winter range includes conifer forests from sea level to subalpine elevations (Pelren 2003). In eastern Oregon this species occurs principally in association with forests dominated by ponderosa pines (Pelren 1996, 2003). Commonly uses subalpine fir and witches brooms in dwarf-mistletoe-infested Douglas-firs for thermal protection while roosting in winter (Pelren 1996, 2003). Individuals may remain in the same tree continuously for several weeks. Both sexes and age groups in northeast Oregon selected open park-like stands of mature ponderosa pine and Douglas-fir rather than more heavily forested stands

(Pelren 1996, 2003). Blue grouse occasionally roost beneath the surface of snow in winter; this aids in Thermoregulation and/or predator-avoidance, and likely occurs in Oregon where snow depths are adequate (Pelren 2003).

# Population and Distribution

# Distribution

The blue grouse is a local short-distance migrant throughout the coniferous forests of the North American Cordillera (Zwickel 1992, Pelren 2003). Blue grouse are residents of the southeastern corner of the Northwest Territories, south Yukon, British Columbia, western Alberta, and the islands of Alaska's southeastern panhandle. The range extends south through the Coast Range, Cascades, and Olympic Mountains in Washington, the contiguous mountains of western and northeastern Oregon, and the Sierra Nevada mountains of Idaho, Montana, Wyoming, Utah, and Colorado, with fragmented populations in Arizona and New Mexico (Pelren 2003).

In Oregon, *Dendragapus obscurus fuliginosus* is a fairly common resident in coniferous forests from the Cascade crest to the coast, with broad areas of absence around low-elevation urban and unforested valley areas (Pelren 2003). *D. o. sierrae* is limited primarily to the east slope of the Cascades (Pelren 2003). *D. o. pallidus* occupies coniferous forests of the Blue and Wallowa Mountains (Johnsgard 1983b, Pelren 2003).

# Population

# Historic

Blue grouse still occupy most of their original range, though historical accounts suggest densities in some areas were greater than now (Zwickel 2003). There is has been a decrease in suitable habitat due to agricultural conversion.

# Population

# Historic

There is no historic population data for blue grouse.

#### Current Population and Status

According to Zwickel (1992), densities of adult male blue grouse in eastern Oregon and other interior populations have ranged from 5-50/mi<sup>2</sup> (2-19/km<sup>2</sup>). Oregon Department of Fish and Wildlife (ODFW) has been performing telemetry studies since the 1980's to better understand blue grouse populations and habitat needs (Pelren 2003). In eastern Oregon, harvest data from the late 1970's to the mid-1990's, indicate that the approximate number of hunters declined from 10,000 to 5,000, while the number of blue grouse harvested declined from 25,000 to under 15,000 (Pelren 2003). Oregon upland game bird harvest data (1993-2002) is shown below (Table 1). Despite intensive study of blue grouse over the last 40 years, ability to predict population levels and trends remain poor (Zwickel 1992).

| Tuble 1. Source ODT W Optime Sume Bite Hiervest 1995 2002. |             |      |             |  |  |  |  |  |  |  |
|--|-------------|------|-------------|--|--|--|--|--|--|--|
| Year   | Blue Grouse | Year | Blue Grouse |  |  |  |  |  |  |  |
| 1993   | 15,734      | 1998 | 28,664      |  |  |  |  |  |  |  |
| 1994   | 20,380      | 1999 | 38,405      |  |  |  |  |  |  |  |
| 1995 <sup>1</sup>  | 22,895      | 2000 | 31,775      |  |  |  |  |  |  |  |
| 1996   | 33,120      | 2001 | 42,429      |  |  |  |  |  |  |  |
| 1997 <sup>1</sup>  | 33,382      | 2002 | 42,301      |  |  |  |  |  |  |  |

### Table 1. Source - ODFW Upland Game Bird Harvest 1993-2002.

<sup>1</sup> Concern for integrity of data collected in 1997. 1995 survey conducted by OSU.

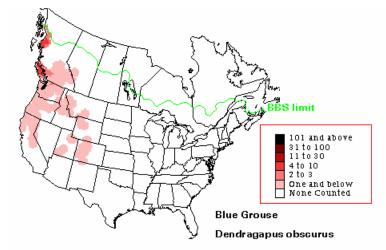


Figure 1. Blue Grouse breeding distribution from BBS data (1982-1996) (Sauer et al. 2001)

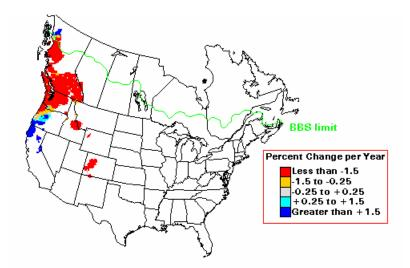


Figure 2. Blue Grouse trend from BBS data (1966-1996) (Sauer et al. 1996)

#### Factors Affecting Population Status

Local extirpations have occurred in areas taken over by agriculture and cities. Rugged mountainous habitat has helped to protect blue grouse, so the long-term outlook for many populations is good. However, logging, grazing of domestic livestock and urbanization remain threats (Zwickel 1992).

#### References

- Bendell, J. F. and P. W. Elliott. 1967. Behavior and the regulation of numbers in Blue Grouse. Canadian Wildlife Service Report Series, No. 4.
- Boag, D. A. 1996. Population attributes of Blue Grouse in southwestern Alberta. Canadian Journal of Zoology 44: 799-814.
- Crawford, J. A., W. V. Van Dyke, S. M. Meyers, and T. F. Haensley. 1986a. Fall diet of Blue Grouse in Oregon. Great Basin Nat. 46: 745-748.
- Crawford, J. A., W. V. Van Dyke, V. Coggins, and M. St. Louis. 1986b. Hatching chronology of Blue Grouse in northeastern Oregon. Great Basin Nat. 46:745-748.
- Csuti, B., A. J. Kimerling, T. A. O'Neil, M. M. Shaughnessy, E. p. Gaines, and M. M. P. Huso. 1997. Atlas of Oregon Wildlife: Distribution, Habitat, and Natural History. Oregon State University Press. Corvallis, OR.

- Hoffman, R. W. 1981. Population dynamics and habitat relationships of Blue Grouse. Federal Aid in Wildlife Restoration Report W-37-R-34, Colorado Division of Wildlife.
- Martinka, R. R. 1972. Structural characteristics of Blue Grouse territories in southwestern Montana. Journal of Wildlife Management 36: 498-510.
- McNicholl, M. K. 1978. Behavior and social organization in a population of Blue Grouse on Vancouver Island. Ph.D. thesis, University of Alberta., Edmonton.
- Oregon Department of Fish and Wildlife. 2002. Oregon Upland Game Bird Harvest 1993-2002. Website: <u>http://www.dfw.state.or.us/ODFWhtml/InfoCntrWild/upland\_harvest\_summary\_1993\_2002.pdf</u>. Accessed 4/23/04.
- Oregon Department of Fish and Wildlife (ODFW). 2004. Oregon Department of Fish and Wildlife online website -http://www.dfw.state.or.us/south\_willamette/upland\_alt.html#Blue. Accessed 3-16-04.
- Pelren, E. C. 1996. Blue Grouse winter ecology in northeastern Oregon. Ph.D. dissertation, Oregon State University, Corvallis.
- Pelren, E. C. 2003. Blue Grouse. Pp. 181-183 *in* Birds of Oregon: A General Reference. D.B. Marshall, M.G. Hunter, and A.L. Contreras, Eds. Oregon State University Press, Corvallis, OR.
- Pelren, E. C. and J. A. Crawford. 1999. Blue Grouse nesting parameters and habitat associations in northeastern Oregon. Great Basin Nat. 59: 368-373.
- Popper, K. J., E. C. Pelren, and J. A. Crawford. 1996. Summer of nocturnal roost sites of Blue Grouse in Oregon. Great Basin Nat. 56: 177-179.
- Sauer, J. R., J. E. Hines, and J. Fallon. 2003. *The North American Breeding Bird Survey, Results and Analysis 1966 - 2002. Version 2003.1,* USGS Patuxent Wildlife Research Center, *Laurel, MD. http://www.mbr-pwrc.usgs.gov/bbs/bbs.html*
- Sibley, D. A. 2000. National Audubon Society: The Sibley Guide to Birds. Chanticleer Press, Inc., New York.
- Zwickel, F. C. 1992. Blue Grouse (*Dendragapus obscurus*). *In* The Birds of North America, No. 15 (A. Poole and F. Gill, eds.). The Birds of North America, Inc., Philadelphia, PA.
- Zwickel, F. C., D. A. Boag, and J. F. Bendell. 1989. Longevity in Blue Grouse. North American Bird Bander 14: 1-4.
- Zwickel, F. C., R. A. Lewis, and D. T. McKinnon. 1988. Nesting parameters in a high density, declining population of Blue Grouse. Canadian Journal of Zoology 66: 1736-1741.

# 6.3.3 White-headed Woodpecker

White-headed Woodpecker (*Picoides albolarvatus*). Paul Ashley and Stacey Stovall. 2004. Southeast Washington Subbasin Planning Ecoregion Wildlife Assessment.

# Introduction

The white-headed woodpecker (*Picoides albolarvatus*) is a year round resident in the Ponderosa pine (*Pinus ponderosa*) forests found at the lower elevations (generally below 950m). White-headed woodpeckers are particularly vulnerable due to their highly specialized winter diet of ponderosa pine seeds and the lack of alternate, large cone producing, pine species.

Nesting and foraging requirements are the two critical habitat attributes limiting the population growth of this species of woodpecker. Both of these limiting factors are very closely linked to the habitat attributes contained within mature open stands of Ponderosa pine. Past land use practices, including logging and fire suppression, have resulted in significant changes to the forest structure within the Ponderosa pine ecosystem.

# White-headed Woodpecker Life History, Key Environmental Correlates, and Habitat Requirements Life History

# Diet

White-headed woodpeckers feed primarily on the seeds of large Ponderosa pines. This is makes the white-headed woodpecker quite different from other species of woodpeckers who feed primarily on wood boring insects (Blood 1997; Cannings 1987 and 1995). The existence of only one suitable large pine (ponderosa pine) is likely the key limiting factor to the white-headed woodpecker's distribution and abundance.

Other food sources include insects (on the ground as well as hawking), mullein seeds and suet feeders (Blood 1997; Joe *et al.* 1995). These secondary food sources are used throughout the spring and summer. By late summer, white-headed woodpeckers shift to their exclusive winter diet of ponderosa pine seeds.

# Reproduction

White-headed woodpeckers are monogamous and may remain associated with their mate throughout the year. They build their nests in old trees, snags or fallen logs but always in dead wood. Every year the pair bond constructs a new nest. This may take three to four weeks. The nests are, on average 3m off the ground. The old nests are used for overnight roosting by the birds.

The woodpeckers fledge about 3-5 birds every year. During the breeding season (May to July) the male roosts in the cavity with the young until they are fledged. The incubation period usually lasts for 14 days and the young leave the nest after about 26 days. White-headed woodpeckers have one brood per breeding season and there is no replacement brood if the first brood is lost.

The woodpeckers are not very territorial except during the breeding season. They are not especially social birds outside of family groups and pair bonds and generally do not have very dense populations (about 1 pair bond per 8 ha).

# Nesting

Generally large ponderosa pine snags consisting of hard outer wood with soft heartwood are preferred by nesting white-headed woodpeckers. In British Columbia 80 percent of reported nests have been in ponderosa pine snags, while the remaining 20 percent have been recorded in Douglas-fir snags. Excavation activities have also been recorded in Trembling Aspen, live Ponderosa pine trees and fence posts (Cannings *et al.* 1987).

In general, nesting locations in the South Okanagan, British Columbia have ranged between 450 - 600m (Blood 1997), with large diameter snags being the preferred nesting tree. Their nesting cavities range from 2.4 to 9 m above ground, with the average being about 5m. New nests are excavated each year and only rarely are previous cavities re-used (Garrett *et al.* 1996).

#### Migration

The white-headed woodpecker is a non-migratory bird. Habitat Requirements Breeding

White-headed woodpeckers live in montane, coniferous forests from British Columbia to California and seem to prefer a forest with a relatively open canopy (50-70 percent cover) and an availability of snags (a partially collapsed, dead tree) and stumps for nesting. The birds prefer to build nests in trees with large diameters with preference increasing with diameter. The understory vegetation is usually very sparse within the preferred habitat and local populations are abundant in burned or cut forest where residual large diameter live and dead trees are present.

Highest abundances of white-headed woodpeckers occur in old-growth stands, particularly ones with a mix of two or more pine species. They are uncommon or absent in monospecific ponderosa pine forests and stands dominated by small-coned or closed-cone conifers (e.g., lodgepole pine or knobcone pine).

Where food availability is at a maximum such as in the Sierra Nevadas, breeding territories may be as low as 10ha (Milne and Hejl 1989). Breeding territories in Oregon are 104 ha in continuous forest and 321 ha in fragmented forests (Dixon 1995b). In general, open Ponderosa pine stands with canopy closures between 30 - 50 percent are preferred. The openness however, is not as important as the presence of mature or veteran cone producing pines within a stand (Milne and Hejl 1989). In the South Okanagan, British Columbia, Ponderosa pine stands in age classes 8 -9 are considered optimal for white-headed woodpeckers (Haney 1997). Milne and Hejl (1989) found 68 percent of nest trees to be on southern aspects, this may be true in the South Okanagan as well, especially, towards the upper elevational limits of Ponderosa pine (800 - 1000m).

White-headed Woodpecker Population and Distribution Population Historic No data are available.

**Current** No data are available.

**Distribution Historic** No data are available.

#### Current

These woodpeckers live in montane, coniferous forests from southern British Columbia in Canada, to eastern Washington, southern California and Nevada and Northern Idaho in the United States. The exact population of the white-headed woodpecker is unknown but there are thought to be less than 100 of the birds in British Columbia. See <u>Figure 100</u>, <u>Figure 101</u>, and <u>Figure 102</u> for current distribution.

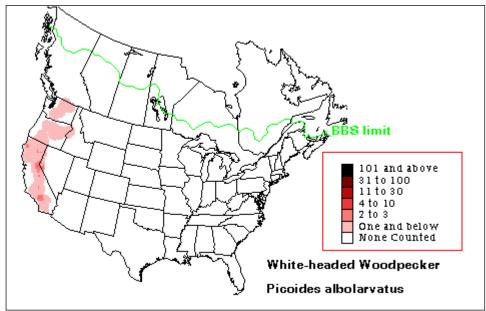


Figure 29. White-headed woodpecker year-round range (Sauer et al. 2003).

Woodpecker abundance appears to decrease north of California. They are uncommon in Washington and Idaho and rare in British Columbia. However, they are still common in most of their original range in the Sierra Nevada and mountains of southern California. The birds are non-migratory but do wander out of their range sometimes in search of food.

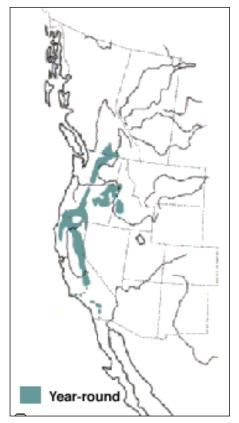


Figure 30 White-headed woodpecker breeding distribution (from BBS data) (Sauer et al. 2003).

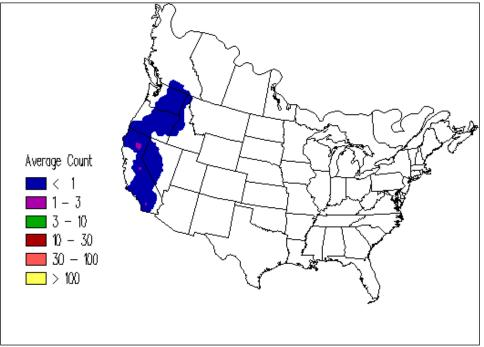
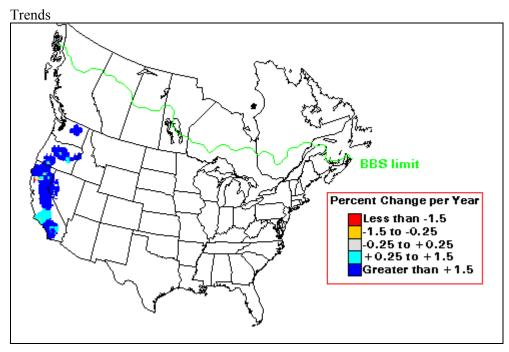
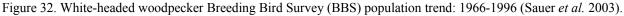


Figure 31. White-headed woodpecker winter distribution (from CBC data) (Sauer et al. 2003).

# White-headed Woodpecker Status and Abundance Trends Status

Although populations appear to be stable at present, this species is of moderate conservation importance because of its relatively small and patchy year-round range and its dependence on mature, montane coniferous forests in the West. Knowledge of this woodpecker's tolerance of forest fragmentation and silvicultural practices will be important in conserving future populations.





**Factors Affecting White-headed Woodpecker Population Status** 

#### **Key Factors Inhibiting Populations and Ecological Processes** Logging

Logging has removed much of the old cone producing pines throughout the South Okanagan. Approximately 27, 500 ha of ponderosa pine forest remain in the South Okanagan and 34.5 percent of this is classed as old growth forest (Ministry of Environment Lands and Parks 1998). This is a significant reduction from the estimated 75 percent in the mid 1800s (Cannings 2000). The 34.5 percent old growth estimate may in fact be even less since some of the forest cover information is incomplete and needs to be ground truthed to verify the age classes present. The impact from the decrease in old cone producing ponderosa pines is even more exaggerated in the South Okanagan because there are no alternate pine species for the white-headed woodpecker to utilize. This is especially true over the winter when other major food sources such as insects are not available. Suitable snags (DBH>60cm) are in short supply in the South Okanagan.

#### Fire Suppression

Fire suppression has altered the stand structure in many of the forests in the South Okanagan. Lack of fire has allowed dense stands of immature ponderosa pine as well as the more shade tolerant Douglas-fir to establish. This has led to increased fuel loads resulting in more severe stand replacing fires where both the mature cone producing trees and the large suitable snags are destroyed. These dense stands of immature trees has also led to increased competition for nutrients as well as a slow change from a Ponderosa pine climax forest to a Douglas-fir dominated climax forest.

#### Predation

There are a few threats to white-headed woodpeckers such as predation and the destruction of its habitat. Chipmunks are known to prey on the eggs and nestlings of white-headed woodpeckers. There is also predation by the great horned owl on adult white-headed woodpeckers. However, predation does not appreciably affect the woodpecker population.

#### References

- Blair G.S., and G. Servheen. 1993. Species Conservation Plan for the White-headed Woodpecker (Picoides albolarvatus). US Dept. Agric. For. Serv. (R-1) and Idaho Dept. of Fish and Game.
- Blood D.A. 1997. White-headed Woodpecker. Wildlife at Risk in British Columbia, Brochure. Province of British Columbia, Ministry of Environment, Lands and Parks.
- Campbell R.W., A.K. Dawe, I. McTaggart-Cowan, J. Cooper, G. Kaiser, M.C. Mcnall and G.E. John Smith. 1997a. Birds of British Columbia, Volume 2 of 4, Non-passerines, Diurnal Birds of Prey Through Woodpeckers. UBC Press with Environment Canada (Canadian Wildlife Service) and British Columbia Ministry of Environment, Lands and Parks. University of British Columbia, Vancouver, BC. 635pp.
- Cannings, R. J. 1992. Status Report on the White-headed Woodpecker Picoides Albolarvatus.
- Cannings, R. J. 1995. Status of the White-headed Woodpecker in British Columbia. Wildlife Branch, Ministry of Environment, Lands and Parks, Victoria, BC. Wildlife Bulletin No. B-80. 8pp.
- Cannings, R. J. 2000. Update COSEWIC Status Report on White-headed woodpecker (Picoides albolarvatus). 18pp.
- Curtis, J. D. 1948. Animals that Eat Ponderosa pine Seed. Journal of Wildlife Management (12) 327-328.
- Dixon. R.D. 1995a. Density, Nest-site and Roost-site Characteristics, Home-range, Habitat-use and Behaviour of White-headed Woodpeckers: Deschutes and Winema National Forests, Oregon. Oregon Dept. Fish and Wildl. Nongame Report. 93-3-01.
- Dixon, R. D. 1995b. Ecology of White-headed Woodpeckers in the Central Oregon Cascades. Masters Thesis, Univ. of Idaho, Moscow, ID. In Garrett. K. L., M.G. Raphael and R.D. Dixon. 1996.
  White-headed Woodpecker (Picoides albolarvatus). In The Birds of North America No. 252 (A. Poole and F. Gills, eds.) The Birds of North America Inc., Philadelphia, PA.
- Frederick G. P. and T.L. Moore. 1991. Distribution and Habitat of White-headed Woodpecker (Picoides albolarvatus) in West Central Idaho. Cons. Data Centre, Idaho Dept. of Fish and Game, Boise, ID. In Ramsay L. 1997. White-headed Woodpecker Survey in the South Okanagan, BC (1996 and

1997). Report to Ministry of Environment Lands and Parks, Wildlife Branch, Penticton, BC. 23pp.

Garrett. L. K., M. G. Raphael and R.D. Dixon. 1996. White-headed woodpecker (Picoides albolarvatus). In The Birds of North America No. 252 (A. Poole and F. Gill eds.). The Academy of Natural Sciences, Philadelphia, PA and the American Ornithologists Union, Washington D.C. 23pp.

Grinell, J. 1902. The Southern White-headed Woodpecker. Condor (4) 89-90.

- Haney A. 1998. White Headed Woodpecker (Picoides albolarvatus) Habitat Capability and Suitability Values, Modeling Guide. Draft Habitat Model for White-headed woodpecker for Ministry of Environment, Lands and Parks.
- Jaeger, E.C. 1947. White-headed Woodpecker Spends Winter at Palm Springs, California.Condor (49) 244-245.
- Joy. J., R. Driessche and S. McConnell. 1995. 1995 White-headed Woodpecker Population and Habitat Inventory in the South Okanagan. Report For the BC Ministry of Environment, Lands and Parks. 21pp.
- Ligon J. D. 1973. Foraging Behaviour of the White-headed Woodpecker in Idaho. Auk 90: 862 869.
- Mannan, R.W. and E.C. Meslow. 1984. Bird Populations and Vegetation Characteristics in Managed and Old-growth Forests, Northeastern Oregon. Journal of Wildlife Management (48) 1219-1238.
- Milne, K. A. and S. J. Hejl. 1989. Nest Site Characteristics of White-headed Woodpeckers. J. Wildl. Manage. 53 (1) pp 50 - 55.
- Ramsay, L. 1997. White-headed Woodpecker Survey in the South Okanagan, BC (1996 and 1997). Report to Ministry of Environment, Lands and Parks, Wildlife Branch, Penticton, BC. 23pp.

Raphael, M. G., M.L. Morrison and M.P. Yoder-Williams. 1987. Breeding Bird Populations During 25 Years of Postfire Succession in the Sierra Nevada. Condor (89) 614-626.

- Robinson, G. 1957. Observations of Pair Relations of White-headed Woodpeckers in Winter. Condor (59) 339-340.
- Sauer, J. R., J. E. Hines, and J. Fallon. 2003. The North American Breeding Bird Survey, Results and Analysis 1966 - 2002. Version 2003.1, USGS Patuxent Wildlife Research Center, Laurel, MD.
- Yom-Tov, Y. and A. Ar. 1993. Incubation and Fledgling Durations of Woodpeckers. Condor (95) 282-287.

# 6.3.4 Sage Grouse

Sage Grouse (Centrocercus urophasianus) Keith Paul, USFWS



Sage Grouse, BLM et al. 2000.

#### Introduction

The sage grouse is North America's largest grouse, a characteristic feature of habitats dominated by big sagebrush (*Artemisia tridentate*) in Western North America (Schroeder et al. 1999). The first written accounts of this species were based on observations by the Lewis and Clark expedition in 1805, when the species was widespread in the West (Schroeder et al. 1999). Sage grouse were an important game species for Native Americans and European settlers and continue to be valued for hunting and food (Storch 2000). Because of the stunning display of sage grouse on their strutting grounds, they have become popular with naturalists and bird watchers.

Due to loss, fragmentation, and degradation of greater sage grouse habitat and large reductions of their population, seven petitions have been submitted to the U.S. Fish and Wildlife Service (Service) requesting listing of distinct populations and the entire species, collectively. The Service determined that there was not significant information available to classify the greater sage grouse into two distinct population segments (the western and eastern subspecies of sage grouse). In a recent news release dated April 15, 2004, the Service announced its completion of evaluating three petitions to list the greater sage grouse rangewide as either threatened or endangered. The Service has determined that the petitions and other available information provide substantial biological information indicating that further review of the status of the species is warranted. This status review will determine whether the greater sage grouse warrants listing as a threatened or endangered species.

Concern about long-term declines in sage grouse populations has prompted western State wildlife agencies and Federal agencies such as the Bureau of Land Management (BLM), U.S. Forest Service, and the Service to engage in a variety of cooperative efforts aimed at conserving and managing sagebrush habitat for the benefit of sage grouse and other sagebrush-dependent species.

# Description, Life History, and Habitat Requirements Description

Adult male sage grouse has fuscous upperparts, profusely marked with drab gray and white; tail long and pointed; primaries plain brown; chin and throat sepia (blackish); sides of neck, breast, and upper belly whitish and slightly distended, forming a ruff; belly and undertail-coverts sepia, with large white spots on tips of undertail-coverts; thighs buff (Schroeder et al. 1999). Head has yellow fleshy comb

above eye, and long filoplumes that arise from back of the neck (Schroeder et al. 1999). During courtship displays, tail fanned and breast distended, exposing two yellow ocher patches of bare skin (cervical apteria) on lower throat and breast (Schroeder et al. 1999). These apteria briefly exposed during the display, appearing as round balloons. The adult female is similar to the male but smaller and has fuscous feathers, marked with drab gray and white on head and breast, creating a more cryptic appearance overall than in male (Schroeder et al. 1999). Female also lacks cervical apteria and has smaller comb over eye than male (Schroeder et al. 1999).

### Life History

#### Diet

Sagebrush dominates diet during late autumn, winter, and early spring (Girard 1937, Rasmussen and Griner 1938, Bean 1941, Batterson and Morse 1948, Patterson 1952, Leach and Hensley 1954, Barber 1968, Wallestad et al. 1975, Schroeder et al. 1999). Sage grouse eat numerous species of sagebrush, including big, low (*Artemisia arbuscula*), silver (*Artemisia cana*), and fringed (*Artemisia fridida*) (Remington and Braun 1985, Welch et al. 1988, 1991, Myers 1992, Schroeder et al. 1999). Insects are an important component of the juvenile diet, especially during the first three weeks of life; after which forbs increase in importance as juveniles age (Patterson 1952, Trueblood 1954, Klebenow and Gray 1968, Savage 1968, Peterson 1970, Johnson and Boyce 1990, Drut et al. 1994, Pyle and Crawford 1996, Schroeder et al. 1999). Although insects are also eaten by adults during spring and summer, forbs and sagebrush dominate their diet (Rasmussen and Griner 1938, Moos 1941, Knowlton and Thornley 1942, Patterson 1952, Leach and Hensley 1954, Schroeder et al. 1999). Reproduction

The breeding of sage grouse begins in mid-March when the males start to congregate on the leks (BLM et al. 2000). Females come to the leks to mate and generally nest in the vicinity (BLM et al. 2000). Nesting rates vary from year to year and from area to area (Bergerud 1988, Coggins 1998, Connelly et al 1993, Gregg 1991, and Schroeder 1997). This variation is most likely a result of the quality of available nutrition and the general health of pre-laying females (Barnett and Crawford 1994). At least 70% of the females in a population will initiate a nest each year, with higher nest initiation rate recorded during years of higher precipitation in comparison to periods of drought (Coggins 1998). Renesting rates by females who have lost their first clutch are 10 to 40 % (Bergerud 1988, Connelly et al. 1993, Eng 1963, Patterson 1952, and Petersen 1980). Clutch size per nest normally ranges from seven to ten eggs (Connelly unpub., Schroeder 1997, Wakkinen 1990, BLM et al. 2000).

# Breeding Territory/Home Range

Adult males are highly territorial on leks, actively defending areas of 53.8-1076 ft<sup>2</sup> (5-100 m<sup>2</sup>) (Simon 1940, Patterson 1952, Dalke et al 1960, Hartzler 1972, Wiley 1973, Gibson and Bradbury 1987, Schroeder et al. 1999). Yearling males rarely defend territories or breed, although they are physiologically capable of breeding (Eng 1963). Leks vary from 1 to 16 ha in size because of number of males attending lek and topography of lek site (Scott 1942, Patterson 1952, Wiley 1973, Schroeder et al. 1999). Male sage grouse are not territorial off leks (Schroeder et al. 1999). Home range for sage grouse may exceed 579 mi<sup>2</sup> (1,500 km<sup>2</sup>) (Connelly, unpub. data, cited in BLM et al. 2000). Sage grouse may have two or more seasonal ranges including a breeding range, a brood-rearing range, and a winter range (BLM et al. 2000).

#### Migration/Overwintering

Sage grouse populations can be migratory or non-migratory (Beck 1975, Berry and Eng 1985, Connelly et al 1988, Fischer 1994, Wakkinen 1990, and Wallestad 1975, BLM et al. 2000), depending on location and associated land form. Where topographic relief allows, sage grouse generally move to higher elevations from spring through fall as snow melts and plant growth advances (BLM et al. 2000). Non-migratory populations may spend the entire year within an area of 38.61 mi<sup>2</sup> (100 km<sup>2</sup>) or less in size (BLM et al. 2000). In migratory populations, seasonal movements may exceed 46.5 mi (75 km) (Connelly et al. 1998, Dalke et al. 1963, BLM et al. 2000).

Annual survival rates for yearling and adult sage grouse vary from 35 to 85 percent for females, and from 38 to 54 percent for males (Connelly et al. 1994, Wallestad 1975, and Zablan 1993, BLM et al.

2000). Lower survival rates for males may be related to the higher predation rates on males during the lekking season (Swensen 1986). Sage grouse tend to live longer than other upland gamebird species; individual birds four to five years old are common (BLM et al. 2000). <u>Mortality</u>

Predation on eggs and birds is the primary cause of mortality (Schroeder et al. 1999). Other causes of mortality include human disturbance, livestock, farm machinery, moving vehicles, electric or telephone wires, fences, pesticides, fire flood, drought, sun exposure, heavy rain, and cold (Borell 1939, Bean 1941, Batterson and Morse 1948, Patterson 1952, Dalke et al. 1963, Rogers 1964, Wallestad 1975, Barber 1991, Schroeder et al. 1999).

# **Habitat Requirements**

#### Breeding

Breeding grounds are centered on and within the vicinity of leks. The same lek sites are used from year to year. They are established in open areas surrounded by sagebrush, which is used for escape and protection from predators (Gill 1965, Patterson 1952, BLM et al. 2000). Examples of lek sites include landing strips, old lake beds or playas, low sagebrush flats, openings on ridges, roads, crop land, and burned areas (Connelly et al. 1981, Gates 1985, BLM et al. 2000). The lek is considered the center of year-round activity for resident grouse populations (Eng and Schladweiler 1972, Wallestad and Pyrah 1974, Wallestad and Schladweiler 1974). On the average, most nests are located within 4 miles (6.2 km) of the lek; however some females or hens may nest more than 12 miles (20 km) away from the lek (Autenrieth 1981, Fischer 1994, Hanf et al. 1994, Wakkinen et al. 1992, BLM et al. 2000). Most sage grouse nests are located under sagebrush plants (Gill 1965, Gray 1967, Patterson 1952, Schroeder et al. 1999, Wallestad and Pyrah 1974, BLM et al. 2000). Optimum sage grouse nesting habitat consists of the following: sagebrush stands containing plants 16 to 32 inches (40 to 80 cm) tall with a canopy cover ranging from 15 to 25 percent and an herbaceous understory of at least 15 percent grass canopy cover and 10 percent forb canopy cover that is at least 7 inches (18 cm) tall (BLM et al. 2000). Ideally, these vegetative conditions should be on 80 percent of the breeding habitat for any given population of sage grouse (BLM 2000).

# Non-breeding

Sage grouse winter habitats are relatively similar throughout most of their ranges. Because their winter diet consists almost exclusively of sagebrush, winter habitats must provide adequate amounts of sagebrush (BLM et al. 2000). Sagebrush canopy can be highly variable (Beck 1977, Eng and Schladweiler 1972, Patterson 1952, Robertson 1991, Wallestad et al. 1975, BLM et al. 2000). Sage grouse tend to select areas with both high canopy and taller Wyoming big sagebrush (*A. t. wyomingensis*) and feed on plants highest in protein content (Remington and Braun 1985, Robertson 1991, BLM et al 2000). It is critical that sagebrush be exposed at least 10 to 12 inches (25 to 30 cm) above snow level to provide food and cover for wintering sage grouse (Hupp and Braun 1989, BLM et al. 2000). If snow covers the sagebrush, the birds move to areas where sagebrush is exposed. Therefore, good wintering habitat consists of sagebrush with 10 to 30 percent canopy cover on 80 percent of the wintering area (BLM et al. 2000).

# Population and Distribution Distribution

# Historic Distribution

Historically, sage grouse occurred in at least 16 states and three Canadian provinces. Since then, sage grouse have been extirpated from British Columbia, Arizona, Utah, Montana, New Mexico, Colorado, Wyoming, Alberta, Oklahoma, Kansas, Nebraska, South Dakota, North Dakota, and Nebraska (Connelly and Braun 1997, Braun 1998, Schroeder et al. 1999). It is unclear whether birds in Oklahoma and Kansas represented a distinct population (Schroeder et al. 1999). Historically, it is estimated that 220 million acres (81 million ha) of sagebrush-steppe vegetation types existed in North America (McArthur and Ott 1996), making it one of the most widespread habitats in the country (BLM et al. 2000). However, much of this habitat has been lost or degraded over the last 100 years (BLM et al. 2000).

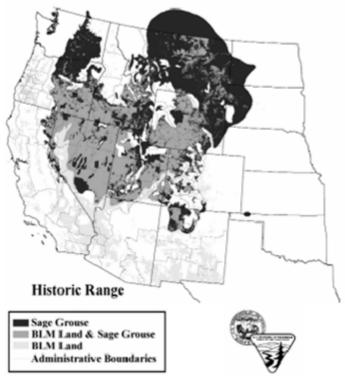


Figure 1. Sage Grouse historic range map (BLM et al. 2000)

# Current Distribution

Currently, in states and provinces that still have sage grouse, their range has been reduced. Declines in distribution have been noted throughout the twentieth century (Hornaday 1916, Locke 1932, McClanahan 1940, Aldrich and Duvall 1955, Connelly and Braun 1997, Schroeder et al. 1999). Within the Interior Columbia River Basin, sagebrush habitat has been reduced from about 40 million acres (16 million ha) to 26 million acres (11 million ha), representing a loss of about 35% since the early 1900's (Hann et al. 1997, BLM et al. 2000). Most remaining sagebrush-steppe ecosystems in Oregon are on public lands managed by the Bureau of Land Management (BLM) (BLM et al. 2000).

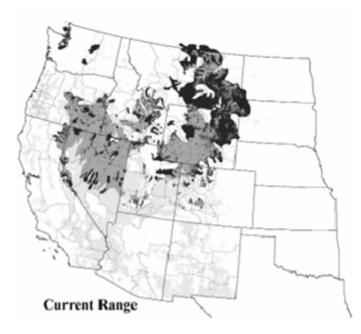






Figure 2. Sage Grouse current range map (BLM et al. 2000)

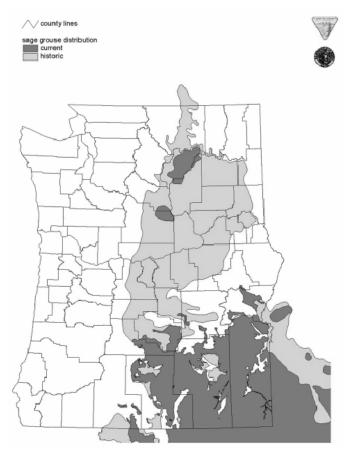


Figure 3. Current verses historic sage grouse rangemap in Oregon and Washington (BLM et al. 2000).

#### Population

#### Historic Population

Historically, there may have been roughly 1.6 million and 16 million sage grouse rangewide prior to European expansion across western North America (65 Federal Register 51578).

#### Current Population and Status

Rangewide, with the extirpation of sage grouse from several states, and the reduction and degradation of sagebrush-steppe habitat, the numbers of sage grouse have been reduced significantly. Between 1985 and 1994, populations declined by an average of 33% (Storch 2000). Braun (1998) estimated a rangewide sage grouse population of 142,000 in 1998, clearly lower than historic levels.

In Oregon, Oregon Department of Fish and Wildlife (ODFW) made a minimum estimate of sage grouse in 1992 of between 27,505 and 68,012 adults (see Table 1).

| County  | Known Leks | Mean Number<br>of Males/Lek | Total Number<br>of Males | Total Adult<br>Estimate* |
|---------|------------|-----------------------------|--------------------------|--------------------------|
| Malheur | 112        | 24.3                        | 2,722                    | 6,805                    |
| Harney  | 119        | 31.0                        | 3,689                    | 9,223                    |

# DRAFT DRAFT DRAFT DRAFT DRAFT DRAFT DRAFT

| Lake  | 108 | 24.3 | 2,624  | 6,560  |  |  |  |  |
|---|-----|------|--------|--------|--|--|--|--|
| Hart Refuge   | 22  | 28.8 | 634    | 1,585  |  |  |  |  |
| Klamath   | 8   | 14.2 | 114    | 285    |  |  |  |  |
| Deschutes   | 22  | 14.1 | 310    | 775    |  |  |  |  |
| Crook   | 28  | 14.7 | 412    | 1,030  |  |  |  |  |
| Baker   | 33  | 14.2 | 469    | 1,172  |  |  |  |  |
| Union   | 2   | 14.2 | 28     | 70     |  |  |  |  |
| Total   | 461 |      | 11,002 | 27,505 |  |  |  |  |
| *Assumes a 60:40 female:male sex ratio to calculate totals. |     |      |        |        |  |  |  |  |

Table 1. Minimum Population Estimate of Adult Sage Grouse in Oregon, 1992 (ODFW 1993).

Oregon upland game bird harvest data (1993-2002) is shown below (Table 2).

| Table 2. Source - ODI | w Opianu Game Dhu Ha | IVEST 1995-2002. |             |
|-----------------------|----------------------|------------------|-------------|
| Year                  | Sage Grouse          | Year             | Sage Grouse |
| 1993                  | 973                  | 1998             | 839         |
| 1994                  | 1,015                | 1999             | 808         |
| 1995 <sup>1</sup>     | 857                  | 2000             | 716         |
| 1996                  | 1,015                | 2001             | 976         |
| 19971                 | 681                  | 2002             | 549         |

Table 2. Source - ODFW Upland Game Bird Harvest 1993-2002

<sup>1</sup> Concern for integrity of data collected in 1997. 1995 survey conducted by OSU.

#### **Continuing Threats**

Numerous activities have adversely impacted, and continue to have potential to adversely impact, the distribution and quality of sage grouse and their habitat. In addition, natural events and the human response to them could directly impact sage grouse, as well as their habitats (BLM et al. 2000).

Permanent conversion of sagebrush to agricultural lands is the single greatest cause of decline in sagebrush-steppe habitat in the interior Columbia Basin (Quigley and Arbelbide 1997, BLM et al. 2000). In the northern half of eastern Oregon, large areas of sagebrush-steppe habitat have been converted to agricultural lands (Wisdom et al. 2000).

Prior to the 1980's, herbicide treatment of large tracts of rangeland (primarily 2, 4-D) was a common method of reducing sagebrush (Braun 1987, BLM et al. 2000). In many cases, broad herbicide treatment may have contributed to declines in sage grouse breeding populations (Enyeart 1956, Higby 1969, Peterson 1970, Wallestad 1975, BLM et al. 2000).

Various livestock management practices have altered sage grouse habitat over the last century. In many areas, grazing has contributed to long-term changes in plant communities and reduced certain habitat components, such as biological crusts that contribute to the health of sagebrush-steppe habitat (Mack and Thompson 1982, Quigley and Arbelbide 1997, Wisdom et al. 2000, BLM et at. 2000).

Fire has altered sage grouse habitat on the landscape in Oregon. Existing BLM fire management plans have not, for the most part, identified sage grouse habitat as a high priority for protection (BLM et al. 2000). Repeated wildfires have favored invasion by cheatgrass (*Bromus tectorum*) and other exotic species (Pellant 1990, Valentine 1990, BLM et al. 2000). Conversion to cheatgrass alters the fire frequency from the historic 32-70 years in sagebrush-steppe habitat ecosystems to five years or less (Wright and others 1979). Additionally, prescribed fire has also contributed to the decrease in Wyoming big sagebrush habitat and sage grouse brood-rearing habitat (Connelly et al. 1994, Fischer et al. 1996, BLM et al. 2000).

The lack of prompt and appropriate fire rehabilitation following a wildfire can present additional threats to sage grouse habitat (BLM et al. 2000). If cheatgrass or any of a number of other exotic plant species are present before a fire occurs, they are likely to become more dominant afterwards if the area is not properly rehabilitated (BLM et al. 2000).

Power lines, fences, roads and urban development have all had an adverse impact on sage grouse habitat and their populations (Braun 1998).

Juniper expansion may also be contributing to declining sage grouse populations by reducing suitable sagebrush-steppe habitat (BLM et al. 2000).

# **Management Goals and Objectives**

For detailed BLM management goals, objectives, and strategies see:

Greater Sage-Grouse and Sagebrush-Steppe Ecosystems Management Guidelines, August 21, 2000 (BLM et al. 2000).

#### References

- Aldrich, J. W. and A. J. Duvall. 1955. Distribution of American gallinaceous game birds. U.S. Department of the Interior, Fish and Wildlife Service Circular 34.
- Autenrieth, R. E. 1981. Sage grouse management in Idaho Wildlife Bulletin Number 9. Idaho Department of Fish and Game. Boise. 239 p.
- Barber, H. A. 1991. Strutting behavior, distribution and habitat selection of Sage Grouse in Utah. M.S. thesis, Brigham Young University, Provo, UT.
- Barber, T. A. 1968. Function of the cecal microflora in Sage Grouse nutrition. M.S. thesis, Colorado State University, Fort Collins.
- Barnett, J. F., and J. A. Crawford. 1994. Pre-laying nutrition of sage grouse hens in Oregon. Journal of Range Management 47:114-118.
- Batterson, W. M. and W. B. Morse. 1948. Oregon Sage Grouse. Oregon Game Commission, Portland, Oregon Fauna Service 1.
- Bean, R. W. 1941. Life history studies of the Sage Grouse (Centrocercus urophasianus) in Clark County, Idaho. B.S. thesis, Utah State Agricultural College, Logan.
- Beck, T. D. I. 1977. Sage grouse flock characteristics and habitat selection during winter. Journal of Wildlife Management 41:18-26.
- Beck, T. D. I. 1975. Attributes of a wintering population of sage grouse, North Park, Colorado. M.S. thesis. Colorado State University, Fort Collins. 49 p.
- Bergerud, A. T. 1988. "Population ecology of North American grouse." Pages 578-648 in A.T. Bergerud and M. W. Gratson, eds. Adaptive strategies and population ecology of northern grouse. University of Minnesota Press, Minneapolis. 809 p.
- Berry, J. D., and R. L. Eng. 1985. Interseasonal movements and fidelity to seasonal use areas by female sage grouse. Journal of Wildlife Management 49:237-240.
- Borell, A. E. 1939. Telephone wires fatal to Sage Grouse. Condor 41: 85-86.
- Braun, C. E. 1987. Current issues in sage grouse management. Proceedings of the Western Association of Fish and Wildlife Agencies 67:134-144.
- Braun, C. E. 1998. Sage grouse declines in western North America: what are the problems? Proceedings of the Western Association of State Fish and Wildlife Agencies 78:139-156.
- Coggins, K. A. 1998. Sage grouse habitat use during the breeding season on Hart Mountain National Antelope Refuge. M.S. thesis, Oregon State University, Corvallis 61 p.
- Connelly, J. W., and C. E. Braun. 1997. Long-term changes in sage grouse Centrocercus urophasianus populations in western North America. Wildlife Biology 3:123-128.
- Connelly, J. W., W. J. Arthur, and O. D. Markham. 1981. Sage grouse leks on recently disturbed sites. Journal of Range Management 52:153-154.
- Connelly, J. W., R. A. Fischer, A. D. Apa, K. P. Reese, and W. L. Wakkinen. 1993. Renesting of sage grouse in southeastern Idaho. Condor 95:1041-1043.
- Connelly, J. W., K. P. Reese, W. L. Wakkinen, M. D. Robertson, and R. A. Fischer. 1994. Sage grouse ecology report. Idaho Department of Fish and Game Job Completion Report. W-160-R-19. Subproject 9. 91 p.
- Dalke, P. D., D. B. Pyrah, D. C. Stanton, J. E. Crawford, and E. F. Schlatterer. 1960. Seasonal movements and breeding behavior of Sage Grouse in Idaho. Trans. North American Wildlife Conference 25: 396-407.

- Dalke, P. D., D. B. Pyrah, D. C. Stanton, J. E. Crawford, and E.F. Schlatterer. 1963. Ecology, productivity, and management of sage grouse in Idaho. Journal of Wildlife Management 27:810-841.
- Drut, M. S., W. H. Pyle, and J. A. Crawford. 1994. Diets and food selection of sage grouse chicks in Oregon. Journal of Range Management 47:90-93.
- Eng, R. L. 1963. Observations on the breeding biology of male sage grouse. Journal of Wildlife Management 27:841-846.
- Eng, R. L., and P. Schladweiler. 1972. Sage grouse winter movements and habitat use in central Montana. Journal of Wildlife Management 36:141-146.
- Enyeart, G. 1956. Responses of sage grouse to grass reseeding in the Pines area, Garfield County, Utah. M.S. thesis, Utah State Agricultural College, Logan. 55 p.
- Fischer, R. A. 1994. The effects of prescribed fire on the ecology of migratory sage grouse in southeastern Idaho.
- Fischer, R. A., K. P. Reese, and J. W. Connelly. 1996. An investigation on fire effects within xeric sage grouse brood habitat. Journal of Range Management 49:194-198.
- Gates, R. J. 1985. Observations of the formation of a sage grouse lek. Wilson Bulletin 97:219-221.
- Gibson, R. M., and J. W. Bradbury. 1987. Lek organization in Sage Grouse: variations on a territorial theme. Auk 104: 77-84.
- Gill, R. B. 1965. Distribution and abundance of a population of sage grouse in North Park, Colorado. M. S. thesis, Colorado State University, Fort Collins. 187 p.
- Girard, G. L. 1937. Life history, habits and food of the Sage Grouse, Centrocercus urophasianus Bonaparte. University of Wyoming, Laramie. Publication 3.
- Gray, G. M. 1967. An ecological study of sage grouse broods with reference to nesting movements, food habits and sage brush strip spraying in the Medicine Lodge drainage, Clark County, Idaho. M.S. thesis, University of Idaho, Moscow. 200 p.
- Gregg, M. A. 1991. Use and selection of nesting habitat by sage grouse in Oregon. M.S. thesis, Oregon State University Corvallis. 46 p.
- Hanf, J. M., P. A. Schmidt, and E. B. Groshens. 1994. Sage grouse in the high desert of central Oregon: results of a study, 1988-1993. U. S. Department of Interior, Bureau of Land Management Series P-SG-01, Prineville, OR. 56 p.
- Hann, W. J., J. L. Jones, M. G. Karl, P. F. Hessburg, R. E. Kean, D. G. Long, J. P. Menakis, C. H. McNicoll, S. G. Leonard, R. A. Gravenmier, and B. G. Smith. 1997. An assessment of ecosystem components in the Interior Columbia Basin and portions of the Klamath and Great Basins, Vol. II. Landscape dynamics of the basin. U.S. Dept. Agric., Pacific Northwest Res. Stat., For. Serv. Gen. Tech. Rep. PNW-GTR-405, Portland, OR.
- Hartzler, J. E. 1972. An analysis of Sage Grouse lek behavior. Ph.D. dissertation, University of Montana, Missoula.
- Higby, L. W. 1969. A summary of the Longs Creek sagebrush control project. Proceedings Biennial Western States Sage Grouse Workshop 6:164-168.
- Hornaday, W. T. 1916. Save the Sage Grouse from extinction, a demand from civilization to the western states. N.Y. Zool. Park Bulletin 5: 179-219.
- Hupp, J. W. and C. E. Braun. 1989. Topographic distribution of sage grouse foraging in winter. Journal of Wildlife Management 53:823-829.
- Johnson, G. D., and M. S. Boyce. 1991. Survival, growth, and reproduction of captive-reared Sage Grouse. Wildlife Society Bulletin 19: 88-93.
- Klebenow, D. A., and G. M. Gray. 1968. Food habits of juvenile Sage Grouse. Journal of Range Management 21: 80-83.
- Knowlton, G. F., and H. F. Thornley. 1942. Insect food of the Sage Grouse. Journal of Econ. Entomol. 35: 107-108.
- Leach, H. R., and A. L. Hensley. 1954. The Sage Grouse in California, with special reference to food habits. California Dept. of Fish and Game 40: 385-394.
- Locke, S. B. 1932. The sage hen situation and its needs. Trans. American Game Conference 19: 408-410.

- Mack, R. N. and J. N. Thompson. 1982. Evolution in steppe with few large, hoofed mammals. American Naturalist 119:757-773.
- McArthur, E. D. and J. E. Ott. 1996. Potential natural vegetation in the 17 conterminous western United States. pp. 16-28 in Proceedings: Shrub land ecosystem dynamics in a changing environment, J. R. Barrow, E. D. McArthur, R. E. Sosebee and R. J. Tausch, compilers. USDA Forest Service Gen. Tech. Rep. INT-GTR-338. Ogden, UT.
- McClanahan, R. C. 1940. Original and present breeding ranges of certain game birds in the United States. U. S. Department of the Interior, Bur. Biology Survey Wildlife Leaflet BS-158.
- Moos, L. M. 1941. Sage hen eats grasshoppers. Auk 58: 255.
- Myers, O. B. 1992. Sage Grouse habitat enhancement: effects of sagebrush fertilization. Ph.D. dissertation, Colorado State University, Fort Collins.
- Oregon Department of Fish and Wildlife. 2002. Oregon Upland Game Bird Harvest 1993-2002. Website: http://www.dfw.state.or.us/ODFWhtml/InfoCntrWild/upland\_ harvest\_summary\_1993\_2002.pdf. Accessed 4/23/04.
- Oregon Department of Fish and Wildlife. 1993. Sage Grouse in Oregon. Wildlife Research Report Number 15. Wildlife Research Section, Portland, Oregon.
- Patterson, R. L. 1952. The sage grouse in Wyoming. Sage Books, Inc. Denver, CO. 341 p.
- Pellant, Mike. 1990. The cheatgrass-wildfire cycle—are there any solutions? In: McArthur, E. Durant; Romney, Evan M.; Smith, Stanley D; Tueller, Paul T., comps. Proceedings—symposium on cheatgrass invasion, shrub die-off, and other aspects of shrub biology and management: 1989 April 5-7; Las Vegas, NV. Gen. Tech. Rep. INT-276. Ogden, UT: U.S. Department of Agriculture, Forest Service, Intermountain Research Station: 11-17.
- Petersen, B. E. 1980. Breeding and nesting ecology of female sage grouse in North Park, Colorado. M.S. thesis, Colorado State University, Fort Collins, CO. 86 p.
- Peterson, J. G. 1970. The food habits and summer distribution of juvenile sage grouse in central Montana. Journal of Wildlife Management 34:147-155.
- Pyle, W. H., and J. A. Crawford. 1996. Availability of foods of Sage Grouse chicks following prescribed burning in sagebrush-bitterbrush. Journal of Range Management 49: 320-324.
- Quigley, T.M., and S.J. Arbelbide, technical editors. 1997. Volume II of: An assessment of ecosystem components in the interior Columbia Basin and portions of the Klamath and Great Basins. General Technical Report PNW-GTR-405. U.S. Department of Agriculture, Forest Service, Pacific Northwest Research Station, Portland, OR.
- Rasmussen, D. I., and L. A. Griner. 1938. Life history and management studies of the Sage Grouse in Utah, with special reference to nesting and feeding habits. Trans. North American Wildlife Conference 3: 852-864.
- Remington, T. E., and C. E. Braun. 1985. Sage grouse food selection in winter, North Park, Colorado. Journal of Wildlife Management 49:1055-1061.
- Robertson, M. D. 1991. Winter ecology of migratory sage grouse and associated effects of prescribed fire in southeastern Idaho. M.S. thesis, University of Idaho, Moscow, ID.
- Rogers, G. E. 1964. Sage Grouse investigations in Colorado. Colorado Game, Fish and Parks Department, Denver Technical Publication no. 16.
- Savage, D. E. 1968. The relationship of Sage Grouse to upland meadows in Nevada. M.S. thesis, University of Nevada, Reno.
- Schroeder, M. A. 1997. Unusually high reproductive effort by sage grouse in a fragmented habitat in north-central Washington. Condor 99:933-941.
- Schroeder, M. A., J. R. Young and C. E. Braun. 1999. Sage Grouse (Centrocercus urophasianus). In The Birds of North America, No. 425 (A. Poole and F. Gill, eds.). The Birds of North America, Inc., Philadelphia, PA.
- Scott, J. W. 1942. Mating behavior of the Sage Grouse. Auk 59: 477-498.
- Simon, J. R. 1940. Mating performance of the Sage Grouse. Auk 57: 467-471.
- Storch, I. (compiler). 2000. Grouse Status Survey and Conservation Action Plan 2000-2004. WPA/BirdLife/SSC Grouse Specialist Group. IUCN, Gland, Switzerland and Cambridge, UK and the World Pheasant Association, Reading, UK. X + 112pp.

- Swenson, J. E. 1986. Differential survival by sex in juvenile sage grouse and gray partridge. Ornis Scandinavica 17:14-17.
- Trueblood, R. W. 1954. The effect of grass reseeding in sagebrush lands on sage grouse populations. M.S. thesis, Utah State Agricultural College, Logan, UT.
- U.S. Department of the Interior, Bureau of Land Management, Fish and Wildlife Service, U.S. Department of Agriculture, Forest Service, Oregon Department of Fish and Wildlife and Department of State Lands. 2000. Greater Sage-Grouse and Sagebrush-Steppe Ecosystems, Management Guidelines. 27 p.

Valentine, J. F. 1990. Grazing management. Academic Press, Incorporated. San Diego, CA. 553pp.

- Wakkinen, W. L. 1990. Nest site characteristics and spring-summer movements of migratory sage grouse in southeastern Idaho. M. S. thesis, University of Idaho, Moscow. 57 p.
- Wakkinen, W. L., K. P. Reese, and J. W. Connelly. 1992. Sage grouse nest locations in relation to leks. Journal of Wildlife Management 56:381-383.
- Wallestad, R. O. 1975. Life history and habitat requirements of sage grouse in central Montana. Montana Fish and Game Department Technical Bulletin. 66 p.
- Wallestad, R. O., and D. B. Pyrah. 1974. Movement and nesting of sage grouse hens in central Montana. Journal of Wildlife Management 38:630-633.
- Wallestad, R. O., and P. Schladweiller. 1974. Breeding season movements and habitat selection of male sage grouse. Journal of Wildlife Management 38:634-637.
- Wallestad, R. O., J. G. Peterson, and R. L. Eng. 1975. Foods of adult sage grouse in central Montana. Journal of Wildlife Management 39:628-630.
- Welch, B. L., J. C. Pederson, and R. L. Rodriguez. 1988. Selection of big sagebrush by Sage Grouse. Great Basin Nat. 48: 274-279.
- Welch, B. L., F. J. Wagstaff, and J. A. Roberson. 1991. Preference of wintering Sage Grouse for big sagebrush. Journal of Range Management 44: 462-465.
- Wiley, R. H., Jr. 1973. Territoriality and nonrandom mating in Sage Grouse, Centrocercus urophasianus. Animal Behavior Monographs 6: 85-169.
- Wisdom, M.J., R.S. Holthausen, B.C. Wales, D.C. Lee, C.D. Hargis, V.A. Saab, W.J. Hann, T.D. Rich, M.M. Rowland, W.J. Murphy, and M.R. Eames. 2000. Source habitats for terrestrial vertebrates of focus in the interior Columbia Basin: Broad-scale trends and management implications. General Technical Report PNW-GTR-XXX. U.S. Department of Agriculture, Forest Service, Pacific Northwest Research Station, Portland, OR.
- Wright, H.A., L.F. Neuenschwander, and C.M. Britton. 1979. The role and use of fire in sagebrush-grass and pinyon-juniper plant communities: A state-of-the-art review. General Technical Report INT-GTR-58. U.S. Department of Agriculture, Forest Service, Intermountain Research Station, Ogden, UT.
- Zablan, M. A. 1993. Evaluation of sage grouse banding program in North Park, Colorado. M.S. thesis, Colorado State University, Fort Collins, CO. 59 p.

# 6.3.5 American Marten American marten (Martes americana)

# Distribution

In eastern Oregon, martens can be found in the Blue and Wallowa mountains (Verts and Carraway 1998).

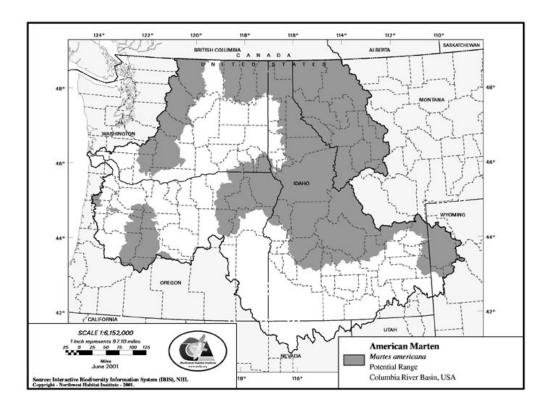


Figure 1. Current Distribution of American marten (*Martes americana*) in the Columbia River Basin (IBIS 2004).

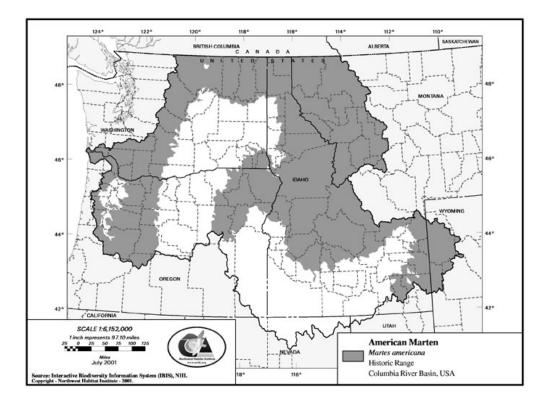


Figure 2. Historic distribution of American marten (*Martes americana*) in the Columbia River Basin (IBIS 2004).

#### Habitat and Density

The marten is a forest species capable of tolerating a variety of habitat types if food and cover are adequate (Strickland and Douglas 1987, cited in Verts and Carraway 1998).

Extensive logging and forest fires reduce the value of areas to martens, sometimes for many years (Strickland and Douglas 1987, cited in Verts and Carraway 1998). In addition to these areas supporting fewer individuals, martens in these areas have shorter life spans, are less productive, and suffer higher natural and trapping mortality than those in undisturbed forest (Thompson 1994, cited in Verts and Carraway 1998). In addition, martens captured significantly less mass of food per kilometer of foraging travel in logged forests (Thompson and Colgan, 1994, cited in Verts and Carraway 1998).

There is no known published quantitative information regarding habitats used by martens in Oregon (Verts and Carraway 1998).

\*Evelyn Bull - working on marten studies

There are no estimates of density of martens for Oregon (Verts and Carraway 1998). Oregon Department of Fish and Wildlife has harvest data on marten.

| <u> </u>  | Union | Wallowa |           | Union | Wallowa |           | Union | Wallowa |
|-----------|-------|---------|-----------|-------|---------|-----------|-------|---------|
| 1969-1970 | 2     |         | 1978-1979 | 3     |         | 1987-1988 |       | 6       |
| 1970-1971 | 3     |         | 1979-1980 |       | 4       | 1988-1989 | 1     | 10      |
| 1971-1972 | 1     |         | 1980-1981 |       | 1       | 1989-1990 |       | 1       |
| 1972-1973 |       | 2       | 1981-1982 |       | 1       | 1990-1991 | 9     |         |
| 1973-1974 |       |         | 1982-1983 | 2     | 1       | 1991-1992 | 2     |         |
| 1974-1975 |       | 2       | 1983-1984 |       |         | 1992-1993 |       |         |

Reported annual harvest of martens in Union and Wallowa Counties, OR (ODFW)

DRAFT DRAFT DRAFT DRAFT DRAFT DRAFT DRAFT

| 1975-1976 |    | 1984-1985 |   | 10 | 1993-1994 | 9 | 2 |
|-----------|----|-----------|---|----|-----------|---|---|
| 1976-1977 | 18 | 1985-1986 | 8 | 10 | 1994-1995 |   | 1 |
| 1977-1978 | 4  | 1986-1987 | 1 | 29 |           |   |   |

# Diet

In Montana, remains of mammals occurred in 93.3% of 1,758 fecal droppings of martens; birds occurred in 12.0%, insects in 19.0%, and fruits in 29.2%. In California (Zielinski et al. 1983) and in Wyoming (Murie, 1961) the diet of martens is much the same as that in Montana (cited in Verts and Carraway 1998).

# Remarks

We know little firsthand of the marten in Oregon, but we suspect that populations here likely will not increase greatly if short-rotation timber harvest and single-species replanting continue as recommended forest-management practices. Other practices, more of the past than of the present-such as burning or otherwise removing slash, snags, and downed logs, and large clear-cuttings-likely are detrimental to marten populations (Verts and Carraway 1998).

# References

Murie, A. 1961. Some food habits of the marten. Journal of Mammalogy, 42: 516-521.

Strickland, M. A., and C. W. Douglas. 1987. Marten. Pp. 531-546, in Wild furbearer management and conservation in North America (M. Novak, J. A. Baker, M. E. Obbard, and B. Malloch, eds.). Ontario Ministry of Natural Resources, Toronto, 1150 pp.

Thompson, I. D. 1994. Marten populations in uncut and logged boreal forests in Ontario. The Journal of Wildlife Management, 58: 272-280.

Thompson, I. D., and P. W. Colgan. 1994. Marten activity in uncut and logged boreal forests in Ontario. The Journal of Wildlife Management, 58: 280-288.

Verts, B. J., and L. N. Carraway. 1998. Land Mammals of Oregon. University of California Press, 668 pp.

Zielinski, W. J., W. D. Spencer, and R. H. Barrett. 1983. Relationship between food habits and activity patterns of pine martens. Journal of Mammalogy, 64: 387-396.

# 6.3.6 Olive-sided Flycatcher

Olive-sided flycatcher (Contopus cooperi) Keith Paul, USFWS



© Shaw Creek Bird Supply

# Introduction

The olive-sided flycatcher is one of the most recognizable breeding birds of Oregon's coniferous forests with its resounding, three-syllable, whistled song *quick, three beers* (Altman 2003) and its position of prominence perched atop a large tree or snag (Altman and Sallabanks 2000). This flycatcher undergoes one of the longest and most protracted migrations of all Nearctic migrants, wintering primarily in Panama and the Andes Mountains of South America (Altman and Sallabanks 2000).

# Description, Life History, and Habitat Requirements Description

The olive-sided flycatcher is a relatively large, somewhat bulky, large-headed, short-necked flycatcher that perches erect and motionless at the top of a tall tree or snag except when singing or darting out to capture flying insects (Altman 2003). The overall olive-gray plumage is generally nondescript except for a whitish stripe down the breast and belly which gives the impression of an unbuttoned vest, and white patches between the wings and lower back (Altman 2003).

# Life History

#### Diet

Olive-sided flycatchers prey almost exclusively on flying insects including flying ants, beetles, moths, and dragonflies, but with a particular preference for bees and wasps (Bent 1942, Altman 2003).

Olive-sided flycatchers forage mostly from high, prominent perches at the top of snags or the dead tip or uppermost branch of a live tree (Altman 2003). They forage by "sallying" or "hawking" out to snatch a flying insect, and then often returning to the same perch ("yo-yo" flight) or another prominent perch (Altman 2003). Foraging behavior as an air-sallying insectivore requires exposed perches and unobstructed air space, thus tall trees or snags and broken canopy provide a better foraging environment than closed-canopy forest (Altman 2003, Altman and Sallabanks 2000). During the early reproductive period, the males usually forage from the tops of the tallest trees and snags, and females forage at lower heights and near the nest (Altman 2000, 2003).

# Reproduction

Olive-sided flycatcher territory establishment and pairing begins upon arrival to breeding grounds (Altman 2003). Nest building is most evident during the first and second week of June, but completed nests have been reported as early as May 27 (Altman 2000). The nest area is aggressively defended by

both members of the pair (Altman and Sallabanks 2000). Olive-sided flycatchers are monogamous. They produce 3-4 eggs per clutch and one clutch per pair. Incubation period lasts 14-15 days, nestling period lasts approximately 19-22. The hatching of nestlings from a successful first nest occurs mostly in second week of July. Olive-sides flycatchers will renest after a failed clutch until about July 1. The latest fledging of nestlings is August 30 (Altman 2000). Adults remain with fledglings for up to two weeks (Altman 2003).

Females appear to choose the nest site; nests are most often found in coniferous trees (Altman and Sallabanks 2003). The nest is constructed primarily, if not totally, by the female (Altman and Sallabanks 2003). The foundation of the nest is built with larger twigs, while smaller twigs and larger rootlets are used to frame the nest. They will often use arboreal lichens to cover edges of nest rim and to line the cup of the nest (Altman and Sallabanks 2000); grasses, fine rootlets, or pine needles may also be used to line the nest (Bent 1942)

# Breeding Territory/Home Range

Nesting pairs are generally well spaced and require relatively large territory. While estimates of territory size vary, most are 24.7-49.2 acres (10-20 ha) per pair (Altman 1997) and some as large as 100 ac (40-45 ha) per pair (Altman 2003).

# Migration/Overwintering

The olive-sided flycatcher is a long distance, complete migrant between its breeding grounds in North America and its wintering grounds in Central and South America (Murphy 1989). They have the longest migration route of any flycatcher breeding in North America (Murphy 1989).

In Oregon, the spring migration of olive-sided flycatchers is well documented because of the loud, distinctive song. Spring migration peaks in late May, earlier in southwest and coastal Oregon, and later in eastern Oregon. Timing of fall migration is less known, but peaks in late August and into the first week of September (Altman 2003).

# Survivorship

There is limited knowledge of the life-span of olive-sided flycatchers. From Bird Banding Laboratory data, two individuals that were banded and recaptured were at least seven years old.

# Mortality

Very limited data exists. In one instance, sibling competition caused mortality (Altman and Sallabanks 2000). Other data shows that olive-sided flycatcher remains were discovered in a peregrine nest (Cade et al. 1968).

### **Habitat Requirements**

#### General

The olive-sided flycatcher breeds only in coniferous forests of North America and is associated with forest openings and forest edge. During migration olive-sided flycatchers have been observed in a great diversity of habitats compared to that of the breeding season, including lowland riparian, mixed or deciduous riparian at higher elevations and urban woodlots and forest patches (Altman 2003). Olive-sided flycatchers have been observed moving north through sagebrush flats in Malheur and Harney Counties, OR (M. Denny p.c., cited *in* Altman 2003).

# Breeding/Foraging

Olive-sided flycatchers breed in coniferous forest, particularly in the following circumstances: within forest burns where snags and scattered tall, live trees remain; near water along the wooded shores of streams, lakes, rivers, beaver ponds, marshes, and bogs, often where standing dead trees are present; at the juxtaposition of late- and early-successional forest such as meadows, harvest units, or canyon edges; and in open or semi-open forest stands with a low percentage of canopy cover (Altman and Sallabanks 2000). In the Blue Mountains, territorial birds are found mostly along stream courses and around wet

openings (M. Denny p.c. cited *in* Altman 2003). Tall, prominent trees and snags, which serve as foraging and singing perches, are common features of all nesting habitat.

# Wintering/Foraging

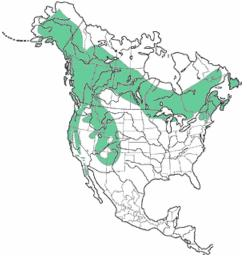
Wintering habitat is similar to that on breeding grounds; forest edges and forest openings, especially where scattered tall trees or snags are present (AOU 1983, Stotz et al. 1992, 1996, Ridgely and Tudor 1994, Altman and Sallabanks 2000). They are most commonly found in mature evergreen forest (Petit et al. 1995, particularly montane forest (Willis et al. 1993, Ridgely and Tudor 1994, Stotz et al. 1996).

# Population and Distribution Distribution

#### Historic Distribution

The historic distribution of olive-side flycatchers is similar to the distribution today. Several Breeding Bird Atlases, including Michigan (Evers 1991), New York (Peterson 1988), Ontario (Cheskey 1987), and Monterey Co., CA (Roberson and Tenney 1993), report few significant changes in distribution during the twentieth century (Altman and Sallabanks 2000).

# Current Distribution



**Figure 1.** Birds of North America – Breeding distribution of the olive-sided flycatcher in North and Middle America.

The olive-sided flycatcher breeds only in coniferous forests of North America; from Alaska's boreal forest south to Baja California, in central North American south to northern Wisconsin, and in eastern North America south to northeast Ohio and southwest Pennsylvania, including all of New England, and locally in the Appalachians south to western North Carolina (Altman 2003).

Principal migratory route is throughout the forest of western North America, Mexico, and Central America (Bent 1942, Gabrielson and Lincoln 1959, Altman 2003).

Olive-sided flycatchers winter primarily in Panama and the Andes of northern and western South America, from northwestern Venezuela south through Ecuador to southeast Peru and northern Bolivia (Fitzpatrick 1980, DeGraaf and Rappole 1995, Altman 2003).

In Oregon, the olive-sided flycatcher breeds in low densities throughout conifer forests from near sea level along the coast to timberline in the Cascades and Blue Mountains (Altman 2003). The olive-sided flycatcher is most abundant throughout the Cascades (Sauer et al. 1997). In migration, they may occur in any forested habitat including forest patches, desert oases of southeast Oregon, urban forest, and deciduous or mixed deciduous/coniferous riparian forest (Altman 2003).

# Population

Historic Population

Historic population numbers of olive-sided flycatchers are unknown.

#### Current Population and Status

Population trends for OSF based on Breeding Bird Surveys (BBS) data show highly significant declines for all continental (N. America), national (U.S. and Canada), and regional (e. and w. N. America) analysis, and for most state and physiographic region analyses (Sauer et al. 1997, Altman 2003). In Oregon, there has been a highly significant (p < 0.01) statewide decline of 5.1% per year from 1966-96 (Sauer et al. 1997, Altman 2003).

Causes of population decline have focused on habitat alteration and loss on the wintering grounds, because declines are relatively consistent throughout the breeding range of the species (Altman and Sallabanks 2000). Other factors potentially contributing to declines on the breeding grounds include habitat loss through logging, alteration of habitat from forest management practices (e.g., clearcutting, fire suppression), lack of food resources, and reproductive impacts from nest predation or parasitism (Altman 2003).

It has also been speculated by Hutto (1995a), that the olive-sided flycatcher may depend on early post-fire habitat, and has likely been negatively affected by fire-control policies of the past 50-100 years (Altman, 2003). The ability of forest management practices (e.g., selective cutting, clearcutting) to mimic natural disturbance regimes caused by forest fires has been questioned. Habitat created by these forest management scenarios may provide only the appearance of early post-fire habitat, but be lacking in some attributes or resources required by olive-sided flycatchers (Altman, 2003).

During the past 50 years, forest management resulted in an increase in forest openings and edge habitat, which has seemingly increased habitat for the olive-sided flycatcher. However, this dichotomy of increased habitat availability and declining populations may indicate that harvested forest represents an "ecological trap" (Hutto 1995b), where habitat may appear suitable, but reproductive success and/or survival is poor due to factors such as limited food resources, predation, or parasitism (Altman, 2003).

#### **Continuing Threats**

One of the largest continuing threats to the olive-sided flycatcher is deforestation in Central and South America. Diamond (1991), calculated that olive-sided flycatchers would lose 39% of their wintering habitat in the Andean montane forests between 1980 and 2000. This loss is in addition to habitat loss prior to 1980.

Continuing threats within the breeding range of olive-sided flycatcher include habitat loss to conversion to non-forest, alteration/degradation of habitat, reduced availability and acquisition of food resources, pesticides, and nest predation (Altman and Sallabanks 2003).

#### References

- American Ornithologists' Union. 1983. Check-list of North American birds. 6<sup>th</sup> ed. American Ornithologists' Union, Washington, D.C.
- Altman, B. 2000. Olive-sided flycatcher nest success and habitat relationships in post-fire and harvested forests of western Oregon, 1997-1999. Unpublished report submitted to U.S. Fish and Wildlife Service, Regional Office, Portland.
- Altman, B. 2003. Olive-sided Flycatcher. Pp. 374-376 *in* Birds of Oregon: A General Reference. D.B. Marshall, M.G. Hunter, and A.L. Contreras, Eds. Oregon State University Press, Corvallis, OR.
- Altman, B. and R. Sallabanks. 2000. Olive-sided Flycatcher (*Contopus cooperi*). In The birds of North American, No. 502. (A. Poole and F. Gill, eds.). The Birds of North America, Inc., Philadelphia, PA.
- Bent, A. C. 1942. Life Histories of North American flycatchers, lark, swallows and their allies. U.S. Natl. Mus. Bull. 179. (Reprinted in 1963 by Dover Publ., New York).

- Cade, T. J., C. M., White, and J. R. Hough. 1968. Peregrines and pesticides in Alaska. Condor 70: 170-178.
- Cheskey, T. 1987. Olive-sided Flycatcher. Pp. 250-251 *in* Atlas of the breeding birds of Ontario (M. D. Cadman, P. F. J. Eagles, and F. M. Helleiner, eds.). Fed. Ontario Nat., University of Waterloo Press, Waterloo, ON.
- DeGraff, R. M. and J. H. Rappole. 1995. Neotropical migratory birds: natural history, distribution, and population change. Comstock Publishing Association, Ithaca, NY.
- Denny, M. Field biological technician, U.S. Forest Service, Walla Walla, Washington.
- Diamond, A. W. 1991. Assessment of the risks from tropical deforestation to Canadian songbirds. Trans. 56<sup>th</sup> N. A. Wildlife and Natural Resources Conference 177-194.
- Evers, D. C. 1991. Olive-sided Flycatcher. Pp. 276-277 *in* The atlas of breeding birds of Michigan (R. Brewer, G. A. McPeek and R. J. Adams, Jr., eds.). Michigan State University Press, East Landing.
- Fitzpatrick, J. W. 1980. Wintering of North American tyrant flycatchers in the neotropics. Pp. 67-78 in Migrant birds in the neotropics: ecology, behavior, distribution, and conservation (A. Keast and E. S. Morton, eds.) Smithsonian Inst. Press, Washington, D.C.
- Gabrielson, I. N. and F. C. Lincoln. 1959. Birds of Alaska. Stackpole Co. and Wildlife Management Institute, Harrisburg, PA.
- Hutto, R. L. 1995a. Composition of bird communities following stand-replacement fires in northern Rocky Mountain U.S.A. conifer forests. Conservation Biology. 9:1041-1058.
- Hutto, R. L. 1995b. U.S. Forest Service Northern Region songbird monitoring program: distribution and habitat relationships. Contract report to U.S. Forest Service Region 1.
- Peterson, J. M. C. 1988. Olive-sided Flycatcher, *Contopus borealis*. Pp. 244-245 in The atlas of breeding birds in New York state (R. F. Andrle and J. R. Carroll, eds.). Cornell University Press, Ithaca, NY.
- Petit, D. R., J. F. Lynch, R. L. Hutto, J. G. Blake, and R. B. Waide. 1995. Habitat use and conservation in the Neotropics. Pp. 145-197 in Ecology and management of Neotropical migratory birds: a synthesis and review of critical issues (T. E. Martin and D. M. Finch, eds.). Oxford University Press, New York.
- Ridgely, R. S. and G. Tudor. 1994. The birds of South America. Volume 2: the suboscine passerines. University of Texas Press, Austin.
- Roberson, D., and C. Tenney, eds. 1993. Atlas of the breeding birds of Monterey County, California. Monterey Peninsula Audubon Society, Carmel, CA.
- Sauer, J. R., J. E. Hines, G. Gough, I. Thomas, and B. G. Peterjohn. 1997. The North American breeding bird survey results and analysis. Version 96.4. Patuxent Wildlife Res. Center, Laurel, MD. URL = <u>http://www.mbr.nbs.gov/bbs/bbs.html Accessed 20 Sep 2002</u>.
- Shaw Creek Bird Supply. Olive-sided flycatcher photo. Used with permission 4/23/04. http://www.shawcreekbirdsupply.com
- Stotz, D. F., R. O. Bierregaard, M. Cohn-Haft, P. Petermann, J. Smith, et al. 1992. The status of North American migrants in central Amazonian Brazil. Condor 94: 608-621.
- Stotz, D. F., J. W. Fitzpatrick, T. A. Parker, and D. K. Moskovits. 1996. Neotropical birds: ecology and conservation. University of Chicago Press, Chicago, IL.
- USGS Patuxent Wildlife Research Center. 2004. North American Breeding Bird Survey Internet data set, 5 January 2004 (http://www.mp2-pwrc.usgs.gov/bbs/retrieval/).
- Willis, E. O., D. W. Snow, D. F. Stotz, and T. A. Parker III. 1993. Olive-sided Flycatchers in southeastern Brazil. Wilson Bulletin 105: 193-194.

# 6.3.7 Yellow Warbler

Yellow Warbler (Dendroica petechia), P. Ashley and S. Stovall, WDFW Introduction

The yellow warbler (*Dendroica petechia*) is a common species strongly associated with riparian and wet deciduous habitats throughout its North American range. In Washington it is found in many areas, generally at lower elevations. It occurs along most riverine systems, including the Columbia River, where appropriate riparian habitats have been protected. The yellow warbler is a good indicator of functional subcanopy/shrub habitats in riparian areas.

# Yellow Warbler Life History, Key Environmental Correlates, and Habitat Requirements Life History

Diet

Yellow warblers capture and consume a variety of insect and arthropod species. The species taken vary geographically. Yellow warblers consume insects and occasionally wild berries (Lowther et al. 1999). Food is obtained by gleaning from subcanopy vegetation; the species also sallies and hovers to a much lesser extent (Lowther et al. 1999) capturing a variety of flying insects.

# Reproduction

Although little is known about yellow warbler breeding behavior in Washington, substantial information is available from other parts of its range. Pair formation and nest construction may begin within a few days of arrival at the breeding site (Lowther et al. 1999). The reproductive process begins with a fairly elaborate courtship performed by the male who may sing up to 3.240 songs in a day to attract a mate. The responsibility of incubation, construction of the nest and most feeding of the young lies with the female, while the male contributes more as the young develop. In most cases only one clutch of eggs is laid; renesting may occur, however, following nest failure or nest parasitism by brown-headed cowbirds (Lowther et al. 1999). The typical clutch size ranges between 4 and 5 eggs in most research studies of the species (Lowther et al. 1999). Egg dates have been reported from British Columbia, and range between 10 May and 16 August; the peak period of activity there was between 7 and 23 June (Campbell et al. in press). The incubation period lasts about 11 days and young birds fledge 8-10 days after hatching (Lowther et al. 1999). Young of the year may associate with the parents for up to 3 weeks following fledging (Lowther et al. 1999).

# Nesting

Results of research on breeding activities indicate variable rates of hatching and fledging. Two studies cited by Lowther et al. (1999) had hatching rates of 56 percent and 67 percent. Of the eggs that hatched, 62 percent and 81 percent fledged; this represented 35 percent and 54 percent, respectively, of all eggs laid. Two other studies found that 42 percent and 72 percent of nests fledged at least one young (Lowther et al. 1999); the latter study was from British Columbia (Campbell et al. in press). Migration

The yellow warbler is a long-distance neotropical migrant. Spring migrants begin to arrive in the region in April. Early dates of 2 April and 10 April have been reported from Oregon and British Columbia, respectively (Gilligan et al. 1994, Campbell et al. in press). Average arrival dates are somewhat later, the average for south-central British Columbia being 11 May (Campbell et al. in press). The peak of spring migration in the region is in late May (Gilligan et al. 1994). Southward migration begins in late July, and peaks in late August to early September; very few migrants remain in the region in October (Lowther et al. 1999).

#### Mortality

Little has been published on annual survival rates. Roberts (1971) estimated annual survival rates of adults at 0.526 ±0.077 SE, although Lowther et al. (1999) felt this value underestimated survival because it did not account for dispersal. The oldest yellow warbler on record lived to be nearly 9 years old (Klimkiewicz et al. 1983).

Yellow warblers have developed effective responses to nest parasitism by the brown-headed cowbird (Molothrus ater). The brown-headed cowbird is an obligate nest brood parasite that does not build a nest and instead lays eggs in the nests of other species. When cowbird eggs are recognized in the nest the yellow warbler female will often build a new nest directly on top of the original. In some cases, particularly early in the incubation phase, the female yellow warbler will bury the cowbird egg within the nest. Some nests are completely abandoned after a cowbird egg is laid (Lowther et al. 1999). Up to 40 percent of vellow warbler nests in some studies have been parasitized (Lowther et al. 1999).

### **Habitat Requirements**

The yellow warbler is a riparian obligate species most strongly associated with wetland habitats and deciduous tree cover. Yellow warbler abundance is positively associated with deciduous tree basal area, and bare ground; abundance is negatively associated with mean canopy cover, and cover of Douglas-fir (Pseudotsuga menziesii), Oregon grape (Berberis nervosa), mosses, swordfern (Polystuchum munitum), blackberry (Rubus discolor), hazel (Corylus cornuta), and oceanspray (Holodiscus discolor) (Rolph 1998).

Partners in Flight have established biological objectives for this species in the lowlands of western Oregon and western Washington. These include providing habitats that meet the following definition: >70 percent cover in shrub layer (<3 m) and subcanopy layer (>3 m and below the canopy foliage) with subcanopy layer contributing >40 percent of the total; shrub layer cover 30-60 percent (includes shrubs and small saplings); and a shrub layer height >2 m. At the landscape level, the biological objectives for habitat included high degree of deciduous riparian heterogeneity within or among wetland, shrub, and woodland patches; and a low percentage of agricultural land use (Altman 2001).

#### Nesting

Radke (1984) found that nesting yellow warblers occurred more in isolated patches or small areas of willows adjacent to open habitats or large, dense thickets (i.e., scattered cover) rather than in the dense thickets themselves. At Malheur National Wildlife Refuge, in the northern Great Basin, nest success 44 percent (n = 27), however, cowbird eggs and young removed; cowbird parasitism 33 percent (n = 9) (Radke 1984).

# Breeding

Breeding yellow warblers are closely associated with riparian hardwood trees, specifically willows, alders, or cottonwood. They are most abundant in riparian areas in the lowlands of eastern Washington, but also occur in west-side riparian zones, in the lowlands of the western Olympic Peninsula, where high rainfall limits hardwood riparian habitat. Yellow warblers are less common (Sharpe 1993). There are no BBA records at the probable or confirmed level from subalpine habitats in the Cascades, but Sharpe (1993) reports them nesting at 4000 feet in the Olympics. Numbers decline in the center of the Columbia Basin, but this species can be found commonly along most rivers and creeks at the margins of the Basin. A local breeding population exists in the Potholes area. Non-breeding

Fall migration is somewhat inconspicuous for the yellow warbler. It most probably begins to migrate the first of August and is generally finished by the end of September. The yellow warbler winters south to the Bahamas, northern Mexico, south to Peru, Bolivia and the Brazilian Amazon.

#### **Yellow Warbler Population and Distribution Population** Historic

No historic data could be found for this species.

# Current

No current data could be found for this species.

Distribution Historic

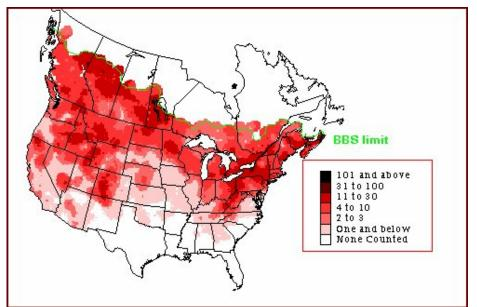
Jewett *et al.* (1953) described the distribution of the yellow warbler as a common migrant and summer resident from April 30 to September 20 in the deciduous growth of Upper Sonoran and Transition Zones in eastern Washington and in the prairies and along streams in southwestern Washington. They describe its summer range as north to Neah Bay, Blaine, San Juan Islands, Monument 83; east to Conconully, Swan Lake, Sprague, Dalkena, and Pullman; south to Cathlamet, Vancouver and Bly, Blue Mts., Prescott, Richland, and Rogersburg; and west to Neah Bay, Grays Harbor, and Long Beach. Jewett *et al.* (1953) also note that the yellow warbler was common in the willows and alders along the streamsof southeastern Washington and occurs also in brushy thickets. They state that its breeding range follows the deciduous timber into the mountains, where it porbably nests in suitable habitat to 3,500 or perhaps even to 4,000 feet – being common at Hart Lake in the Chelan region around 4,000 feet. They noted it was a common nester along the Burnt River, around the vicinity of Spokane, around Sylvan Lake, and along the shade trees along the streets of Walla Walla.

# Current

The yellow warbler breeds across much of the North American continent, from Alaska to Newfoundland, south to western South Carolina and northern Georgia, and west through parts of the southwest to the Pacific coast (AOU 1998). Browning (1994) recognized 43 subspecies; two of these occur in Washington, and one of them, *D.p. brewsteri*, is found in western Washington. This species is a long-distance migrant and has a winter range extending from western Mexico south to the Amazon lowlands in Brazil (AOU 1998). Neither the breeding nor winter ranges appear to have changed (Lowther *et al.* 1999).

The yellow warbler is a common breeder in riparian habitats with hardwood trees throughout the state at lower elevations. It is a locally common breeder along rivers and creeks in the Columbia Basin, where it is declining in some areas. Core zones of distribution in Washington are the forested zones below the subalpine fir and mountain hemlock zones, plus steppe zones other than the central arid steppe and canyon grassland zones, which are peripheral.

Figure 33. Breeding bird atlas data (1987-1995) and species distribution for yellow warbler (Washington GAP Analysis Project 1997).



Breeding

Figure 34 Yellow warbler breeding season abundance (from BBS data) (Sauer et al. 2003).

The yellow warbler breeds across much of the North American continent, from Alaska to Newfoundland, south to western South Carolina and northern Georgia, and west through parts of the southwest to the Pacific coast (AOU 1998).

#### **Non-Breeding**

This data is not readily available; however, the yellow warbler is a long-range neotropical migrant. Its winter range is from Northern Mexico south to Northern Peru.

# Yellow Warbler Status and Abundance Trends

# Status

Yellow warblers are demonstrably secure globally. Within the state of Washington, yellow warblers are apparently secure and are not of conservation concern (Altman 1999). **Trends** 

Yellow warbler is one of the more common warblers in North America (Lowther *et al.* 1999). Information from Breeding Bird Surveys indicates that the population is stable in most areas. Some subspecies, particularly in southwestern North America, have been impacted by degradation or destruction of riparian habitats (Lowther *et al.* 1999). Because the Breeding Bird Survey dates back only about 30 years, population declines in Washington resulting from habitat loss dating prior to the survey would not be accounted for by that effort.

# Factors Affecting Yellow Warbler Population Status

### **Key Factors Inhibiting Populations and Ecological Processes**

Habitat loss due to hydrological diversions and control of natural flooding regimes (e.g., dams) resulting in reduction of overall area of riparian habitat, conversion of riparian habitats, inundation from impoundments, cutting and spraying for ease of access to water courses, gravel mining, etc. Habitat degradation from: loss of vertical stratification in riparian vegetation, lack of recruitment of young cottonwoods, ash, willows, and other subcanopy species; stream bank stabilization (e.g., riprap) which narrows stream channel, reduces the flood zone, and reduces extent of riparian vegetation; invasion of exotic species such as reed canary grass and blackberry; overgrazing which can reduce understory cover; reductions in riparian corridor widths which may decrease suitability of the habitat and may increase encroachment of nest predators and nest parasites to the interior of the stand.

Hostile landscapes, particularly those in proximity to agricultural and residential areas, may have high density of nest parasites (brown-headed cowbird) and domestic predators (cats), and be subject to high levels of human disturbance.

Recreational disturbances, particularly during nesting season, and particularly in high-use recreation areas.

Increased use of pesticide and herbicides associated with agricultural practices may reduce insect food base.

#### **Out-of-Subbasin Effects and Assumptions**

No data could be found on the migration and wintering grounds of the yellow warbler. It is a long-distance migrant and as a result faces a complex set of potential effects during it annual cycle. Habitat loss or conversions is likely happening along its entire migration route (H. Ferguson, WDFW, pers. comm. 2003). Riparian management requires the protection of riparian shrubs and understory and the elimination of noxious weeds. Migration routes, corridors and wintering grounds need to be identified and protected just as its breeding areas. In addition to loss of habitat, the yellow warbler, like many wetland or riparian associated birds, faces increased pesticide use in the metropolitan areas, especially with the outbreak of mosquito born viruses like West Nile Virus.

#### References

- American Ornithologists' Union. 1998. Checklist of North American birds. Seventh edition. American Ornithologists' Union, Washington, D.C.
- Browning, M.R. 1994. A taxonomic review of Dendroica petechia (Yellow Warbler; Aves: Parulinae). Proceedings of the Biological Society of Washington 107:27-51.
- Campbell, R.W., N.K. Dawe, I. McTaggert-Cowan, J.M. Cooper, G.W. Kaiser [and there may be other authors]. In press [this is now published] The birds of British Columbia. Volume 4. Royal British Columbia Museum, Victoria, British Columbia, Canada.
- Gilligan, J., D. Rogers, M. Smith, and A. Contreras. 1994. Birds of Oregon. Cinclus Publishers, McMinnville, OR.
- Jewett, S.G., W.P. Taylor, W.T. Shaw, and J.W. Aldrich. 1953. Birds of Washington State. University of Washington Press, Seattle, WA. 767pp.
- Klimkiewicz, M.K., R.B. Clapp, and A.G. Futcher. 1983. Longevity records of North American birds: Remizidae through Parulinae. Journal of Field Ornithology 54:287-294.
- Lowther, P.E., C. Celada, N.K. Klein, C.C. Rimmer, and D.A. Spector. 1999. Yellow Warbler Dendroica petechia. Pages 1-32 in Poole, A. and F. Gill (editors), The birds of North America, No. 454. The Birds of North America, Inc., Philadelphia, PA.
- NHI (Northwest Habitat Institute). 2001. Interactive Biodiversity Information System. http://www.nwhi.org/ibis/subbasin/subs1.asp
- Radke, B.R. 1984. The nesting ecology of the yellow warbler on Malheur National Wildlife Refuge. File report, Malheur National Wildlife Refuge. 7 pp.
- Roberts, J.O.L. 1971. Survival among some North American wood warblers. Bird-Banding 42:165-184.
- Rolph, D.N. 1998. Assessment of neotropical migrant landbirds on McChord Air Force Base, Washington. Unpubl. rep. The Nature Conservancy of Washington, Seattle.
- Partners in Flight. 2001. Westside Lowlands and Valleys Bird Conservation Plan. http://community.gorge.net/natres/pif/con\_plans/west\_low/west\_low\_page1.html
- Sauer, J. R., J. E. Hines, and J. Fallon. 2003. The North American Breeding Bird Survey, Results and Analysis 1966 - 2002. Version 2003.1, <u>USGS Patuxent Wildlife Research Center</u>, Laurel, MD
- USGS Patuxent Wildlife Research Center. 2003. http://www.pwrc.usgs.gov/). http://www.mbrpwrc.usgs.gov/id/framlst/i6520id.html

#### 6.3.8 American Beaver

American Beaver (Castor Canadensis) K. Paul, USFWS.

#### Distribution

In Oregon, the American beaver can be found in suitable habitats throughout the state (Verts and Carraway 1998).

# Habitat

The beaver almost always is associated with riparian or lacustrine habitats bordered by a zone of trees, especially cottonwood and aspen (Populus), willow (Salix), alder (Alnus), and maple (Acer) (Verts and Carraway 1998). Small streams with a constant flow of water that meander through relatively flat terrain in fertile valleys and are subject to being dammed seem especially productive of beavers (Hill 1982, cited in Verts and Carraway 1998). Streams with rocky bottoms through steep terrain and more subject to wide fluctuations in water levels are less suitable to beavers. In large lakes with broad expanses subject to extensive wave action, beavers usually are restricted to protected inlets (Verts and Carraway 1998).

#### Harvest

Harvest of beavers in Oregon between 1969 and 1992 per 1,000 hectares in Union and Wallowa Counties were <1 and 1-10 respectively (ODFW, annual reports, cited in Verts and Carraway 1998).

#### Diet

Beavers are herbivorous. In summer, a variety of green herbaceous vegetation, especially aquatic species, is eaten (Jenkins and Busher 1979; Svendsen 1980, cited in Verts and Carraway 1998). In autumn and winter as green herbaceous vegetation disappears, beavers shift their diet to stems, leaves, twigs, and bark of many of the woody species that grow near the water (Verts and Carraway 1998). Bulbous roots of aquatic species also may be eaten in winter (Beer 1942, cited in Verts and Carraway 1998). Beavers cut mostly deciduous trees such as cottonwood, will, alder, maple, and birch, but in some regions, coniferous species may be used (Jenkins 1979, cited in Verts and Carraway 1998).

In southeastern Oregon, riparian-zone trees have been reduced or eliminated in many areas by browsing herbivores. However, comparison of growth of red willow (*Salix lasiandra*) in an area inaccessible to cattle but occupied by beavers with that in an area inaccessible to both cattle and beavers, indicated that beavers were not responsible for the deterioration. Although beavers harvested 82% of available stems annually, they cut them at a season after growth was completed and reserves were translocated to roots. Subsequent growth of cut willows increase exponentially in relation to the proportion of the stems cut by beavers (Kindschy 1985, cited in Verts and Carraway 1998).

#### Habits

Beavers, because of their ability to fell trees, dam streams (and irrigation ditches), dig canals, and tunnel into banks, and because of their taste for certain crops, doubtlessly have the greatest potential of any wild mammal in the state to affect the environment. Their economic value, both positive and negative, can be enormous, depending largely upon the point of view of those affected. However, the more subtle contributions such as to flood control, to maintenance of water flows, to fisheries management, and to soil conservation resulting from their activities, in the long term, may have the greatest economic value (Verts and Carraway 1998).

#### References

Beer, J. R. 1942. Notes on the winter food of beavers in the Palouse Prairies, Washington. Journal of Mammalogy, 23:444-445.

- Hill, E. P. 1982. Beaver: Castor Canadensis. Pp. 256-281, in Wild mammals of North America: biology, management, and economics (J. A. Chapman and G. A. Feldhamer, eds.). The Johns Hopkins University Press, Baltimore, 1147 pp.
- Jenkins, S. H. 1979. Seasonal and year-to-year differences in food selection by beavers. Oecologia, 44:112-116.
- Jenkins, S. H., and P. E. Busher. 1979. Castor Canadensis. Mammalian Species, 120:1-8.
- Kindschy, R. R. 1985. Response of red willow to beaver use in southeastern Oregon. The Journal of Wildlife Management, 49:26-28.
- Svendsen, G. E. 1980. Seasonal change in feeding patterns of beaver in southeastern Ohio. The Journal of Wildlife Management, 44:285-290.
- Verts, B. J., and L. N. Carraway. 1998. Land Mammals of Oregon. University of California Press, 668 pp.

#### 6.3.9 Bald Eagle

# Bald Eagle (Haliaeetus leucocephalus). Keith Paul, USFWS, La Grande, Oregon.

#### Introduction

Bald eagles in the lower 48 states were first protected in 1940 by the Bald Eagle Protection Act and then were federally listed as endangered in 1967. In 1995, the bald eagle was reclassified as threatened in all of the lower 48 States. The bald eagle was proposed for delisting on July 6, 1999; a decision on whether to delist the bald eagle is pending (64 FR 36453). No critical habitat has been designated for the bald eagle (USFWS 2003).

The bald eagle is one of eight species of sea-eagle (genus *Haliaeetus*) worldwide (Brown 1977). and the only sea eagle found throughout North America (Stalmaster 1987). Large size, wingspan of 6.6-8.0 ft (200-243 cm) (Stalmaster 1987), and the contrast of white head and tail, and yellow eyes, beak, and legs, to dark brown body and wings make the adult bald eagle one of our most distinctive raptors (Isaacs and Anthony 2003a).

# Bald Eagle Life History, Key Environmental Correlates, and Habitat Requirements Life History

As our national symbol, the bald eagle is widely recognized. Its distinctive white head and tail do not appear until the bird is four to five years old. These large powerful raptors can live for 30 or more vears in the wild and even longer in captivity (USFWS 2003).

# Diet

Bald eagles consume a variety of prey that varies by location and season. Prey are taken alive, scavenged, and pirated (Frenzel 1985, Watson et al. 1991). Fish were the most frequent prey among 84 species identified at nest sites in south-central Oregon, and a tendency was observed for some individuals or pairs to specialize in certain species (Frenzel 1985). Wintering and migrant eagles in eastern Oregon fed on large mammal carrion, especially road-killed mule deer, domestic cattle that died of natural causes, and stillborn calves, as well as cow afterbirth, waterfowl, ground squirrels, other medium-sized and small rodents, and fish. Proportions varied by month and location. Food habitats are unknown for nesting eagles over much of the state (Isaacs and Anthony 2003a).

# Reproduction

Bald eagles are most abundant in Oregon in late winter and early spring, because resident breeders (engaged in early nesting activities), winter residents, and spring transients are all present. Nest building and repair occur any time of year, but most often observed from February to June (Isaacs and Anthony unpublished data). Bald eagles are territorial when breeding but gregarious when not (Stalmaster 1987). They exhibit strong nest-site fidelity (Jenkins and Jackman 1993), but "divorce" has been documented (Frenzel 1985, Garrett et al 1993). Cooperative nesting by three adults was reported (Garcelon et al. 1995). Both sexes build the nest, incubate eggs, and brood and feed young (Stalmaster 1987). Egg laying occurs mid-February to late April; hatching late March to late May; and fledging late June to mid-Aug (Isaacs and Anthony unpublished data) (Isaacs and Anthony 2003a).

Bald eagles lay one to four eggs in late March or early April and both adults incubate the eggs for about 35 days until hatching. During the nest building, egg laying and incubating periods, eagles are extremely sensitive and will abandon a nesting attempt if there are excessive disturbances in the area during this time. The eaglets are able to fly in about three months and then, after a month, they are on their own. The first year is particularly difficult for young eagles. Only half may survive the first year due to disease, lack of food, bad weather, or human interference (USFWS 2003).

# Migration

Bald eagles can be resident vear-round where food is available; otherwise they will migrate or wander to find food. When not breeding, may congregate where food is abundant, even away from water (Stalmaster 1987). Migrants passing through Glacier National Park generally followed north-south flyways similar to those of waterfowl (McClelland et al. 1994). In contrast, juveniles and subadults form California traveled north to Oregon, Washington, and British Columbia in late summer and fall (D. K. Garcelon p.c., R. E. Jackman p.c.) (Isaacs and Anthony 2003a).

#### Mortality

Reviews of published literature (Harmata et al. 1999., Jenkins et al. 1999) suggested that survival varies by location and age; hatch-year survival was usually >60%, and survivorship increased with age to adulthood. However, recent work by Harmata et al. (1999) showed survival lowest among 3- and 4-year old birds (Isaacs and Anthony 2003a).

The major factor leading to the decline and subsequent listing of the bald eagle was disrupted reproduction resulting from contamination by organochlorine pesticides. Other causes of death in bald eagles have included shooting, electrocution, impact injuries, and lead poisoning (USFWS 2003).

# **Habitat Requirements**

# General

Bald eagles are generally associated with large bodies of water, but can occur in any habitat with available prey (Isaacs and Anthony 2003a).

#### **Nesting Habitat**

Bald eagles nest in forested areas near the ocean, along rivers, and at estuaries, lakes, and reservoirs (Isaacs and Anthony 2001). Consequently, shoreline is an important component of nesting habitat; 84% of Oregon nests were within 1 mi (1.6 km) of water (Anthony and Isaacs 1989). A nest in the Fort Rock Valley was the most distant from water at 18 mi (29 km) from the nearest shoreline (Isaacs and Anthony unpublished data). All nests observed in Oregon have been in trees, primarily Sitka spruce and Douglas-fir west of the Cascades and ponderosa pine, Douglas-fir, and sugar pine in eastern Oregon (Anthony and Isaacs 1989). Use of black cottonwood for nesting has increased recently as Columbia and Willamette River populations have increased. Bald eagles also nest in white fir, red fir, grand fir, incense-cedar, Oregon white oak, quaking aspen, and willow (Isaacs and Anthony unpublished data). Live trees are usually used for nest trees, although nests will continue to be used if the tree dies. Nest trees are usually large and prominent (Anthony et al. 1982). Large old trees have large limbs and open structure required for eagle access and nest territory. Some use has been made of artificial platforms placed in trees modified for Osprey (Witt 1996, Isaacs and Anthony unpublished data, R. Opp p.c.). Cliff nesting is thus for unknown, but possible, especially in sparsely forested areas of southeast Oregon (Isaacs and Anthony 2003a).

# Wintering Habitat

Wintering eagles in the Pacific Northwest perch on a variety of substrates; proximity to a food source is probably the most important factor influencing perch selection by bald eagles (Steenhof et al. 1980). Favored perch trees are invariably located near feeding areas, and eagles consistently use preferred branches (Stalmaster 1976). Most tree perches selected by eagles provide a good view of the surrounding area (Servheen 1975, Stalmaster 1976), and eagles tend to use the highest perch sites available (Stalmaster 1976) (USFWS 1986).

Eagles use a variety of tree species as perch sites, depending on regional forest types and stand structures. Dead trees are used by eagles in some areas because they provide unobstructed view and are often taller than surrounding vegetation (Stalmaster 1976). Artificial perches may be important to wintering bald eagles in situations where natural perches are lacking. Along the Columbia River in Washington, where perch trees are not available, eagles regularly use artificial perches, including both crossarm perches and a tripod perch (Fielder, p.c.) (USFWS 1986).

Habitat requirements for communal night roosting are different form those for diurnal perching. Communal roosts are invariably near a rich food resource and in forest stands that are uneven-aged and have at least a remnant of the old-growth forest component (Anthony et al. 1982). Close proximity to a feeding area is not the only requirement for night roosting sites, as there are minimum requirements for forest stand structure. In open areas, bald eagles also use cottonwoods and willows for night roosting (Isaacs and Anthony 1983). Most communal winter roosts used by bald eagles offer considerably more protection from the weather than diurnal habitat. Roost tree species and stand characteristics vary considerably throughout the Pacific Northwest (Anthony et al 1982) (USFWS 1986).

Isolation is an important feature of bald eagle wintering habitat. In Washington, 98% of wintering bald eagles tolerated human activities at a distance of 300 m (328 yards) (Stalmaster and Newman 1978). However, only 50% of eagles tolerated disturbances of 150 m (164 yards; USFWS 1986).

# **Bald Eagle Population and Distribution Distribution**

The bald eagle is a resident of North America, and can be found throughout Alaska, Canada, the contiguous U.S. (AOU 1998) as far south as Baja California Sur, Mexico (Henny et al. 1978), and as far west as the Aleutian Is., Alaska (Anthony et al. 1999) (Isaacs and Anthony 2003a). Historic

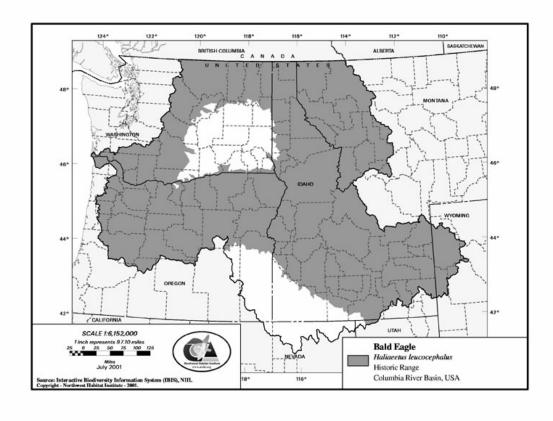


Figure 35. Bald eagle historic range in the Columbia River subbasin (IBIS 2003)

The status and distribution of bald eagle populations in the decades before World War II are poorly understood. Declines probably begin in some populations in the 19<sup>th</sup> century; other declines were probably not underway until the 1940's. Between 1947 and 1970, reproduction in most bald eagle populations declined drastically (Broley 1958, Sprunt et al. 1973), and the species disappeared form many parts of its breeding range (USFWS 1986).

Historical records provide evidence for the decline of bald eagles in the Pacific Northwest. Accounts by Baird (1858), Evermann (1886), Merrill (1888, 1897), Belding (1890), Bendire (1892), Woodcock (1902), Hall (1933a, 1933b), and Buechner (1953) document the abundance of bald eagles in the region during the late 19<sup>th</sup> century. Later records suggest that a population decline may have occurred at the beginning of the twentieth century (Bowles 1906, Dawson and Bowles 1909, Kitchin 1939). These suspected declines are difficult to quantify, however, because no intensive surveys were conducted until the latter part of the twentieth century. In some cases, historical records have confirmed the disappearance of breeding eagles form parts of their former range. Breeding populations of bald eagles in Oregon and Washington are still widely distributed, but historical information suggests significant declines and changes in distribution (USFWS 1986).

Current

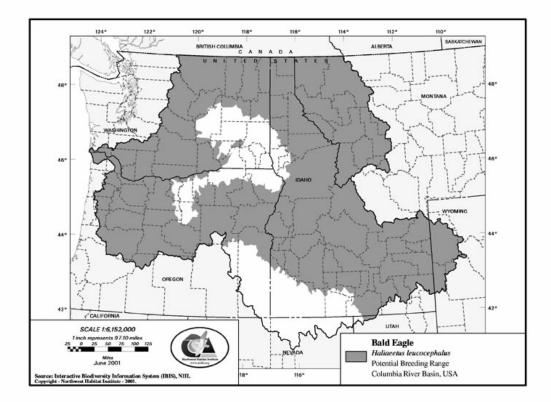


Figure 36. Bald eagle current breeding range in the Columbia River subbasin (IBIS 2003)

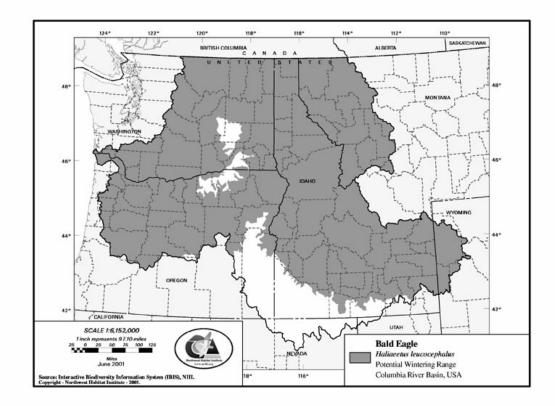


Figure 37. Bald Eagle Current Wintering Range (IBIS 2003)

In Oregon, the bald eagle nested in 32 of 36 counties. Those counties where breeding did not occur include Sherman, Gilliam, Morrow, and Malheur counties (Isaacs and Anthony 2001). Bald eagles can be found throughout the state during non-breeding. Variation locally in number of eagles and timing of peak abundance is due to weather and food supply. Eagles are very common in winter and early spring in the Klamath (Keister et al. 1987) and Harney (Garrett et al. 1988) basins, Columbia River estuary (Garrett et al. 1988), and L. Billy Chinook (Concannon 1998); common in winter and early spring at Hells Canyon, Oxbow, and Brownlee reservoirs, and along the Wallowa and Grande Ronde Rivers (Isaacs et al. 1992), the Crooked River Valley above Prineville Reservoir (Isaacs et al. 1993), the south end of the Willamette Valley (Isaacs unpublished data), the John Day River above Service Creek (Isaacs et al. 1996), the Columbia River in Lower Valley (Isaacs unpublished data), the Columbia River in the Umatilla National Wildlife Refuge area (Isaacs unpublished data), Goose Lower Valley (Isaacs unpublished data), Summer Lake and Chewaucan River downstream of Paisley (R.L. Madigan p.c.), and at Sauvie I. (Isaacs unpublished data); common in fall at Wickiup Reservoir (Isaacs unpublished data, G.J. Niehuser p.c.) and Odell Lake (Crescent Ranger District 1998) (Isaacs and Anthony 2003a).

An understanding of population structure, abundance, and distribution is complicated by multiple age classes, breeding status, nesting chronology, origin and movements of individuals, local and regional distribution and abundance of prey, local and regional weather, and season. For example, native and non-native juveniles (<1 yr old), subadults (1-4 yr old), and nonbreeding adults, and breeding adults can all occur in the same area (e.g., Klamath Basin) in winter and early spring (Isaacs and Anthony 2003a).

#### **Bald Eagle Population, Status, and Abundance Trends**

#### **Population Status and Conservation**

By 1940, the bald eagle had "become rather an uncommon bird" except along the coast and Columbia River, and in Klamath Co. (Gabrielson and Jewett 1940). Habitat loss (cutting of nest trees) and direct persecution (shooting, trapping, poisoning), probably caused a gradual decline prior to 1940. Between 1945 and 1974 over 4.5 million acres (1.8 million ha) of National Forest in Oregon were sprayed with DDT (Henny and Nelson 1981). Undocumented quantities were also applied on private forests and agricultural crops, and for mosquito control around municipalities. Consequently, the deleterious effects of DDT on reproduction (Stalmaster 1987) joined habitat loss and direct persecution as causes of decline through the early 1970's when the population may have reached its historical low. By then, nesting pairs were extirpated in northeastern Oregon (Isaacs and Anthony 2001), where applications of DDT on National Forest land were common and widespread (Henny and Nelson 1981) (Isaacs and Anthony 2003a).

The bald eagle was declared threatened in Oregon, Washington, Michigan, Minnesota, Wisconsin, and Florida, and endangered in the other 43 contiguous states in 1978 under the federal Endangered Species Act (ESA) because of declining number of nesting pairs and reproductive problems caused by environmental contaminants (USDI 1978). The recovery plan for the Pacific states was completed in 1986 (USFWS 1986b). The bald eagle was listed as threatened under the Oregon ESA in 1987 (Marshall et al. 1996). Listing resulted in protection of eagle habitat and restriction on human activities near nest and roost sites. Site-specific planning was recommended for nest and roost protection (USFWS 1986). Forest management in nesting (Arnett et al. 2001) and roosting (DellaSala et al. 1998) habitat proved useful when declining forest health or fire danger threatened nest and roost trees. Habitat protection and management, the ban on use of DDT (Greier 1982) and reduced direct persecution due to education were followed by a recent population increase. Improved nesting success and a population increase led to a 1999 proposal to delist federally (USDI 1999). Oregon also may propose to delist the species (Isaacs and Anthony 2003a).

The upward population trend could reverse if the species is delisted without maintaining habitatprotection measures implemented under the ESA (e.g., USFS and BLM special habitat management for bald eagles, Oregon Forest Practices Rules protecting bald eagle sites on nonfederal forest land, and local zoning laws that protect wildlife habitat). Habitat degradation and a population decline could go undetected if monitoring of nesting and wintering populations is not continued. Contaminants have been implicated in reduced productivity of nesting pairs on the Columbia River downstream of Portland (Anthony et al. 1993, Buck 1999) and warrant continued monitoring (Isaacs and Anthony 2003a).

#### Midwinter Bald Eagle Count

Each January, the U.S. Geological Survey, Forest and Rangeland Ecosystem Science Center's Snake River Field Station (SRFS) coordinates the Midwinter Bald Eagle Survey, in which several hundred individuals count eagles along standard, non-overlapping survey routes.

Nationwide counts of eagles were coordinated by the National Wildlife Federation from 1979 until 1992, when the Raptor Research and Technical Assistance Center (now SRFS) assumed responsibility for overseeing the count. Initial objectives of the survey were to establish an index to the total wintering Bald Eagle population in the lower 48 states, to determine eagle distribution during a standardized survey period, and to identify previously unrecognized areas of important winter habitat. In 1986, Millsap (Wildl. Soc. Bull. 14:433-440) reported results of the midwinter survey from 1979 through 1986.

As summarized in Steenhof et al. (2002), mid-winter population trends from 1986-2000 for the Pacific Northwest are: Oregon (+1.4%), Washington (+4.6%), Idaho (+1.9).

\*For more specific data (by route), see: <u>http://ocid.nacse.org/qml/nbii/eagles/</u>

Bald Eagle Nest Locations and History of Use in Oregon and the Washington portion of the Columbia River Recovery Zone, 1971 through 2003

# Compiled by Frank B. Isaacs and Robert G. Anthony, 2003b

- <u>Highlights</u>
  - The 2003 survey year was the 26<sup>th</sup> year of bald eagle nest site surveys in Oregon (OR) and the Washington (WA) portion of the Columbia River Recovery Zone (CRRZ).
  - History of bald eagle use has been compiled for a total of 1,303 nest trees (1,173 in OR, 130 in WA) at 502 nest sites (456 in OR, 46 in WA). Bald eagle nests have been discovered in 33 of 36 (92%) counties in OR, and 6 of 7 counties in the WA portion of the CRRZ. Counties in OR with no reported nests are Sherman, Gilliam, and Morrow. The first nest tree for Malheur County, Oregon was discovered this year. There are no nests known in the Benton County, WA portion of the study area.
  - 77 previously unknown nest trees were documented (68 in OR, 9 in WA); 25 were at 23 previously unknown breeding territories (21 at 19 in OR, 4 at 4 in WA), and 52 (47 in OR, 5 in WA) were at previously known territories.
  - 458 of 490 (416 of 444 in OR, 42 of 46 in WA) sites surveyed (93%) were occupied by bald eagles. 466 nestlings (430 in OR, 36 in WA) were observed at 445 occupied sites (405 in OR, 40 in WA) where nesting outcome was determined. 5,199 eaglets have been counted at nests in OR since 1971.
  - Nesting outcome was 1.06 young per occupied site in OR and 0.90 in WA, resulting in 5-year productivity of 1.03 young per occupied site for OR and 0.94 for WA. This is the second year in a row that the 5-year productivity for OR has been greater than the recovery goal of 1.00.
  - Nesting success was 64% in OR and 52% in WA, resulting in 5-year nesting success of 64% in OR and 58% in WA. Young/successful site was 1.65 in OR and 1.71 in WA. Three nestlings were observed at 7 sites in OR and 1 site in WA.
  - Nesting success for Recovery Zones with at least 5 occupied sites was highest in Recovery Zone 9 (Blue Mountains) with 1.62 young per occupied site, and was lowest in Recovery Zone 22 (Klamath Basin) with 0.94 young per occupied site. 1.0 young per occupied site in the CRRZ in 2003 was ≥1.0 for the second year in a row.
  - Net increase in the OR population was 3.7% for 2003. Annual increase averaged 7.4% from 1980-2001; the increase in 2002 was 2.0%. Reasons for the relatively low increase the past 2 years are unknown. Population growth may be slowing, or survey effort has not been sufficient to document eagles nesting in new areas. Data gathered during the next two nesting seasons should help determine the trend.
  - Six nest trees at six nest sites burned in wildfires in July and August.

Additional information on nest locations is available.

# **Factors Affecting Bald Eagle Population Status**

# **Key Factors Inhibiting Populations and Ecological Processes**

Currently, loss of habitat and human disturbance are still potential threats. Habitat loss results from the physical alteration of habitat as well as from human disturbance associated with development or

recreation (i.e., hiking, camping, boating, and ORV use). Activities that can and have negatively impacted bald eagles include logging, mining, recreation, overgrazing (particularly in riparian habitats), road construction, wetland filling, and industrial development. These activities, as well as suburban and vacation home developments are particularly damaging when they occur in shoreline habitats. Activities that produce increased siltation and industrial pollution can cause dissolved oxygen reductions in aquatic habitats, reduction s in bald eagle fish prey populations followed by reductions in the number of eagles. Not all developments in floodplain habitats are detrimental to bald eagles, as some reservoirs and dams have created new habitat with dependable food supplies (USFWS 2003).

Although habitat loss and residual contamination remain a threat to the bald eagle's full recovery, breeding populations in most areas of the country are making encouraging progress. The following continue to be important conservation measures (USFWS 2003):

- 1. Avoid disturbance to nests during the nesting season: January August.
- 2. Avoid disturbance to roosts during the wintering season: November March.
- 3. Protect riparian areas from logging, cutting, or tree clearing.
- 4. Protect fish and waterfowl habitat in bald eagle foraging areas.
- 5. Development of site-specific management plans to provide for the long-term availability of habitat.

#### References

- American Ornithologists' Union (AOU). 1998. Check-list of North American birds. 7<sup>th</sup> edition. American Ornithologists' Union, Baltimore, MD.
- Anthony, R. G., and F. B. Isaacs. 1989. Characteristics of Bald Eagle nest sites in Oregon. Journal of Wildlife Management 53: 148-159.
- Anthony, R. G., R. L. Knight, G. T. Allen, B. R. McClelland, and J. I. Hodges. 1982. Habitat use by nesting and roosting bald eagles in the Pacific Northwest. Trans. N. Am. Wildlife Nat. Res. Conference 47: 332-342.
- Anthony, R. G., M. G. Garrett, and C. A. Schuler. 1993. Environmental contaminants in Bald Eagles in the Columbia River estuary. Journal of Wildlife Management 57:10-19.
- Anthony, R. G., A. K. Miles, J. A. Estes, and F. B. Isaacs. 1999. Productivity, diets, and environmental contaminants in nesting Bald Eagles from the Aleutian archipelago. Environmental Toxicologists and Chemists 18: 2054-2062.
- Arnett, E. B., R. J. Anderson, C. Sokol, F. B. Isaacs, R. G. Anthony, and W. P. Erickson. 2001. Relationships between nesting Bald Eagles and selective logging in southcentral Oregon. Wildlife Society Bulletin 29: 795-803.
- Baird, S. F. 1858. Explorations and surveys for a railroad route from the Mississippi River to the Pacific Ocean. War Department Vol. IX. Birds. Washington, D.C.
- Belding, L. 1890. Land birds of the Pacific District. California Academy of Sciences. Occasional paper 2.
- Bendire, C. E. 1892. Life histories of North American birds. U.S. Natl. Mus. Spec. Bulletin 1.
- Bowles, J. H. 1906. A list of the birds of Tacoma, Washington, and vicinity. Auk 23:138-148.
- Broley, C. L. 1958. The plight of the American bald eagle. Audubon 60:162-163.

Brown, L. 1977. Eagles of the world. Universe Books, New York.

- Buck, J. 1999. Changes in productivity and environmental contaminants in Bald Eagles nesting along the lower Columbia River. Final Report, U.S. Fish and Wildlife Service, Portland, OR.
- Buechner, M. K. 1953. Some biotic changes in the state of Washington, particularly during the century 1853-1953. Res. Stud. State Coll. Wash. 21:154-192.
- Concannon, G. 1998. 1988-1998 wildlife studies summary report, Pelton Round Butte Hydroelectric Project, FERC NO. 2030. Portland General Electric Co., Portland, OR.
- Crescent Ranger District. 1998. Odell Lake Bald Eagle surveys 1998. Unpublished report, Crescent Ranger District, Deschutes National Forest, Crescent, OR.

- Dawson, W. L. and J. H. Bowles. 1909. The birds of Washington. Volume II. Occidental Publ. Co., Seattle, WA.
- Dellasala, D. A., R. G. Anthony, T. A. Spies, and K. A. Engel. 1998. Management of Bald Eagle communal roosts in fire-adapted mixed-conifer forests. Journal of Wildlife Management 62: 322-333.
- Evermann, B. W. 1886. A list of the birds observed in Ventura County, California. Auk 5: 344-351.
- Frenzel, R. W. 1985. Environmental contaminants and ecology of Bald Eagles in southcentral Oregon. Ph.D. dissertation, Oregon State University, Corvallis.
- Gabrielson, I. N., and S. G. Jewett. 1940. Birds of Oregon. Oregon State College, Corvallis. (Reprinted in 1970 as Birds of the Pacific Northwest by Dover Publishing, New York).
- Garcelon, D. K. President, Institute for Wildlife Research, Arcata, CA.
- Garcelon, D. K., G. L. Slater, and C. D. Danilson. 1995. Cooperative nesting by a trio of Bald Eagles. Journal of Raptor Research 29:210-213.
- Garrett, M. G., R. G. Anthony, J. W. Watson, and K. McGarigal. 1998. Ecology of Bald Eagles on the lower Columbia River. Final report, U.S. Army Corps of Engineers, Portland, OR. Contract No. DACW57-84-C-0071.
- Grier, J. W. 1982. Ban of DDT and subsequent recovery of reproduction in Bald Eagles. Science 218: 1232-1235.
- Hall, F. S. 1933a. Studies in the history of ornithology in the State of Washington (1792-1932) with special reference to the discovery of new species. Murrelet 14: 27-36.
- Hall, F.S. 1933b. Studies in the history of ornithology in the State of Washington (1792-1932) with special reference to the discovery of new species. Part II. Murrelet 14: 55-77.
- Harmata, A. R., G. J. Montopoli, B. Oakleaf, P. J. Harmata, and M. Restani. 1999. Movements and survival of Bald Eagles banded in the Greater Yellowstone Ecosystem. Journal of Wildlife Management 63:781-793.
- Henny, C. J., D. W. Anderson, and C. E. Knoder. 1978. Bald Eagles nesting in Baja California. Auk 95: 424.
- Henny, C. J., and M. W. Nelson. 1981. Decline and present status of Peregrine Falcons in Oregon. Murrelet 62: 43-53.
- IBIS. 2003. Interactive Biodiversity Information System (http://ibis.nwhi.org), Northwest Habitat Institute, Corvallis, OR.
- Isaacs, F. B., and R. G. Anthony. 1983. Ecology of wintering bald eagles in the Harney Basin, Oregon, 1982-1983. Report for U.S. Dept. of Interior, Bureau of Land Management, Burns, OR. Unpublished Manuscript 21 pp.
- Isaacs, F. B., and R. G. Anthony. 2001. Bald Eagle nest locations and history of use in Oregon and the Washington portion of the Columbia River Recovery Zone, 1972 through 2001. Unpublished report, Oregon Cooperative Fish and Wildlife Resources Unit, Oregon State University, Corvallis.
- Isaacs, F. B., and R. G. Anthony. 2003a. Bald Eagle. Pp. 140-144 *in* Birds of Oregon: A General Reference. D.B. Marshall, M.G. Hunter, and A.L. Contreras, Eds. Oregon State University Press, Corvallis, OR.
- Isaacs, F. B., and R. G. Anthony. 2003b. Bald Eagle nest locations and history of use in Oregon and the Washington portion of the Columbia River Recovery Zone, 1971 through 2003, Oregon Cooperative Fish and Wildlife Resources Unit, Oregon State University, Corvallis.
- Isaacs, F. B., R. G. Anthony, M. Vander Heyden, C. D. Miller, and W. Weatherford. 1996. Habits of Bald Eagles wintering along the upper John Day River, Oregon. Northwest Science 70:1-9.
- Isaacs, F. B., R. Goggans, R. G. Anthony, and T. Bryan. 1993. Habits of Bald Eagles wintering along the Crooked River, Oregon. Northwest Science 67: 55-62.
- Isaacs, F. B., S. L. Reed, E. R. Reed, and R. G. Anthony. 1992. Habits of Bald Eagles wintering in northeastern Oregon and adjacent areas of Washington and Idaho. Unpublished report, Oregon Coop. Wildl. Res. Unit, Oregon State University, Corvallis.

- Jackman, Ron E. Wildlife Biologist, Predatory Bird Research Group, University of California, Santa Cruz, CA.
- Jenkins, J. M., and R. E. Jackman. 1993. Mate and nest site fidelity in a resident population of Bald Eagles. Condor 95: 1053-1056.
- Jenkins, J. M., R. E. Jackman, and W. G. Hunt. 1999. Survival and movements of immature bald eagles fledged in northern California. Journal of Raptor Research 33:81-86.
- Keister, G. P., Jr., R. G. Anthony, and E. J. O'Neill. 1987. Use of communal roosts and foraging areas by Bald Eagles wintering in the Klamath Basin. Journal of Wildlife Management 51:415-420.
- Kitchin, E. A. 1939. A distributional checklist of the birds of Mount Rainier National Park. Murrelet 20: 27-37.
- Madigan, Richard L. Biologist, Oregon Department of Fish and Wildlife, Summer L. WA, Summer L. OR.
- Marshall, D. B., M. W. Chilcote, and H. Weeks. 1996. Species at risk: sensitive, threatened and endangered vertebrates of Oregon, 2<sup>nd</sup> ed. Oregon Department of Fish and Wildlife, Portland, OR.
- McClelland, B. R., L. S. Young, P. T. McClelland, J. G. Crenshaw, H. L. Allen, and D. S. Shea. 1994. Migration ecology of Bald Eagles from autumn concentrations in Glacier National Park, Montana. Wildlife Monographs 125.
- Merrill, J. C. 1888. Notes on the birds of Fort Klamath, Oregon. Auk 5: 139-146.
- Merrill J. C. 1897. Birds of Fort Sherman, Idaho. Auk 14:347-357.
- Niehuser, Jerry. Volunteer eagle observer, Oregon Eagle Foundation, Bend, OR.
- Opp, Ralph R. Retired, Oregon Dept. Fish and Wildlife, Klamath Falls, OR.
- Servheen, C. W. 1975. Ecology of the wintering bald eagles on the Skagit River, Washington. M.S. Thesis. University of Washington, Seattle. 96 pp.
- Sprunt, A., IV, W. B. Robertson, Jr., S. Postupalsky, R. J. Hensel, C. E. Knoder, and f. J. Ligas. 1973. Comparative productivity of six bald eagle populations. Trnas. N. Am. Wildl. Nat. Res. Conf. 38:96-105.
- Stalmaster, M. V. 1976. Winter ecology and effects of human activity on bald eagles in the Nooksack River Valley, Washington. M.S. Thesis. West Washington State College, Bellingham, WA. 100 pp.
- Stalmaster, M. V. 1987. The Bald Eagle. Universe Books, New York.
- Stalmaster, M. V. and J. R. Newman. 1978. Behavioral responses of wintering bald eagles to human activity. Journal of Wildlife Management 43:506-513.
- Steenhof, K., L. Bond, K.K. Bates and L.L. Leppert. 2002. Trends in midwinter counts of Bald eagles in the contiguous United States, 1986-2000. Bird Populations 6:21-32.
- United State Department of the Interior (USDI). 1978. Determinations of certain Bald Eagle populations as endangered or threatened. Federal Register 43: 6230-6233.
- United State Department of the Interior (USDI). 1999. Endangered and threatened wildlife and plants; proposed rule to remove the Bald Eagle in the lower 48 states from the list of endangered and threatened wildlife. Federal Register 64: 36453-36464.
- United States Fish and Wildlife Service (USFWS). 1986. Recovery Plan for the Pacific Bald Eagle. USFWS, Portland, Oregon.
- United States Fish and Wildlife Service (USFWS). 2003. Oregon Fish and Wildlife Office website, Bald Eagle fact sheet: http://oregonfwo.fws.gov/EndSpp/FactSheets/Birds/BaldEagle.dwt.
- Watson, J. W., M. G. Garrett, and R. G. Anthony. 1991. Foraging ecology of Bald Eagles in the Columbia River estuary. Journal of Wildlife Management 55: 492-499.
- Witt, J. W. 1996. Long-term population monitoring of Osprey along the Umpqua River in western Oregon. Journal of Raptor Research 30: 62-69.
- Woodcock, A. R. 1902. An annotated list of the birds of Oregon. Oregon Agric. Exp. Sta. Bull. 68. 119 pp.

# 6.3.10 Columbia Spotted Frog

# Columbia Spotted Frog (*Rana luteiventris*). Keith Paul, USFWS, La Grande, Oregon. Introduction

The Columbia spotted frog (CSF) is olive green to brown in color, with irregular black spots. They may have white, yellow, or salmon coloration on the underside of the belly and legs (Engle 2004). The hind legs are relatively short relative to body length and there is extensive webbing between the toes on the hind feet. The eyes are upturned (Amphibia Web 2004). Tadpoles are black when small, changing to a dark then light brown as they increase in size. CSFs are about one inch in body length at metamorphosis (Engle 2004). Females may grow to approximately 100 mm (4 inches) snout-to-vent length, while males may reach approximately 75 mm (3 inches) snout-vent length (Nussbaum et al. 1983; Stebbins 1985; Leonard et al. 1993).

# Columbia Spotted Frog Life History, Key Environmental Correlates, and Habitat Requirements

# Life History

# Diet

The CSF eats a variety of food including arthropods (e.g., spiders, insects), earthworms and other invertebrate prey (Whitaker et al. 1982). Adult CSFs are opportunistic feeders and feed primarily on invertebrates (Nussbaum et al. 1983). Larval frogs feed on aquatic algae and vascular plants, and scavenged plant and animal materials (Morris and Tanner 1969).

In a study by Whitaker et al. (1982) in Grant County, OR (Blue Mountains) CSFs ate a wide variety of food items covering 98 food categories. Seventy-three categories consisted of insect materials, which represented 90.7% of the food by volume. Other invertebrates formed seven categories, and plant material formed three categories, representing 3.9% of the total volume. Frogs from the four variously managed sites displayed different dietary habits, indicating that land management practices may have caused changes in the abundance or composition of local insect populations.

# Reproduction

The timing of breeding varies widely across the species range owing to differences in weather and climate, but the first visible activity begins in late winter or spring shortly after areas of ice-free water appear at breeding sites (Licht 1975; Turner 1958; Leonard et al 1996). Breeding typically occurs in late March or April, but at higher elevations, breeding may not occur until late May or early June (Amphibia Web 2004). Great Basin population CSFs emerge from wintering sites soon after breeding sites thaw (Engle 2001).

Adults exhibit a strong fidelity to breeding sites, with oviposition typically occurring in the same areas in successive years. Males arrive first, congregating around breeding sites, periodically vocalizing "advertisement calls" in a rapid series of 3-12 "tapping" notes that have little carrying power (Davidson 1995; Leonard et al. 1996). As a female enters the breeding area, she is approached by and subsequently pairs with a male in a nuptial embrace referred to as amplexus. From several hours to possibly days later, the female releases her complement of eggs into the water while the male, still clinging to the female, releases sperm upon the ova (Amphibia Web 2004). Breeding is explosive (as opposed to season-long), occurring only in the

first few weeks following emergence (USFWS 2002a). After breeding is completed, adults often disperse into adjacent wetland, riverine and lacustrine habitats (Amphibia Web 2004).

CSF's have a strong tendency to lay their eggs communally and it is not uncommon to find 25 or more egg masses piled atop one another in the shallows (Amphibia Web 2004). Softball-sized egg masses are usually found in groups, typically along northeast edges of slack water amongst emergent vegetation (USFWS 2002a). After a few weeks thousands of small tadpoles emerge and cling to the remains of the gelatinous egg masses. Newly-hatched larvae remain clustered for several days before moving throughout their natal site (USFWS 2002a). In the Columbia Basin tadpoles may grow to 100 mm (4 in) total length prior to metamorphosing into froglets in their first summer or fall. At high-elevation montane sites, however, tadpoles barely reach 45 mm (1.77 in) in total length prior to the onset of metamorphosis in late fall (Amphibia Web 2004). As young-of-the-year transform, many leave their natal sites and can be found in nearby riparian corridors (USFWS 2002a).

Females may lay only one egg mass per year; yearly fluctuations in the sizes of egg masses are extreme (Utah Division of Wildlife Resources 1998). Successful egg production and the viability and metamorphosis of CSF's are susceptible to habitat variables such as temperature, depth, and pH of water, cover, and the presence/absence of predators (e.g., fishes and bullfrogs) (Morris and Tanner 1969; Munger et al. 1996; Reaser 1996).

# Migration

David Pilliod observed movements of approximately 2,000 m (6,562 ft) linear distance within a basin in montane habitats (Reaser and Pilliod, in press). Pilliod et al. 1996 (in Koch et al. 1997) reported that individual high mountain lake populations of *R. luteiventris* in Idaho are actually interdependent and are part of a larger contiguous metapopulation that includes all the lakes in the basin. In Nevada, Reaser (1996; in Koch et al. 1997) determined that one individual of R. luteiventris traveled over 5 km (3.11 mi) in a year (NatureServe 2003).

In a three-year study of R. luteiventris movement within the Owyhee Mountain subpopulation of the Great Basin population in southwestern Idaho, Engle (2000) PIT-tagged over 1800 individuals but documented only five (of 468) recaptures over 1,000 m (3,281 ft) from their original capture point. All recaptures were along riparian corridors and the longest distance between capture points was 1,765 m (5,791). Although gender differences were observed, 88 percent of all movement documented was less than 300 m (984 ft) from the original capture point (NatureServe 2003).

Though movements exceeding 1 km (0.62 mi) and up to 5 km (3.11 mi) have been recorded, these frogs generally stay in wetlands and along streams within 0.6 km (0.37 mi) of their breeding pond (Turner 1960, Hollenbeck 1974, Bull and Hayes 2001). Frogs in isolated ponds may not leave those sites (Bull and Hayes 2001) (NatureServe 2003).

In the Toiyabe Range in Nevada, Reaser (2000) captured 887 individuals over three years, with average mid-season density ranging from 2 to 24 frogs per 150 m (492 ft) of habitat (NatureServe 2003).

# Mortality

Based on recapture rates in the Owyhee Mountains, some individuals live for at least five years. Skeletochronological analysis in 1998 revealed a 9-year old female (Engle and Munger 2000).

Mortality of eggs, tadpoles, and newly metamorphosed frogs is high, with approximately 5% surviving the first winter (David Pilliod, personal communication, cited in Amphibia Web 2004).

# **Habitat Requirements**

# General

This species is relatively aquatic and is rarely found far from water. It occupies a variety of still water habitats and can also be found in streams and creeks (Hallock and McAllister 2002). CSF's are found closely associated with clear, slow-moving or ponded surface waters, with little shade (Reaser 1997). CSF's are found in aquatic sites with a variety of vegetation types, from grasslands to forests (Csuti 1997). A deep silt or muck substrate may be required for hibernation and torpor (Morris and Tanner 1969). In colder portions of their range, CSF's will use areas where water does not freeze, such as spring heads and undercut streambanks with overhanging vegetation (IDFG et al. 1995). CSF's may disperse into forest, grassland, and brushland during wet weather (NatureServe 2003). They will use stream-side small mammal burrows as shelter. Overwintering sites in the Great Basin include undercut banks and spring heads (Blomquist and Tull 2002).

# Breeding

Reproducing populations have been found in habitats characterized by springs, floating vegetation, and larger bodies of pooled water (e.g., oxbows, lakes, stock ponds, beaver-created ponds, seeps in wet meadows, backwaters) (IDFG et al. 1995; Reaser 1997). Breeding habitat is the temporarily flooded margins of wetlands, ponds, and lakes (Hallock and McAllister 2002). Breeding habitats include a variety of relatively exposed, shallow-water (<60 cm), emergent wetlands such as sedge fens, riverine over-bank pools, beaver ponds, and the wetland fringes of ponds and small lakes. Vegetation in the breeding pools generally is dominated by herbaceous species such as grasses, sedges (Cares spp.) and rushes (Juncus spp.) (Amphibia Web 2004).

# **Columbia Spotted Frog Population and Distribution**

# Distribution

Populations of the CSF are found from Alaska and British Columbia to Washington east of the Cascades, eastern Oregon, Idaho, the Bighorn Mountains of Wyoming, the Mary's, Reese, and Owyhee River systems of Nevada, the Wasatch Mountains, and the western desert of Utah (Green et al. 1997). Genetic evidence (Green et al. 1996) indicates that Columbia spotted frogs may be a single species with three subspecies, or may be several weakly-differentiated species.

The FWS recognizes four distinct population segments (DPS) based on disjunct distribution: the Wasatch Front DPS (Utah), West Desert DPS (White Pine County, NV and Toole County Utah), Great Basin DPS (southeast Oregon, southwest Idaho, and northcentral/northeast Nevada), and the Northern DPS (includes northeastern Oregon, eastern Washington, central and northern parts of Idaho, western Montana, northwestern Wyoming, British Columbia and Alaska) (C. Mellison, J. Engle, pers. comm., 2004).

There is still some uncertainty about whether the northeast Oregon frogs and the southeastern Washington frogs are part of the Great Basin or Northern population. This group of frogs (Blue and Wallowa Mountains) is isolated from the Great Basin population based on geography. Their habitat in the Blue and Wallowa Mountains is more like that of the Northern

population (montane) than the Great Basin (high desert). Until more genetic work is completed, this account will refer to the Blue and Wallowa Mountain populations as part of the Northern DPS.

Two populations of CSFs are found within the Columbia River Basin: Northern DPS and Great Basin DPS. The Great Basin DPS is further divided into five subpopulations: southeastern Oregon, Owyhee, Jarbidge-Independence, Ruby Mountains, and Toiyabe (J. Engle, C. Mellison, pers. comm., 2004). Of the five subpopulations, only the eastern Oregon, Owyhee, and the Jarbidge-Independence occur in the Columbia River subbasin.

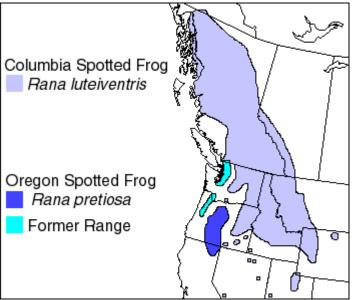
# Historic

The historic range of the spotted frog includes Alaska, California, Idaho, Montana, Nevada, Oregon, Utah, Washington, Wyoming, and Alberta and British Columbia, Canada (Turner and Dumas 1972, Nussbaum et al. 1983, Hovingh 1986).

In Alaska, the historic distribution was restricted to southeast Alaska (Hodge 1976). Historic distributions in California include the Warner Mountains in Modoc County and a few locations in Lassen and Siskiyou County (Storer 1925). In Idaho, the historic range primarily occurred in the northern and central part of the state, where it is still considered common (Dumas 1964, 1966; Nussbaum et al. 1983), with scattered populations in the southwestern portion of the state. In Montana, the historical distribution occurred in the intermountain region of western Montana and extended east to the Rocky Mountain Front (Black 1969). The historical distribution in Nevada consisted of the north-central region of the state. In Oregon, spotted frogs were reported to have occurred throughout much of the state (Dumas 1966, Shay 1973, Marshall 1992). In Utah between 1930 and 1977, spotted frogs where recorded from 25 locations in Sanpete, Juab, Utah, Salt Lake, Wasatch, and Summit Counties and various locations along the western Utah/Nevada border (Utah Department of Natural Resources 1991). In Washington, spotted frogs were historically abundant throughout western Washington, including the Cascades and portions of eastern Washington. In Wyoming, the historical range included the northwest part of the state. In Canada, the spotted frog was historically found throughout British Columbia and the western edge of Alberta (USFWS 1992).

Historic range of the Northern population is most likely similar to that of the current range. Moving south into the southern populations (Great Basin, Wasatch Front, and West Desert) the range was most likely larger in size. Due to habitat loss and alteration, fragmentation, water diversion, dams, and loss of beaver the current distribution and abundance of CSF and suitable habitat has dramatically decreased.

# Current



USGS, Northern Prairie Wildlife Research Center; range acquired from Green et al. 1997.

# Wasatch Front DPS

Spotted frog populations in Utah represent the southern extent of the species range (Stebbins 1985). The Wasatch Front population occurs in isolated springs or riparian wetlands in Juab, Sanpete, Summit, Utah, and Wasatch counties in Utah. These counties are located within the Bonneville Basin of Utah. The Bonneville Basin encompasses the area that was covered by ancient Lake Bonneville and which, today, lies within the Great Basin province. The largest known concentration is currently in the Heber Valley; the remaining six locations are Jordanelle/Francis, Springville Hatchery, Holladay Springs, Mona Springs Complex/Burraston Ponds, Fairview, and Vernon (USFWS 2002b).

# West Desert DPS

The West Desert spotted frog population occurs mainly in four large spring complexes. One new population, Vernon, was recently discovered in the eastern-most portion of the West Desert geographic management unit (GMU). CSFs in the West Desert DPS can be found along the eastern border of White Pine County, NV and Toole County, Utah. Populations have been extirpated from the northern portions of the West Desert range (USFWS 2002b).

# Northern DPS

The Northern DPS includes northeastern Oregon, eastern Washington, central and northern parts of Idaho, western Montana, northwestern Wyoming, British Columbia and Alaska (J. Engle, C. Mellison, pers. comm., 2004). Populations within the Blue and Wallowa Mountains are found within this DPS.

Great Basin DPS Nevada The Great Basin population of Columbia spotted frogs in Nevada is geographically separated into three distinct subpopulations; the Jarbidge-Independence Range, Ruby Mountains, and Toiyabe Mountains subpopulations (USFWS 2002c).

The largest of Nevada's three subpopulation areas is the Jarbidge-Independence Range in Elko and Eureka counties. This subpopulation area is formed by the headwaters of streams in two major hydrographic basins. The South Fork Owyhee, Owyhee, Bruneau, and Salmon Falls drainages flow north into the Snake River basin. Mary's River, North Fork of the Humboldt, and Maggie Creek drain into the interior Humboldt River basin. The Jarbidge-Independence Range subpopulation is considered to be genetically and geographically most closely associated with Columbia spotted frogs in southern Idaho (Reaser 1997)(USFWS 2002c).

Columbia spotted frogs occur in the Ruby Mountains in the areas of Green Mountain, Smith, and Rattlesnake creeks on lands in Elko County managed by the U.S. Forest Service (Forest Service). Although geographically, Ruby Mountains spotted frogs are close to the Jarbidge-Independence Range subpopulation, preliminary allozyme evidence suggests they are genotypically different (J. Reaser, pers. comm., 1998). The Ruby Mountains subpopulation is considered discrete because of this difference (J. Reaser, pers. comm., 1998) and because it is geographically isolated from the Jarbidge-Independence Range subpopulation area to the north by an undetermined barrier (e.g., lack of suitable habitat, connectivity, and/or predators), and from the Toiyabe Mountains subpopulation area to the southwest by a large gap in suitable Humboldt River drainage habitat (USFWS 2002c).

In the Toiyabe Range, spotted frogs are found in seven drainages in Nye County, Nevada; the Reese River (Upper and Lower), Cow and Ledbetter Canyons, and Cloverdale, Stewart, Illinois, and Indian Valley Creeks. Although historically they also occurred in Lander County, preliminary surveys have found them absent from this area (J. Tull, Forest Service, pers. comm., 1998). Toiyabe Range spotted frogs are geographically isolated from the Ruby Mountains and Jarbidge-Independence Range subpopulations by a large gap in suitable habitat and they represent R. luteiventris in the southern-most extremity of its range. Genetic analyses of Great Basin Columbia spotted frogs from the Toiyabe Range suggest that these frogs are distinctive in comparison to frogs from the Ruby Mountains and Jarbidge-Independence Range frogs and the Ruby Mountains frogs are less than those between the Toiyabe Range frogs and the Jarbidge-Independence Range frogs, but this may be because of similar temporal and spatial isolation (J. Reaser, pers. comm., 1998) (USFWS 2002c).

# Idaho and Oregon

Surveys conducted in the Raft River and Goose Creek drainages in Idaho failed to relocate spotted frogs (Reaser 1997; Shipman and Anderson 1997; Turner 1962). In 1994 and 1995, the Bureau of Land Management (BLM) conducted surveys in the Jarbidge and Snake River Resource Areas in Twin Falls County, Idaho. These efforts were also unsuccessful in locating spotted frogs (McDonald 1996). Only six historical sites were known in the Owyhee Mountain range in Idaho, and only 11 sites were known in southeastern Oregon in Malheur County prior to 1995 (Munger et al. 1996) (USFWS 2002c).

Currently, Columbia spotted frogs appear to be widely distributed throughout southwestern Idaho (mainly in Owyhee County) and eastern Oregon, but local populations within this general area appear to be isolated from each other by either natural or human induced habitat disruptions. The largest local population of spotted frogs in Idaho occurs in Owyhee County in the Rock Creek drainage. The largest local population of spotted frogs in Oregon occurs in Malheur County in the Dry Creek Drainage (USFWS 2002c).

# **Columbia Spotted Frog Population, Status, and Abundance Trends**

# Nevada

Declines of Columbia spotted frog populations in Nevada have been recorded since 1962 when it was observed that in many Elko County localities where spotted frogs were once numerous, the species was nearly extirpated (Turner 1962). Extensive loss of habitat was found to have occurred from conversion of wetland habitats to irrigated pasture and spring and stream dewatering by mining and irrigation practices. In addition, there was evidence of extensive impacts on riparian habitats due to intensive livestock grazing. Recent work by researchers in Nevada have documented the loss of historically known sites, reduced numbers of individuals within local populations, and declines in the reproduction of those individuals (Hovingh 1990; Reaser 1996a, 1996b, 1997). Surveys in Nevada between 1994 and 1996 indicated that 54 percent of surveyed sites known to have frogs before 1993 no longer supported individuals (Reaser 1997) (USFWS 2002c).

Little historical or recent data are available for the largest subpopulation area in Nevada, the Jarbidge-Independence Range. Presence/absence surveys have been conducted by Stanford University researchers and the Forest Service, but dependable information on numbers of breeding adults and trends is unavailable. Between 1993 and 1998, 976 sites were surveyed for the presence of spotted frogs in northeastern Nevada, including the Ruby Mountains subpopulation area (Shipman and Anderson 1997; Reaser 2000). Of these, 746 sites (76 percent) that were believed to have characteristics suitable for frogs were unoccupied. For these particular sites there is no information on historical presence of spotted frogs, while 105 sites did support frogs. At the occupied sites, surveyors observed more than 10 adults at only 13 sites (12 percent). Frogs in this area appear widely distributed (Reaser 1997). No monitoring or surveying has taken place in northeastern Nevada since 1998. The Forest Service is planning on surveying the area during the summer of 2002 (USFWS 2002c).

Between 1993 and 1998, 339 sites were surveyed for the presence of Columbia spotted frogs in the Toiyabe Range. Surveyors visited 118 sites (35 percent) with suitable habitat characteristics where no frogs were present. Ten historical frog sites no longer had frogs when surveyed by Reaser between 1993 and 1996 (Reaser 1997). However, at 211 other historical sites, frogs were still present during this survey period. Of these 211 sites, surveyors reported greater than 10 adult frogs at 133 sites (63 percent) (Reaser 1997). In 2000, frog mark-recapture surveys of the Toiyabe Range subpopulation was conducted by the University of Nevada, Reno. Preliminary estimates of frog numbers in the Indian Valley Creek drainage were around 5,000 breeding individuals, which is greater than previously believed (K. Hatch, pers. comm., 2001). However, during the 2000-2001 winter, Hatch (2002) noted a large population decrease, ranging between 66 and 86.5 percent at several sites. Research is currently being conducted to help understand this apparent winterkill. Lack of standardized or extensive monitoring and routine surveying has prevented dependable determinations of frog population numbers or trends in Nevada (USFWS 2002c).

# Idaho and Oregon

Extensive surveys since 1996 throughout southern Idaho and eastern Oregon, have led to increases in the number of known spotted frog sites. Although efforts to survey for spotted frogs have increased the available information regarding known species locations, most of these data suggest the sites support small numbers of frogs. Of the 49 known local populations in southern Idaho, 61 percent had 10 or fewer adult frogs and 37 percent had 100 or fewer adult frogs (Engle 2000; Idaho Conservation Data Center (IDCDC) 2000). The largest known local population of spotted frogs occurs in the Rock Creek drainage of Owyhee County and supports under 250 adult frogs (Engle 2000). Extensive monitoring at 10 of the 46 occupied sites since 1997 indicates a general decline in the number of adult spotted frogs encountered (Engle 2000; Engle and Munger 2000; Engle 2002). All known local populations in southern Idaho appear to be functionally isolated (Engle 2000; Engle and Munger 2000) (USFWS 2002c).

Of the16 sites that are known to support Columbia spotted frogs in eastern Oregon, 81 percent of these sites appear to support fewer than 10 adult spotted frogs. In southeastern Oregon, surveys conducted in 1997 found a single population of spotted frogs in the Dry Creek drainage of Malheur County. Population estimates for this site are under 300 adult frogs (Munger et al. 1996). Monitoring (since 1998) of spotted frogs in northeastern Oregon in Wallowa County indicates relatively stable, small local populations (less than five adults encountered) (Pearl 2000). All of the known local populations of spotted frogs in eastern Oregon appear to be functionally isolated (USFWS 2002c).

# Legal Status

In 1989, the U.S. Fish and Wildlife Service (USFWS) was petitioned to list the spotted frog (referred to as *Rana pretiosa*) under ESA (Federal Register 54[1989]:42529). The USFWS ruled on April 23, 1993, that the listing of the spotted frog was warranted and designated it a candidate for listing with a priority 3 for the Great Basin population, but was precluded from listing due to higher priority species (Federal Register 58[87]:27260). The major impetus behind the petition was the reduction in distribution apparently associated with impacts from water developments and the introduction of nonnative species.

On September 19, 1997 (Federal Register 62[182]:49401), the USFWS downgraded the priority status for the Great Basin population of Columbia spotted frogs to a priority 9, thus relieving the pressure to list the population while efforts to develop and implement specific conservation measures were ongoing. As of January 8, 2001 (Federal Register 66[5]:1295-1300), however, the priority ranking has been raised back to a priority 3 due to increased threats to the species. This includes the Great Basin DPS Columbia spotted frog populations

# **Factors Affecting Columbia Spotted Frog Population Status Key Factors Inhibiting Populations and Ecological Processes**

The present or threatened destruction, modification, or curtailment of its habitat or range

Spotted frog habitat degradation and fragmentation is probably a combined result of past and current influences of heavy livestock grazing, spring development, agricultural development, urbanization, and mining activities. These activities eliminate vegetation necessary to protect frogs from predators and UV-B radiation; reduce soil moisture; create undesirable changes in water temperature, chemistry and water availability; and can cause restructuring of habitat zones through trampling, rechanneling, or degradation which in turn can negatively affect the available invertebrate food source (IDFG et al. 1995; Munger et al. 1997; Reaser 1997; Engle and Munger 2000; Engle 2002). Spotted frog habitat occurs in the same areas where these activities are likely to take place or where these activities occurred in the past and resulting habitat degradation has not improved over time. Natural fluctuations in environmental conditions tend to magnify the detrimental effects of these activities, just as the activities may also magnify the detrimental effects of natural environmental events (USFWS 2002c).

Springs provide a stable, permanent source of water for frog breeding, feeding, and winter refugia (IDFG et al. 1995). Springs provide deep, protected areas which serve as hibernacula for spotted frogs in cold climates. Springs also provide protection from predation through underground openings (IDFG et al. 1995; Patla and Peterson 1996). Most spring developments result in the installation of a pipe or box to fully capture the water source and direct water to another location such as a livestock watering trough. Loss of this permanent source of water in desert ecosystems can also lead to the loss of associated riparian habitats and wetlands used by spotted frogs. Developed spring pools could be functioning as attractive nuisances for frogs, concentrating them into isolated groups, increasing the risk of disease and predation (Engle 2001). Many of the springs in southern Idaho, eastern Oregon, and Nevada have been developed (USFWS 2002c).

The reduction of beaver populations has been noted as an important feature in the reduction of suitable habitat for spotted frogs. Beaver are important in the creation of small pools with slow-moving water that function as habitat for frog reproduction and create wet meadows that provide foraging habitat and protective vegetation cover, especially in the dry interior western United States (St. John 1994). Beaver trapping is still common in Idaho and harvest is unregulated in most areas (IDFG et al. 1995). In some areas, beavers are removed because of a perceived threat to water for agriculture or horticultural plantings. As indicated above, permanent ponded waters are important in maintaining spotted frog habitats during severe drought or winter periods. Removal of a beaver dam in Stoneman Creek in Idaho is believed to be directly related to the decline of a spotted frog subpopulation there. Intensive surveying of the historical site where frogs were known to have occurred has documented only one adult spotted frog (Engle 2000) (USFWS 2002c).

Fragmentation of habitat may be one of the most significant barriers to spotted frog recovery and population persistence. Recent studies in Idaho indicate that spotted frogs exhibit breeding site fidelity (Patla and Peterson 1996; Engle 2000; Munger and Engle 2000; J. Engle, IDFG, pers. comm., 2001). Movement of frogs from hibernation ponds to breeding ponds may be impeded by zones of unsuitable habitat. As movement corridors become more fragmented due to loss of flows within riparian or meadow habitats, local populations will become more isolated (Engle 2000; Engle 2001). Vegetation and surface water along movement corridors provide relief from high temperatures and arid environmental conditions, as well as protection from predators. Loss of vegetation and/or lowering of the water table as a result of the above mentioned activities can pose a significant threat to frogs moving from one area to another. Likewise, fragmentation and loss of habitat can prevent frogs from colonizing suitable sites elsewhere (USFWS 2002c).

Though direct correlation between spotted frog declines and livestock grazing has not been studied, the effects of heavy grazing on riparian areas are well documented (Kauffman et al. 1982; Kauffman and Kreuger 1984; Skovlin 1984; Kauffman et al. 1985; Schulz and Leininger 1990). Heavy grazing in riparian areas on state and private lands is a chronic problem throughout the Great Basin. Efforts to protect spotted frog habitat on state lands in Idaho have been largely unsuccessful because of lack of cooperation from the State. In northeast Nevada, the Forest Service has completed three riparian area protection projects in areas where spotted frogs occur. These projects include altering stocking rates or changing the grazing season in two allotments known to have frogs and constructing riparian fencing on one allotment. However, these three sites have not been monitored to determine whether efforts to protect riparian habitat and spotted frogs have been successful. In the Toiyabe Range, a proposal to fence 3.2 kilometers (km) (2 miles (mi)) of damaged riparian area along Cloverdale Creek to protect it from grazing is scheduled to occur in the summer of 2002. In addition to the riparian exclosure, BLM biologists located a diversion dam in 1998 on Cloverdale Creek which was completely de- watering approximately 1.6 km (1 mi) of stream. During the summer of 2000, this area was reclaimed and water was put back into the stream. This area of the stream is not currently occupied by spotted frogs but it is historical habitat (USFWS 2002c).

The effects of mining on Great Basin Columbia spotted frogs, specifically, have not been studied, but the adverse effects of mining activities on water quality and quantity, other wildlife species, and amphibians in particular have been addressed in professional scientific forums (Chang et al. 1974; Birge et al. 1975; Greenhouse 1976; Khangarot et al. 1985) (USFWS 2002c).

# Disease or predation

Predation by fishes is likely an important threat to spotted frogs. The introduction of nonnative salmonid and bass species for recreational fishing may have negatively affected frog species throughout the United States. The negative effects of predation of this kind are difficult to document, particularly in stream systems. However, significant negative effects of predation on frog populations in lacustrine systems have been documented (Hayes and Jennings 1986; Pilliod et al. 1996, Knapp and Matthews 2000). One historic site in southern Idaho no longer supports spotted frog although suitable habitat is available. This may be related to the presence of introduced bass in the Owyhee River (IDCDC 2000). The stocking of nonnative fishes is common throughout waters of the Great Basin. The Nevada Division of Wildlife (NDOW) has committed to conducting stomach sampling of stocked nonnative and native species to determine the effects of predation on spotted frogs. However, this commitment will not be fulfilled until the spotted frog conservation agreements are signed. To date, NDOW has not altered fish stocking rates or locations in order to benefit spotted frogs (USFWS 2002c).

The bull frog (Rana catesbeiana), a nonnative ranid species, occurs within the range of the spotted frog in the Great Basin. Bullfrogs are known to prey on other frogs (Hayes and Jennings 1986). They are rarely found to co-occur with spotted frogs, but whether this is an artifact of competitive exclusion is unknown at this time (USFWS 2002c).

Although a diversity of microbial species is naturally associated with amphibians, it is generally accepted that they are rarely pathogenic to amphibians except under stressful environmental conditions. Chytridiomycosis (chytrid) is an emerging panzootic fungal disease in the United States (Fellers et al. 2001). Clinical signs of amphibian chytrid include abnormal posture, lethargy, and loss of righting reflex. Gross lesions, which are usually not apparent, consist of abnormal epidermal sloughing and ulceration; hemorrhages in the skin, muscle, or eye; hyperemia of digital and ventrum skin, and congestion of viscera. Diagnosis is by identification of characteristic intracellular flask-shaped sporangia and septate thalli within the epidermis. Chytrid can be identified in some species of frogs by examining the oral discs of tadpoles which may be abnormally formed or lacking pigment (Fellers et al. 2001) (USFWS 2002c).

Chytrid was confirmed in the Circle Pond site, Idaho, where long term monitoring since 1998 has indicated a general decline in the population (Engle 2002). It is unclear whether the

presence of this disease will eventually result in the loss of this subpopulation. Two additional sites may have chytrid, but this has yet to be determined (J. Engle, pers. comm., 2001). Protocols to prevent further spread of the disease by researchers were instituted in 2001. Chytrid has also been found in the Wasatch Columbia spotted frog distinct population segment (K. Wilson, pers comm., 2002). Chytrid has not been found in Nevada populations of spotted frogs (USFWS 2002c).

# The inadequacy of existing regulatory mechanisms

Spotted frog occurrence sites and potential habitats occur on both public and private lands. This species is included on the Forest Service sensitive species list; as such, its management must be considered during forest planning processes. However, little habitat restoration, monitoring or surveying has occurred on Forest Service lands (USFWS 2002c).

In the fall of 2000, 250 head of cattle were allowed to graze for 45 days on one pasture in the Indian Valley Creek drainage of the Humboldt-Toiyabe National Forest in central Nevada for the first time in 6 years (M. Croxen, pers. comm., 2002). Grazing was not allowed in this allotment in 2001. Recent mark-recapture data indicated that this drainage supports more frogs than previously presumed, potentially around 5,000 individuals (K. Hatch, pers. comm., 2000). Perceived improvements in the status of frog populations in the Indian Valley Creek area may be a result of past removal of livestock grazing. The reintroduction of grazing disturbance into this relatively dense area of frogs has yet to be determined (USFWS 2002c).

BLM policies direct management to consider candidate species on public lands under their jurisdiction. To date, BLM efforts to conserve spotted frogs and their habitat in Idaho, Oregon, and Nevada have not been adequate to address threats (USFWS 2002c).

The southernmost known population of spotted frogs can be found on the BLM San Antone Allotment south of Indian Valley Creek in the Toiyabe Range. Grazing is allowed in this area from November until June (L. Brown, pers. comm., 2002). The season of use is a very sensitive portion of the spotted frog annual life cycle which includes migration from winter hibernacula to breeding ponds, breeding, egg laying and hatching, and metamorphosing of young. Additionally, the riparian Standards and Guidelines were not met in 1996, the last time the allotment was evaluated (USFWS 2002c).

The status of local populations of spotted frogs on Yomba-Shoshone or Duck Valley Tribal lands is unknown. Tribal governments do not have regulatory or protective mechanisms in place to protect spotted frogs (USFWS 2002c).

The Nevada Division of Wildlife classifies the spotted frog as a protected species, but they are not afforded official protection and populations are not monitored. Though the spotted frog is on the sensitive species list for the State of Idaho, this species is not given any special protection by the State. Columbia spotted frogs are not on the sensitive species list for the State of Oregon. Protection of wetland habitat from loss of water to irrigation or spring development is difficult because most water in the Great Basin has been allocated to water rights applicants based on historical use and spring development has already occurred within much of the known habitat of spotted frogs. Federal lands may have water rights that are approved for wildlife use, but these rights are often superceded by historic rights upstream or downstream that do not provide for minimum flows. Also, most public lands are managed for multiple use and are subject to livestock grazing, silvicultural activities, and recreation uses that may be incompatible with spotted frog conservation without adequate mitigation measures (USFWS 2002c). Other natural or manmade factors affecting its continued existence

Multiple consecutive years of less than average precipitation may result in a reduction in the number of suitable sites available to spotted frogs. Local extirpations eliminate source populations from habitats that in normal years are available as frog habitat (Lande and Barrowclough 1987; Schaffer 1987; Gotelli 1995). These climate events are likely to exacerbate the effects of other threats, thus increasing the possibility of stochastic extinction of subpopulations by reducing their size and connectedness to other subpopulations (see Factor A for additional information). As movement corridors become more fragmented, due to loss of flows within riparian or meadow habitats, local populations will become more isolated (Engle 2000). Increased fragmentation of the habitat can lead to greater loss of populations due to demographic and/or environmental stochasticity (USFWS 2002c).

# References

- AmphibiaWeb: Information on amphibian biology and conservation. [web application]. 2004. Berkeley, California: AmphibiaWeb. Available: http://amphibiaweb.org/. (Accessed: 2004).
- Birge, W.J., J.J. Just, A.G. Westerman, J.A. Black, and O.W. Roberts. 1975. Sensitivity of Vertebrate Embryos to Heavy Metals as a Criterion of Water Quality. Phase II. Bioassay Procedures Using Developmental Stages As Test. Water Resour. Res. Inst., Kentucky Univ., Lexington, KY; U.S. NTIS PB-240 987: 36 pp.
- Black, J. H. 1969. The frog genus Rana in Montana. Northwest Science 43:191-195.
- Blomquist, S. M., and J. C. Tull. 2002. Rana luteiventris: burrow use. Herpetological Review 33:131.
- Brown, L. 2002. Wildlife Biologist, Bureau of Land Management. Tonopah Field Station, Nevada, personal communication.
- Bull, E. L., and M. P. Hayes. 2001. Post-breeding season movements of Columbia spotted frogs (RANA LUTEIVENTRIS) in northeastern Oregon. Western North American Naturalist 61:119-123.
- Chang, L.W., K.R. Reuhl, and A.W. Dudley, Jr. 1974. Effects of Methylmercury Chloride on Rana pipiens tadpoles. Environ. Res. 8(1):82-91.
- Croxen, M. 2002. Range Conservation Specialist, U.S. Forest Service. Tonopah Ranger District, Nevada, personal communication.
- Csuti, B., A.J. Kimmerling, T.A. O'Neil, M.M. Shaughnessy, E.P. Gaines, and M.M.P. Huso. 1997. Atlas of Oregon Wildlife. Oregon State University Press. 492 pp.
- Davidson C. 1995. Frog and Toad Calls of the Pacific Coast: Vanishing Voices. Ithaca, NY: Library of Natural Sounds, Cornell Laboratory of Ornithology. [Compact disc].
- Dumas, P. C. 1964. Species-pair allopatry in the genera *Rana* and *Phrynosoma*. Ecology 45(1):178-181.
- Dumas, P. C. 1966. Studies of the *Rana* species complex in the Pacific Northwest. Copeia 1:60-74.
- Engle, J.C. 2004. Fish and Wildlife Biologist. U.S. Fish and Wildlife Service, Snake River Fish and Wildlife Office, Boise, Idaho.

- Engle, J.C. 2004. Columbia Spotted Frog, Great Basin Population. Species profile on USFWS website: http://idahoes.fws.gov/fact/spotfrog.html.
- Engle, J.C. 2002. Columbia spotted frog Great Basin population (Owyhee subpopulation) longterm monitoring plan. Year 2001 results. Idaho Department of Fish and Game Report. Boise, Idaho. 64 pp.
- Engle, J.C. 2001. Columbia spotted frog project: the translocation of 2 male Columbia spotted frogs between breeding sites within an element occurrence in the Owyhee subpopulation of the Great Basin population. Idaho Department of Fish and Game Report. Boise, Idaho. 19 pp.
- Engle, J.C. 2001. Wildlife Research Biologist, Idaho Department of Fish and Game, Boise, Idaho, personal communication.
- Engle, J.C. 2000. Columbia spotted frog Great Basin population (Owyhee Mountains subpopulation) long-term monitoring plan. Year 2000 Results. (draft). Boise, Idaho.
- Engle, J.C. and J.C. Munger. 2000. Population fragmentation of spotted frogs in the Owyhee Mountains. Field Report from a cost share agreement between Boise State University and the Bureau of Land Management (DBP990048). Boise, Idaho.
- Fellers, G.M., D.E. Green, and J.E. Longcore. 2001. Oral chytridiomycosis in the mountain yellow-legged frog (Rana muscosa). Copeia 2001:945-953.
- Gotelli, N.J. 1995. A primer of ecology, Sinauer and Associates, Sunderland, Massachusetts. 206 pp.
- Green, D.M., T.F. Sharbel, J. Kearsley, and H. Kaiser. 1996. Postglacial range fluctuation, genetic subdivision and speciation in the western North American spotted frog complex, Rana pretiosa. Evolution 50:(1):374-390.
- Green, D.M., H. Kaiser, T.F. Sharbel, J. Kearsley, and K.R. McAllister. 1997. Cryptic species of spotted frogs, Rana pretiosa complex, in Western North America. Copeia 1997 (1): 1-8.
- Greenhouse, G. 1976. Effects of Pollutants on Eggs, Embryos and Larvae of Amphibian Species University of California, Irvine, CA, Air Force Tech. Report AMRL-TR-76-31, U.S. NTIS AD-A025 403:24 p.
- Hallock, L.A. and McAllister, K.R. 2002. Columbia Spotted Frog. Washington Herp Atlas. <u>http://www.dnr.wa.gov/nhp/refdesk/herp/</u>.
- Hatch, K. 2000. Researcher, University of Nevada, Reno, personal communication.
- Hatch, K. 2001. Researcher, University of Nevada, Reno, personal communication.
- Hayes, M.P. and M.R. Jennings. 1986. Decline of ranid frog species in western North America: are bullfrogs responsible? Journal of Herpetology 20:490-509.
- Hodge, R.P. 1976. Amphibians and reptiles in Alaska, the Yukon, and Northwest Territories. Pages 52-53 in Northwest Publishing Company.
- Hollenbeck, R. R. 1974. Growth rates and movements within a population of RANA PRETIOSA PRETIOSA Baird and Girard in south central Montana. M.A. thesis, Montana State University, Bozeman.
- Hovingh, P. 1986. Biogeographic aspects of leeches, mollusks, and amphibians in the Intermountain Region. Great Basin Naturalist.
- Hovingh, P. 1990. Investigations of aquatic resources in the Great Basin and adjacent regions with respect to amphibians, mollusks and leeches: a preliminary report for the tri-state region of Idaho, Nevada, and Utah. March 1990. 12 pp. + appendices.
- Idaho Conservation Data Center. 2000. Spotted frog database. Idaho Department of Fish and Game, Boise, Idaho.

- Idaho Department of Fish and Game, Idaho Department of Parks and Recreation, Bureau of Land Management, Regions 1 and 4 of U.S. Forest Service, and U.S. Fish and Wildlife Service. 1995. Habitat Conservation Assessment and Conservation Strategy: Spotted Frog (Rana pretiosa). (Draft) Idaho State Conservation Effort.
- Kauffman, J.B., W.C. Krueger, and M. Vavra. 1985. Impacts of cattle on streambanks in northeastern Oregon. Journal of Range Management 36(6):683-685.
- Kauffman, J.B. and W.C. Krueger. 1984. Livestock impacts on riparian plant communities and stream-side management implications, a review. Journal of Range Management 37(5):430-437.
- Kauffman, J.B., W.L. Krueger, and M. Vavra. 1982. Effects of late season cattle grazing on riparian plant communities. Journal of Range Management 36(6):685-691.
- Khangarot, B.S., A. Sehgal and M.K. Bhasin. 1985. Man and biosphere-studies on the Sikkim. Part 5: acute toxicity of selected heavy metals on the tadpoles of Rana hexadactyla. Acta Hydrochim. Hydrobiol. 13(2):259-263.
- Knapp, R. A. and K. R. Matthews. 2000. Non-native fish introductions and the decline of the mountain yellow-legged frog from within protected areas. Conservation Biology 14(2):428-438.
- Koch, E.D., G. Williams, C.R. Peterson, and P.S. Corn. 1997. A summary of the conference on declining and sensitive amphibians in the Rocky Mountains and Pacific Northwest. November 7-8, 1996, Boise Idaho. Meeting sponsored by U.S. Fish and Wildlife Service, U.S. Forest Service, U.S. Bureau of Land Management, Idaho Herpetological Society, Declining Amphibian Population Task Force Rocky Mountain Working Group, U.S. Geological Survey Biological Resources Division, Idaho Museum of Natural History, Idaho State University.
- Lande, R. and G.F. Barrowclough. 1987. Effective population size, genetic variation, and their use in population management, pages 87-124, in Viable Populations for Conservation, M. E. Soul (ed.), Cambridge University Press, Cambridge, Great Britain.
- McDonald, M. 1996. Amphibian Inventory of the Jarbidge and Snake River Resource Areas. Idaho Bureau of Land Management Technical Bulletin No. 96-13. 23 pp.
- Leonard, W.P., Brown H.A., Jones, L.L.C., McAllister, Storm R.M. 1993. Amphibians of Washington and Oregon. Seattle, WA: Seattle Audubon Society. 168 p.
- Leonard, W.P., Leonard N.P., Storm R.M., and P.E. Petzel. 1996. *Rana pretiosa* (spotted frog). Behavior and reproduction. Herpetological Review, 27(4), 195.
- Licht, L.E. 1975. Comparative life history features of the western spotted frog, *rana pretiosa*, from low- and high-elevation populations. Canadian Journal of Zoology 53: 1254-1257.
- Marshall, D. B. 1992. Sensitive vertebrates of Oregon. Oregon Department of Fish and Wildlife. Portland, OR.
- Mellison, C. 2004. Fish and Wildlife Biologist. U.S. Fish and Wildlife Service, Nevada Fish and Wildlife Office, Reno, Nevada.
- Morris, R. L. and W. W. Tanner. 1969. The ecology of the western spotted frog, Rana pretiosa pretiosa Baird and Girard, a life history study. Great Basin Naturalist 2:45-81.
- Munger, J.C., M. Gerber, M. Carroll, K. Madric, and C. Peterson. 1996. Status and habitat associations of the spotted frog (Rana pretiosa) in southwestern Idaho. Bureau of Land Management Technical Bulletin No. 96- 1. Boise, Idaho.

- Munger, J.C., A. Ames, and B. Barnett. 1997. 1996 Survey for Columbia spotted frogs in the Owyhee Mountains of southwestern Idaho. Technical Bulletin No. 97-13. Idaho Bureau of Land Management. Boise, Idaho.
- NatureServe. 2003. NatureServe Explorer: An online encyclopedia of life [web application]. Version 1.8. NatureServe, Arlington, Virginia. Available http://www.natureserve.org/explorer. (Accessed: February 2, 2004).
- Nussbaum, R.A., E.D. Brodie Jr., and R.M. Storm. 1983. Amphibians and reptiles of the Pacific Northwest. University of Idaho Press. Moscow, Idaho. pp. 183-187.
- Patla, D.A. and C.R. Peterson. 1996. The effects of habitat modification on a spotted frog population in Yellowstone National Park in A summary of the conference on declining and sensitive amphibians in the Rocky Mountains and Pacific Northwest. Idaho Herpetological Society and U. S. Fish and Wildlife Service, Snake River Basin Office Report, Boise, Idaho. 96 pp.
- Pearl, C.A. 2000. Amphibian survey and monitoring on the Baker District, Wallowa-Whitman National Forest: Summary of 1999 Findings. Prepared for the Wallowa-Whitman National Forest, Baker Ranger District.
- Pilliod, D., C.R, Peterson, and P. Ritson. 1996. Impacts of introduced fish on spotted frog populations in high mountain lakes of central Idaho. A Summary of the Conference on Declining and Sensitive Amphibians in the Rocky Mountains and Pacific Northwest Idaho Herpetological Society and U.S. Fish and Wildlife Service, Snake River Basin Office Report, Boise, Idaho, November 7-8, 1996.
- Reaser, J.K. 1996a. Conservation status of spotted frogs in Nevada: 1996 state-wide surveys. Cooperative Agreement between the U.S. Fish and Wildlife Service and the Center for Conservation Biology, Stanford University. Attachment A. August 9, 1996. 15 pp.
- Reaser, J.K. 1996b. Conservation of the spotted frog (Rana pretiosa) in Nevada: Multi-scale population status and trends assessment. A Summary of the Conference on Declining and Sensitive Amphibians in the Rocky Mountains and Pacific Northwest. Idaho Herpetological Society and U.S. Fish and Wildlife Service, Snake River Basin Office Report, Boise, Idaho, November 7-8, 1996.
- Reaser, J.K. 1997. Amphibian declines: Conservation science and adaptive management. Doctoral Dissertation. Stanford University.
- Reaser, J.K. 1998. Jamie K. Reaser, private consultant, Springfield, Virginia, personal communication.
- Reaser, J. K. 2000. Demographic analyses of the Columbia spotted frog (Rana luteiventris): case study in spatiotemporal variation. Canadian Journal of Zoology 78:1158-1167.
- Schulz, T.T. and W.C. Leininger. 1990. Differences in riparian vegetation structure between grazed areas and exclosures. Journal of Range Management 43(4):295-299.
- Schaffer, M. 1987. Minimum viable populations: coping with uncertainty, pages 69-86, *in* Viable Populations for Conservation, M. E. Soul (ed.), Cambridge University Press, Cambridge, Great Britain.
- Shay, R. 1973. Oregon's rare or endangered wildlife. Game Bulletin. January: 3-8.
- Shipman, M. and S. Anderson. 1997. General survey of the Great Basin population of Columbia spotted frogs (Rana luteiventris) in the Jarbidge, Mountain City, and Santa Rosa Ranger Districts of Northern Nevada. Unpublished report prepared for the U.S. Forest Service, Humboldt-Toiyabe National Forest, September 1997.

- Skovlin, J.M. 1984. Impacts of grazing on wetlands and riparian habitat: A review of our knowledge. Pages 1001- 1104, in Developing strategies for rangeland management-a report prepared by the committee on developing strategies for rangeland management. National Research Council/National Academy of Sciences. Westview Press, Boulder, Colorado.
- St. John, A.D. 1994. The spotted frog in the Lakeview District of Oregon. Report to the Bureau of Land Management Lakeview District Office.
- Stebbins, R.C. 1985. A field guide to western reptiles and amphibians. Houghton Mifflin Co., Boston. 336 pp.
- Storer, T. I. 1925. A synopsis of the Amphibia of California. University of California Press, Berkeley, California. 343 pp.
- Tull, J. 1998. U.S. Forest Service, Ely Ranger District, Nevada, personal communication.
- Turner, F.B. 1958. Life history of the western spotted frog in Yellowstone National Park. Herptelogica 14: 96-100.
- Turner, F.B. 1960. Population structure and dynamics of the western spotted frog, *Rana pretiosa*. Baird and Girard, in Yellowstone Park, Wyoming. Ecological Monographs 30(3): 251-278.
- Turner, F.B. 1962. An analysis of geographic variation and distribution of Rana pretiosa. American Philosophical Society Yearbook 1962. Pp. 325-328.
- Turner, G.B. and P. C. Dumas. 1972. *Rana pretiosa*. Pages 119.1-119.4 in Catalogue of North American Amphibians and Reptiles. Society for the Study of Amphibians and Reptiles.
- U.S. Fish and Wildlife Service. 1992. Notice: 12-month Petition Finding for the Spotted Frog. United States Department of the Interior, Nevada Fish and Wildlife Office, Reno, Nevada.
- U.S. Fish and Wildlife Service. 2002a. Section 7 Guidelines: Columbia Spotted Frog Great Basin Population. United States Department of the Interior, Snake River Basin Office, Boise, Idaho.
- U.S. Fish and Wildlife Service. 2002b. Status Review for the Columbia Spotted Frog (Rana luteiventris) on the Wasatch Front, Utah. United States Department of the Interior
- U.S. Fish and Wildlife Service Region 6, Denver, Colorado.
- U.S. Fish and Wildlife Service. 2002c. Candidate and Listing Priority Assignment Form: Columbia Spotted Frog. United States Department of the Interior, Nevada Fish and Wildlife Office, Reno, Nevada.
- U.S. Geological Service. Northern Prairie Wildlife Research Center. Website: http://www.npwrc.usgs.gov/narcam/idguide/rpret.htm. Accessed 2/2004.
- Utah Department of Natural Resources. 1991. Distribution and status of the western spotted frog in central Utah. DRAFT progress Report to U. S. Fish and Wildlife Service. 29pp.

Utah Division of Wildlife Resources. 1998. Conservation Strategy for the spotted frog. January 22, 1998.

- Whitaker, J.O., S.P. Cross, J.M. Skovlin, and C. Maser. 1982. Food habits of the spotted frog (*Rana pretiosa*) from managed sites in Grant County, Oregon. Northwest Science 57(2): 147-154.
- Wilson, K. 2002. Wildlife Biologist, Utah Division of Wildlife Resources, Salt Lake City, Utah, personal communication.

#### 6.3.11 Great Blue Heron

Great Blue Heron (*Ardea herodias*). Paul Ashley and Stacey Stovall. 2004. Southeast Washington Subbasin Planning Ecoregion Wildlife Assessment.

#### Introduction

The great blue heron (*Ardea herodias*) is the largest, most widely distributed, and best known of the American herons (Henny 1972). Great blue herons occur in a variety of habitats from freshwater lakes and rivers to brackish marshes, lagoons, mangrove areas, and coastal wetlands (Spendelow and Patton in prep.).

Great Blue Heron Life History, Key Environmental Correlates, and Habitat Requirements Life History

#### Diet

Fish are preferred food items of the great blue heron in both inland and coastal waters (Kirkpatrick 1940; Palmer 1962; Kelsall and Simpson 1980), although a large variety of dietary items has been recorded. Frogs and toads, tadpoles and newts, snakes, lizards, crocodilians, rodents and other mammals, birds, aquatic and land insects, crabs, crayfish, snails, freshwater and marine fish, and carrion have all been reported as dietary items for the great blue heron (Bent 1926; Roberts 1936; Martin *et al.* 1951; Krebs 1974; Kushlan1978). Fish up to about 20 cm in length dominated the diet of herons foraging in southwestern Lake Erie (Hoffman 1978). Ninety-five percent of the fish eaten in a Wisconsin study were 25 cm in length (Kirkpatrick 1940).

Great blue herons feed alone or occasionally in flocks. Solitary feeders may actively defend a much larger feeding territory than do feeders in a flock (Meyerriecks 1962; Kushlan 1978). Flock feeding may increase the likelihood of successful foraging (Krebs 1974; Kushlan 1978) and usually occurs in areas of high prey density where food resources cannot effectively be defended.

In southeast Washington, blue herons are often seen hunting along rivers and streams. In the winter months they are often seen hunting rodents in alfalfa fields (P. Fowler, WDFW, pers. comm. 2003).

#### Reproduction

The great blue heron typically breeds during the months of March - May in its northern range and November through April in the southern hemisphere. The nest usually consists of an egg clutch between 3-7 eggs, with clutch size increasing from south to north. Chicks fledge at about two months.

#### Nesting

Great blue herons normally nest near the tree tops. Usually, nests are about 1 m in diameter and have a central cavity 10 cm deep with a radius of 15 cm. This internal cavity is sometimes lined with twigs, moss, lichens, or conifer needles. Great blue herons are inclined to renest in the same area year after year. Old nests may be enlarged and reused (Eckert 1981).

The male gathers nest-building materials around the nest site, from live or dead trees, from neighboring nests, or along the ground, and the female works them into the nest. Ordinarily, a pair takes less than a week to build a nest solid enough for eggs to be laid and incubated. Construction continues during almost the entire nesting period. Twigs are added mostly when the eggs are being laid or when they hatch. Incubation, which is shared by both partners, starts with the laying of the first egg and lasts about 28 days. Males incubate during the days and females at night.

Herons are particularly sensitive to disturbance while nesting. Scientists suggest as a general rule that there should be no development within 300 m of the edge of a heron colony and no disturbance in or near colonies from March to August.

#### Mortality

The great blue heron lives as long as 17 years. The adult birds have few natural enemies. Birds of prey occasionally attack them, but these predators are not an important limiting factor on the heron population. Draining of marshes and destruction of wetland habitat is the most serious threat. The number of herons breeding in a local area is directly related to the amount of feeding habitat.

Mortality of the young is high: both the eggs and young are preyed upon by crows, ravens, gulls, birds of prey, and raccoons. Heavy rains and cold weather at the time of hatching also take a heavy toll. Pesticides are suspected of causing reproductive failures and deaths, although data obtained up to this time suggest that toxic chemicals have not caused any decline in overall population levels.

# Habitat Requirements

# Minimum Habitat Area

Minimum habitat area is defined as the minimum amount of contiguous habitat that is required before a species will live and reproduce in an area. Minimum habitat area for the great blue heron includes wooded areas suitable for colonial nesting and wetlands within a specified distance of the heronry where foraging can occur. A heronry frequently consists of a relatively small area of suitable habitat. For example, heronries in the Chippewa National Forest, Minnesota, ranged from 0.4 t o 4.8 ha in size and averaged 1.2 ha (Mathisen and Richards 1978). Twelve heronries in western Oregon ranged from 0.12 t o 1.2 ha in size and averaged 0.4 ha (Werschkul *et al.* 1977).

## Foraging

Short and Cooper (1985) provide criteria for suitable great blue heron foraging habitat. Suitable great blue heron foraging habitats are within 1.0 km of heronries or potential heronries. The suitability of herbaceous wetland, scrub-shrub wetland, forested wetland, riverine, lacustrine or estuarine habitats as foraging areas for the great blue heron is ideal if these potential foraging habitats have shallow, clear water with a firm substrate and a huntable population of small fish. A potential foraging area needs to be free from human disturbances several hours a day while the herons are feeding. Suitable great blue heron foraging areas are those in which there is no human disturbance near the foraging zone during the four hours following sunrise or preceding sunset or the foraging zone is generally about 100m from human activities and habitation or about 50m from roads with occasional, slow-moving traffic.

A smaller energy expenditure by adult herons is required to support fledglings if an abundant source of food is close to the nest site than if the source of food is distant. Nest sites frequently are located near suitable foraging habitats. Social feeding is strongly correlated with colonial nesting (Krebs 1978), and a potential feeding site is valuable only if it is within "commuting" distance of an active heronry. For example, 24 of 31 heronries along the Willamette River in Oregon were located within 100m of known feeding areas (English 1978). Most heronries along the North Carolina coast were located near inlets, which have large concentrations of fish (Parnell and Soots 1978). The average distance from heronries to inlets was 7.0 to 8.0 km. The average distance of heronries to possible feeding areas (lakes 140 ha in area) varied from 0 to 4.2 km and averaged 1.8 km on the Chippewa National Forest in Minnesota (Mathisen and Richards 1978). Collazo (1981) reported the distance from the nearest feeding grounds to a heronry site as 0.4 and 0.7 km. The maximum observed flight distance from an active heronry to a foraging area was 29 km in Ohio (Parris and Grau 1979).

Great blue herons feed anywhere they can locate prey (Burleigh 1958). This includes the terrestrial surface but primarily involves catching fish in shallow water, usually 150m deep (Bent 1926; Meyerriecks 1960; Bayer 1978).

Thompson (1979b) reported that great blue herons along the Mississippi River commonly foraged in water containing emergent or submergent vegetation, in scattered marshy ponds, sloughs, and forested wetlands away from the main channel. He noted that river banks, jetties, levees, rip-rapped banks, mudflats, sandbars, and open ponds were used to a lesser extent. Herons near southwestern Lake Erie fed intensively in densely vegetated areas (Hoffman 1978).

Other studies, however, have emphasized foraging activities in open water (Longley 1960; Edison Electric Institute 1980). Exposed mud flats and sandbars are particularly desirable foraging sites at low tides in coastal areas in Oregon (Bayer 1978), North Carolina (Custer and Osborn 1978), and elsewhere (Kushlan 1978). Cooling ponds (Edison Electric Institute 1980) and dredge spoil settling ponds (Cooper *et al.* in prep.) also are used extensively by foraging great blue herons.

# Water

The great blue heron routinely feeds on soft animal tissues from an aquatic environment, which provides ample opportunity for the bird to satisfy its physiological requirements for water.

# Cover

Cover for concealment does not seem to be a limiting factor for the great blue heron. Heron nests often are conspicuous, although heronries frequently are isolated. Herons often feed in marshes and areas of open water, where there is no concealing cover.

# Reproduction

Short and Cooper (1985) describe suitable great blue heron nesting habitat as a grove of trees at least 0.4 ha in area located over water or within 250m of water. These potential nest sites may be on an island with a river or lake, within a woodland dominated swamp, or in vegetation near a river or lake. Trees used as nest sites are at least 5m high and have many branches at least 2.5 cm in diameter that are capable of supporting nests. Trees may be alive or dead but must have an "open canopy" that allows an easy access to the nest. The suitability of potential heronries diminishes as their distance from current or former heronry sites increases because herons develop new heronries in suitable vegetation close to old heronries.

A wide variety of nesting habitats is used by the great blue heron throughout its range in North America. Trees are preferred heronry sites, with nests commonly placed from 5 to 15 m above ground (Burleigh 1958; Cottrille and Cottrille 1958; Vermeer 1969; McAloney 1973). Smaller trees, shrubs, reeds (*Phragmites communis*), the ground surface, rock ledges along coastal cliffs, and artificial structures may be utilized in the absence of large trees, particularly on islands (Lahrman 1957; Behle 1958; Vermeer 1969; Soots and Landin 1978; Wiese 1978). Most great blue heron colonies along the Atlantic coast are located in riparian swamps (Ogden 1978). Most colonies along the northern Gulf coast are in cypress - tupelo (*Taxodium Nyssa*) swamps (Portnoy 1977). Spendelow and Patton (in prep.) state that many birds in coastal Maine nest on spruce (*Picea spp.*) trees on islands. Spruce trees also are used on the Pacific coast (Bayer 1978), and black cottonwood (*Populus trichocarpa*) trees frequently are used as nest sites along the Willamette River in Oregon (English 1978). Miller (1943) stated that the type of tree was not as important as its height and distance from human activity. Dead trees are commonly used as nest sites (McAloney 1973). Nests usually consist of a platform of sticks, sometimes lined with smaller twigs (Bent 1926; McAloney 1973), reed stems (Roberts 1936), and grasses (Cottrille and Cottrille 1958).

Heron nest colony sites vary, but are usually near water. These areas often are flooded (Sprunt 1954; Burleigh 1958; English 1978). Islands are common nest colony sites in most of the great blue heron's range (Vermeer 1969; English 1978; Markham and Brechtel 1979). Many colony sites are isolated from human habitation and disturbance (Mosely 1936; Burleigh 1958). Mathisen and Richards (1978) recorded all existing heronries in Minnesota as at least 3.3 km from human dwellings, with an average distance of 1.3 km to the nearest surfaced road. Nesting great blue herons may become habituated to noise (Grubb 1979), traffic (Anderson 1978), and other human activity (Kelsall and Simpson 1980). Colony sites usually remain active until the site is disrupted by land use changes.

A few colony sites have been abandoned because the birds depleted the available nest building material and possibly because their excrement altered the chemical composition of the soil and the water. Heron exretia can have an adverse effect on nest trees (Kerns and Howe 19667; Wiese 1978).

Great Blue Heron Population and Distribution

#### Population Historic

In the past, herons and egrets were shot for their feathers, which were used as cooking utensils and to adorn hats and garments, and they also provided large, accessible targets. The slaughter of these birds went relatively unchecked until 1900 when the federal government passed the Lacey Act, which prohibits the foreign and interstate commercial trade of feathers. Greater protection was afforded in 1918 with the Migratory Bird Treaty Act, which empowered the federal government to set seasons and bag limits on the hunting of waterfowl and waterbirds. With this protection, herons and other birds have made dramatic comebacks.

In southeast Washington, few historical colonies have been reported. The Foundation Island colony is the oldest, but has been taken over by cormorants. It appears blue herons numbers in the colony have declined significantly.

One colony was observed from a helicopter in 1995 on the Touchet River just upriver from Harsha, but that colony appears to have been destroyed by a wind storm (trees blown down), and no current nesting has been observed in the area (Fowler per. com.)

# Current

The great blue heron breeds throughout the U.S. and winters as far north as New England and southern Alaska (Bull and Farrand 1977). The nationwide population is estimated at 83,000 individuals (NACWCP 2001).

In southeast Washington, three new colonies have been discovered over the last few years. One colony on the Walla Walla River contains approximately 24 nests. This colony has been active for approximately 12 years. Two new colonies were discovered in 2003, one on a railroad bridge over the Snake River at Lyons Ferry, and one near Chief Timothy Park on the Snake River. The Lyons Ferry colony contained approximately 11 nests, and the Chief Timothy colony 5 nests (P. Fowler, WDFW, personal communication, 2003).

# Distribution

Two known heron rookeries occur within the Walla Walla subbasin, one on the Walla Walla and one on the Touchet River (NPPC 2001). The Walla Walla River rookery contains approximately 13 active nests. The Touchet River rookery contains approximately 8-10 active nests. Blue herons are observed throughout the lowlands of southeast Washington near rivers or streams (P. Fowler, WDFW, personal communication, 2003).

Historic No data are available.

Current

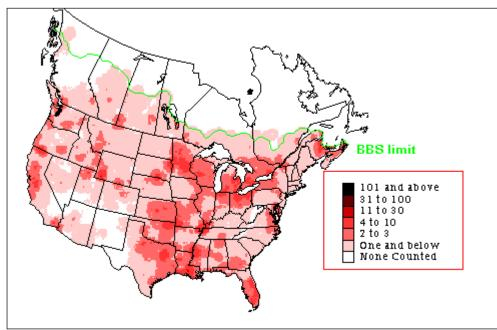


Figure 38. Great blue heron summer distribution from Breeding Bird Survey (BBS) data (Sauer *et al.* 2003).

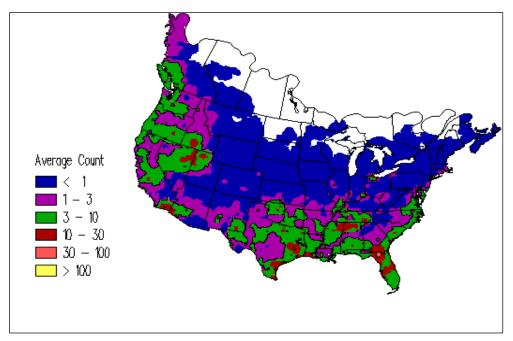


Figure 39Great blue heron breeding distribution from Breeding Bird Survey (BBS) data (Sauer et al. 2003).

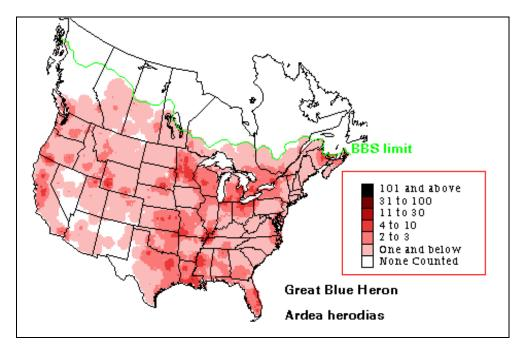


Figure 40. Great blue heron winter distribution from Christmas Bird Count (CBC) data (Sauer et al. 2003).

Great Blue Heron Status and Abundance Trends Status

Surveys of blue heron populations are not conducted. However, populations appear to be stable and possibly expanding in some areas. Two new nesting colonies have been found in on the Lower Snake River (P. Fowler, WDFW, personal communication, 2003).

Trends

Populations in southeast Washington appear to be stable, and may actually be increasing.

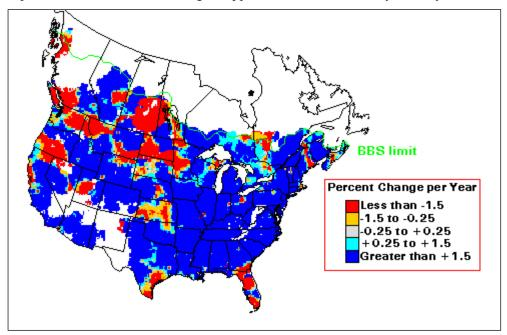


Figure 41. Great blue heron Breeding Bird Survey (BBS) trend results: 1966-1996 (Sauer et al. 2003).

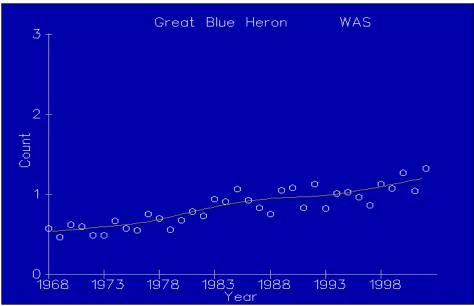


Figure 42. Great blue heron Breeding Bird Survey (BBS) Washington trend results: 1966-2002 (Sauer *et al.* 2003).

Factors Affecting Great Blue Heron Population Status Key Factors Inhibiting Populations and Ecological Processes Habitat destruction and the resulting loss of nesting and foraging sites, and human disturbance probably have been the most important factors contributing to declines in some great blue heron populations in recent years (Thompson 1979a; Kelsall and Simpson 1980; McCrimmon 1981).

# Habitat Loss

Natural generation of new nesting islands, created when old islands and headlands erode, has decreased due to artificial hardening of shorelines with bulkheads. Loss of nesting habitat in certain coastal sites may be partially mitigated by the creation of dredge spoil islands (Soots and Landin 1978). Several species of wading birds, including the great blue heron, use coastal spoil islands (Buckley and McCaffrey 1978; Parnell and Soots 1978; Soots and Landin 1978). The amount of usage may depend on the stage of plant succession (Soots and Parnell 1975; Parnell and Soots 1978), although great blue herons have been observed nesting in shrubs (Wiese 1978), herbaceous vegetation (Soots and Landin 1978), and on the ground on spoil islands.

# Water Quality

Poor water quality reduces the amount of large fish and invertebrate species available in wetland areas. Toxic chemicals from runoff and industrial discharges pose yet another threat. Although great blue herons currently appear to tolerate low levels of pollutants, these chemicals can move through the food chain, accumulate in the tissues of prey and may eventually cause reproductive failure in the herons.

Several authors have observed eggshell thinning in great blue heron eggs, presumably as a result of the ingestion of prey containing high levels of organochlorines (Graber *et al.* 1978; Ohlendorf *et al.* 1980). Konermann *et al.* (1978) blamed high levels of dieldrin and DDE use for reproductive failure, followed by colony abandonment in Iowa. Vermeer and Reynolds (1970) recorded high levels of DDE in great blue herons in the prairie provinces of Canada, but felt that reproductive success was not diminished as a result. Thompson (1979a) believed that it was too early to tell if organochlorine residues were contributing to heron population declines in the Great Lakes region.

# Human Disturbance

Heronries often are abandoned as a result of human disturbance (Markham and Brechtel 1979). Werschkul *et al.* (1976) reported more active nests in undisturbed areas than in areas that were being logged. Tree cutting and draining resulted in the abandonment of a mixed-species heronry in Illionois (Bjorkland 1975). Housing and industrial development (Simpson and Kelsall 1979) and water recreation and highway construction (Ryder *et al.* 1980) also have resulted in the abandonment of heronries. Grubb (1979) felt that airport noise levels could potentially disturb a heronry during the breeding season.

#### References

American Ornithologists ' Union. 1983. Check- list of North American birds. 6th edition. Am. Ornithol. Union. 877 pp.

- Anderson, J. M. 1978. Protection and management of wading birds. Wading birds. Natl. Audubon SOC. Res. Rep. 7:99-103.
- Bayer, R. D. 1978. Aspects o f an Oregon estuarine great blue heron population. Wading birds. Natl. Audubon SOC. Res. Rep. 7:213-217.
- Behle, W. H. 1958. The bird life of Great Salt Lake. Univ. Utah Press, Salt Lake City. 203 pp.
- Bent, A. C. 1926. Life histories of North American marsh birds. U. S. Natl. Mus. Bull. 135. 392 pp.

Bjorkland, R. G. 1975. On the death of a midwestern heronry. Wilson Bull. 87(2):284-287.

- Buckley, F. G., and C. A. McCaffrey. 1978. Use of dredged material islands by colonial sea birds and wading birds in New Jersey. U. S. Army Eng.Waterways Exp. Stn. Tech. Rep. D-78-1. Vicksburg, Miss.
- Bull, J. and J. Farrand, Jr. 1977. The Audubon Society Field Guide to North American Birds. Alfred A. Knopf, New York. 784 pp.
- Burger, J. 1978. The pattern and mechanism of nesting in mixed-species heronries. Wading birds. Natl. Audubon SOC. Res. Rep. 7:45-58.
- Burleigh, T. D. 1958. Georgia birds. Univ. Oklahoma Press, Norman. 746 pp.
- Butler, Robert. 1997. The great blue heron. UBC Press. Vancouver.
- Collazo, J. A. 1981. Some aspects of the breeding ecology of the great blue heron at Heyburn State Park. Northwest Sci. 55(4): 293-297.
- Cottrille, W. P., and B.D. Cottrille. 1958. Great blue heron: Behavior at the nest. Univ. Michigan Mus. Zool ., Ann Arbor. Misc. Publ. 102.15 PP
- Custer, T. W., and R. G. Osborn. 1978. Feeding habitat use by colonially breeding herons, egrets, and ibises in North Carolina. Auk 95(4): 733-743.
- \_\_\_\_\_, R. G. Osborn, and W. F. Stout. 1980. Distribution, species abundance, and nesting site use of Atlantic coast colonies of herons and their allies. Auk 97(3):591-600.
- Dennis, C. J. 1971. Observations on the feeding behavior of the great blue heron. Passenger Pigeon 33(3):166-172.
- DesGranges, J. L. 1979. Adaptative value of social behavior in the great blue heron (Ardea herodias). Proc. 1978 Conf. Colonial Waterbird Group 2:192-201.
- Dickinson, J. C. 1947. Unusual feeding habits of certain herons. Auk 64(2):306-307.
- Edison Electric Institute. 1980. Compatability of fish, wildlife, and f loral resources with electric power facilities. Urban Wildl. Res. Cent., Ellicott City, MD. 130 pp.
- Eckert, A.W. 1981. The Wading Birds of North America. Doubleday and Co. Publishers, New York. 252 pp.
- English, S. M. 1978. Distribution and ecology of great blue heron colonies on the Willamette River, Oregon. Wading birds. Natl. Audubon SOC. Res. Rep. 7: 235-244.
- Giles, L. W., and D. B. Marshall. 1954. A large heron and egret colony on the Stillwater Wildlife Management Area, Nevada. Auk 71(3):322-325.
- Godfrey, W.E. 1986. The birds of Canada. Rev. ed. National Museums of Canada. Ottawa.
- Gordin, J. G. 1977. A great blue heron preying on shiner perch in deep water. Can. Field Nat. 91:88-89.
- Graber, J. W., R. R. Graber, and E. L. Kirk. 1978. Illinois birds: Ciconiiformes. 111. Nat. Hist. Surv. Biol. Notes. 109. 80 pp.
- Grubb, M. M. 1979. Effects of increased noise levels on nesting herons and egrets. Proc. 1978 Conf. Colonial Waterbird Group 2:49-54.
- Hancock, J., and J.A. Kushlan. 1984. The herons handbook. Harper and Row. New York.
- Hays, R. L., C. Summers, and W. Seitz. 1981. Estimating wildlife habitat variables. U. S. Fish Wildl. Serv. FWS/OBS-81/77. 111 pp.
- Henny, C. J. 1972. An analysis of the population dynamics of selected avian species with special reference to changes during the modern pesticide era. U. S. Fish Wildl. Serv. Wildl. Res. Rep. 1. 99 pp.
- Hoffman, R. D. 1978. The diets of herons and egrets in southwestern Lake Erie. Wading birds. Natl. Audubon SOC. Res. Rep. 7:365-369.
- Kelsall, J. P., and K. Simpson. 1980. A three year study of the great blue heron in southwestern British Columbia. Proc. 1979 Conf. Colonial Waterbird Group 3: 69-74.
- Kerns, J. M., and J. F. Howe. 1967. Factors determining great blue heron rookery movement. J. Minn. Acad. Sci. 34(2): 80-83.
- Kirkpatrick, C. M. 1940. Some foods of young great blue herons. Am. Midl. Nat. 24(3):594-601.

- Konermann, A. D., L. D. Wing, and J. J. Richard. 1978. Great blue heron nesting success in two Iowa reservoir ecosystems. Wading birds. Natl. Audubon SOC. Res. Rep. 7:117-129.
- Krebs, J. R. 1974. Colonial nesting and social feeding as strategies for exploiting food resources in the great blue heron (Ardea herodias). Behav. 51(1-2):99-134.
- . 1978. Colonial nesting in birds, with special reference to the Ciconiiformes. Wading birds. Natl. Audubon SOC. Res. Rep. 7:299-314.
- Kushlan, J. A. 1976. Wading bird predation in a seasonally fluctuating pond. Auk 93(3):464-476.
   \_\_\_\_\_. 1978. Feeding ecology of wading birds. Wading birds. Natl. Audubon SOC. Res. Rep. 7:249-297.
- \_\_\_\_\_, and D. A. White. 1977. Nesting wading bird populations in southern Florida. F1a. Sci. 40(1): 65-72.
- Lahrman, F. W. 1957. Birds of the Isle of Bays, 1957. Blue Jay 15(3):106-109.
- Longley, W. H. 1960. Comment on the flight distance of the great blue heron. Wilson Bull. 72(3): 289.
- Markham, B. J., and S. H. Brechtel. 1979. Status and management of three colonial waterbird species in Alberta. Proc. 1978 Conf. Colonial Waterbird Group 2:55-64.
- Martin, A. C., H. S. Zim, and A. L. Nelson. 1951. American wildlife and plants; a guide to wildlife food habits. Dover Publications, New York. 500 pp.
- Mathisen, J., and A. Richards. 1978. Status of great blue herons on the Chippewa National Forest. Loon 50(2):104-106.
- McAloney, K. 1973. The breeding biology of the great blue heron on Tobacco Island, Nova Scotia. Can. Field Nat. 87(2):137-140.
- McCrimmon, D. A. 1981. The status and distribution of the great blue heron (Ardea herodias) in New York State: Results of a two year census effort. Colonial Waterbirds 4:85-90.
- Meier, T. I. 1981. Artificial nesting structures for the double-crested cormorant. Wis. Dept. Nat. Resour. Tech. Bull. 126. Madison. 13 pp.
- Meyerriecks, A. J. 1960. Comparative breeding behavior of four species of North American herons. Nuttal Ornithol. Club Publ. 2. 158 pp.
  - . 1962. Diversity typifies heron feeding. Nat. Hist. 71(6):48-59.
- Miller, R. F. 1943. The great blue herons: the breeding birds of the Philadelphia region (Part 11). Cassinia 33:1-23.
- Mosely, E. L. 1936. Blue heron colonies in northern Ohio. Wilson Bull. 48(1):3-11.
- NACWCP. 2001. Review Draft II—North American Waterbird Conservation Plan. Volume One: Seabirds and Colonial Waterbirds, 23 October 2001, Waterbird Conservation Steering Committee, Washington DC (www.nacwcp.org/).
- NPPC. (Northwest Power Planning Council). 2001. Walla Walla Subbasin Summary. Portland, OR.
- Ogden, J. C. 1978. Recent population trends of colonial wading birds on Atlantic and Gulf coastal plains. Wading birds. Natl. Audubon SOC. Res. Rep. 7:137-153.
- Ohlendorf, H. M., D. M. Swineford, and L. N. Locke. 1980. Organochlorine poisoning of herons. Proc. 1979 Conf. Colonial Waterbird Group 3:176-185.
- Palmer, R.S. 1962. Handbook of North American birds. Vol. 1. Yale University Press. New Haven, Connecticut.

- Parnell, J. F., and R. F. Soots. 1978. The use of dredge islands by wading birds. Wading birds. Nat. Audubon SOC. Res. Rep. 7:105-111.
- Parris, R. W., and G. A. Grau. 1979. Feeding sites of great blue herons in southwestern Lake Erie. Proc. 1978 Conf. Colonial Waterbird Group 2:110-113.
- Portnoy, J. W. 1977. Nesting colonies of seabirds and wading birds coastal Louisiana, Mississippi, and Alabama. U. S. Fish Wildl. Serv. FWS/OBS-77/07. 126 pp.
- Roberts, T. S. 1936. The birds of Minnesota. Vol. 1. 2nd ed. University Minnesota Press, Minneapolis. 718 pp.
- Rodgers, J. A., and S. A. Nesbitt. 1980. Feeding energetics of herons and ibises at breeding colonies. Proc. 1979 Conf. Colonial Waterbird Group 3:128-132.
- Ryder, R. A., W. D. Graul, and G. C. Miller. 1980. Status, distribution, and movement of Ciconiiforms in Colorado. Proc. 1979 Conf. Colonial Waterbird Group 3:49-57.
- Short, H. L., and R. J. Cooper. 1985. Habitat suitability index models: Great blue heron. U.S. Fish Wildl. Serv. Biol. Rep. 82(10.99). 23 pp.
- Simpson, K., and J. P. Kelsall. 1979. Capture and banding of adult great blue herons at Pender Harbour, British Columbia. Proc. 1978 Conf. Colonial Waterbird Group 2:71-78.
- Soots, R. F., and M. C. Landin. 1978. Development and management of avian habitat on dredged material islands. U.S. Army Eng. Waterways Exp. Stn. Tech. Rep. DS-78-18. Vicksburg, Miss. 96 pp.
- Soots, R. F., and J. F. Parnell. 1975. Ecological succession of breeding birds in relation to plant succession on dredge islands in North Carolina estuaries. Univ. North Carolina Sea Grant Program Publ. UNC-75-27. North Carolina State Univ., Raleigh. 9 1 pp.
- Spendelow, J. A., and S. R. Patton. In prep. National atlas of coastal waterbird colonies:1976-1982. U. S. Fish Wildl. Serv. Biol. Rep.
- Sprunt, A. 1954. Floridat birdlife. Coward-McCann, New York. 527 pp.
- Stokes, D.W., and L.Q. Stokes. 1989. A guide to bird behavior. Vol. III. Little, Brown and Co. Boston, Massachusetts.
- Thompson, D. H. 1979a. Declines in populations of great blue herons and great egrets in five midwestern States. Proc. 1978 Conf. Colonial Waterbird Group 2: 114-127.
- \_\_\_\_\_. 1979b. Feeding areas of great blue herons and great egrets nesting with in the floodplain of the upper Mississippi River. Proc. 1978 Conf. Colonial Waterbird Group 2: 202-213.
- Vermeer, K. 1969. Great blue heron colonies in Alberta. Can. Field Nat. 83(3): 237-242.
- \_\_\_\_\_, and L. M. Reynolds. 1970. Organochlorine residues in aquatic birds in the Canadian prairie provinces. Can. Field Nat. 84(2):117-130.
- Vos, D. K. 1984. Response of breeding great blue herons to human disturbance in north central Colorado. M. S. Thesis, Colorado State University, Fort Collins. 65 pp.
- Ward, P., and A. Zahavi. 1973. The importance of certain assemblages of birds as "information centers" for food finding. Ibis 115(4):517-534.
- Werschkul, D. F., E. McMahon, and M. Leitschuh. 1976. Some effects of human activities on the great blue heron in Oregon. Wilson Bull. 88(4):660-662.
- E. McMahon, M. Leitschuh, S. English, C. Skibinski, and G. Williamson. 1977.
   Observations on the reproductive ecology of the great blue heron (Ardea herodias) in western Oregon. Murrelet 58:7-12.
- Wiese, J. H. 1978. Heron nest site selection and its ecological effects. Wading birds. Natl. Audubon SOC. Res. Rep. 7:27-34.

# 6.4 Appendix 4 - QHA Output Tables

|                                   | Sc                             | coring                |                      | Ţ                    | Describe the natural physical condition of the stream |             |             |           |                        |                     |            |              |                     |               |                      |                       |                           |             |   |
|-----------------------------------|--------------------------------|-----------------------|----------------------|----------------------|---|-------------|-------------|-----------|------------------------|---------------------|------------|--------------|---------------------|---------------|----------------------|-----------------------|---------------------------|-------------|---|
|                                   | Confidence Rating              |                       | lttribute Ro         | 5                    | 1   | Str         | ream N      | Name      | .:                     | Burnt               | River      |              |                     |               |                      |                       |                           |             | l                                       |
| I                                 |                                |                       | of normativ          |                      | 1   |             |             |           |                        |                     |            |              |                     |               |                      |                       |                           |             | ,                                       |
| I                                 | 0 = Speculative                | 1 = 25%               | of normat            | ive                  | 1 1   | Describe    | s the norr  | mative cr | ondition '             | for this st         | tream in   | regard t     | o the ph            | iysical co    | nditions             |                       |                           |             | © 2003 Mobrand Biometrics, Inc.         |
| I                                 | 1 = Expert Opinion             | 2 = 50%               | 6 of normat          | tive                 | , I   | relative '  | to an opt;  | imal conr | dition fo <sup>,</sup> | or similar st       | streams i  | n this ecr   | ological ,          | province      | . The                |                       |                           |             |   |
| I                                 | 2 = Well Documented            | 3 = 75%               | 6 of normat          | tive                 |   |             |             |           |                        | condition is        |            |              |                     |               |                      |                       |                           |             |   |
| I                                 |                                | 4 = 100%              | % of norma           | ative                | ۳   | 'limitatir  | ons" of st  | treams a  | nd reach               | nes caused          | i by geolr | ogy, topo/   | .graphy c           | or other      | factors.             |                       |                           |             | I                                       |
| FALSE                             | Definitions                    |                       |                      |                      |   | Error Check |             |           |                        |                     |            |              |                     |               |                      |                       | No Erro                   | or          | I                                       |
| I                                 | Attribute Confidence           | 2.0                   | 0 2.0                | 2.0                  | 2.0   | 2.0         | 1.5         | 2.0       | 2.0                    | 0 1.5               | 2.0        | 2.0          |                     | 4             |                      |                       | Error                     |             |   |
| I                                 | Attribute Toggle               | 1                     | 1 1                  | 1                    | . 1   | 1           | 1           | 1         | . 1'                   | . 1                 | 1          | 1            |                     | 4             |                      | _                     | •                         | © 2003      | Mobrand Biometrics, Inc.                |
|                                   |                                |                       |                      |                      |   |             |             |           |                        |                     |            |              |                     | <b>—</b>      | <b>—</b>             |                       | Γ                         |             | 1                                       |
| Reach Name                        | Description                    | Riparian<br>Condition | Channel<br>stability | Habitat<br>Diversity | <sup>2</sup> ine sediment                             | High Flow   | .ow Flow    | Oxygen    | Low<br>Temperature     | High<br>Temperature | Pollutants | Obstructions | Reach<br>Confidence | Documentation | Miles of<br>Mainstem | Miles of<br>Tributary | Total Miles of<br>Habitat | Error Check |   |
| Burnt-1                           | ot Durbin Creek watershed.     |                       |                      |                      |   | 4.0         | 3.0         |           |                        |                     |            |              |                     | _             | 5.55                 | < ⊢<br>57.90          |                           |             | i                                       |
| Burnt 1-Durbin Creek              | re Durbin Creek watershed.     |                       |                      |                      |   | 4.0         | 3.0         |           |                        |                     |            |              |                     |               | 9.20                 | 22.14                 | 31.35                     |             | 1                                       |
| Burnt-2                           | Dixie Cr, including all tribs. |                       |                      |                      |   | 4.0         |             |           |                        |                     |            |              |                     |               | 6.02                 | 78.68                 |                           |             | , I I I I I I I I I I I I I I I I I I I |
| Dixie Cr                          | watershed, except NF/SF.       |                       |                      |                      |   | 3.0         | 100 C 100 C |           |                        |                     |            |              | 100 C               |               | 6.92                 | 163.94                |                           |             | 1                                       |
| Dixie Cr<br>Dixie Cr NF           | ire Dixie Cr NF watershed.     |                       |                      |                      |   | 3.0<br>3.0  |             |           |                        |                     |            |              |                     |               | 11,23                | 163.94                | 193.20                    |             | 1                                       |
|                                   |                                |                       | _                    |                      |   |             |             |           |                        |                     |            |              |                     |               | _                    |                       |                           |             | <i>i</i> 1                              |
| Dixie Cr SF<br>Burnt-3            | ire Dixie Cr SF watershed.     |                       |                      |                      |   | 4.0<br>4.0  |             |           |                        |                     |            |              |                     |               | 9.60<br>6.34         | 145.78<br>20.34       | 26.68                     |             | 1                                       |
|                                   | ccept Jordan and Sisley Cr.    |                       |                      |                      |   | 4.0<br>4.0  |             |           |                        |                     |            |              |                     |               | 6.34<br>3.03         |                       |                           |             | 1                                       |
|                                   | cy Cr watersheds combined.     |                       |                      |                      |   | 4.0<br>4.0  |             |           |                        |                     |            |              |                     |               |                      | 90.31<br>63.26        | 93.35                     |             | 1                                       |
| Burnt-4<br>Burnt 5                | vayze Cr, including all tribs. |                       |                      |                      |   |             |             |           |                        |                     |            |              |                     |               | 5.69                 |                       |                           |             | 1                                       |
| Burnt-5                           | hambeam and Banks Ditch).      |                       |                      |                      |   | 4.0         |             |           |                        |                     |            |              |                     |               | 5.28                 | 142.21                | 147.49                    |             | 1                                       |
| Manning<br>Dritahand (Lawnanaa Cr | tire Manning Cr watershed.     |                       |                      |                      |   | 3.0         |             |           |                        |                     |            |              |                     |               | 11.55                | 162.10                |                           |             | 1                                       |
|                                   | r kcept Durkee and Alder Cr.   |                       |                      |                      |   | 3.0<br>3.0  |             |           |                        |                     |            |              |                     |               | 13.02                | 229.87<br>137.53      | 242.90                    |             | 1                                       |
| Durkee Cr<br>Alden Cr 1           | ntire Durkee Cr watershed.     |                       |                      |                      |   |             |             |           |                        |                     |            |              |                     |               | 10.01                |                       |                           |             | 1                                       |
| Alder Cr-1                        | crossing, including all tribs. |                       |                      |                      |   | 3.0         |             |           |                        |                     |            |              |                     |               | 10.05                | 177.38                |                           |             | 1                                       |
| Alder Cr-2                        | hed I-84 E bound crossing.     |                       |                      |                      |   | 3.0         |             |           |                        |                     |            |              |                     | _             | 7.67                 | 117.96                | 125.63                    |             | 1                                       |
| Burnt-6<br>Clasht Cr              | am, Elliot and Banks Ditch).   |                       |                      |                      |   | 4.0         |             |           |                        |                     |            |              |                     |               | 16.07                | 189.12                | 205.19                    |             | 1                                       |
| Clarks Cr<br>Runnt 7              | ntire Clarks Cr watershed.     |                       |                      |                      |   | 4.0         |             |           |                        |                     |            |              |                     |               | 7.95                 | 152.68                |                           |             | 1                                       |
| Burnt-7                           | g Flat, and China Cr Ditch).   |                       |                      |                      |   | 4.0         |             |           |                        |                     |            |              |                     |               | 39.53                | 165.11                | 204.63                    |             | 1                                       |
| Auburn Cr                         | 6 boundaries (Elliot Ditch).   |                       |                      |                      |   | 4.0         |             |           |                        |                     |            |              |                     |               | 6.62                 | 46.26                 | 52.88                     |             | 1                                       |
| Big Cr-1                          | Entire Big Cr watershed.       |                       |                      |                      |   | 4.0         |             |           |                        |                     |            |              |                     |               | 11.40                | 118.96                | 130.36                    |             | 1                                       |
| Camp Cr-1 (Burnt)                 | :kwood and Camp Cr Ditch).     |                       |                      |                      |   | 4.0         |             |           |                        |                     |            |              |                     |               | 3.07                 | 15.42                 | 18.50                     |             | 1                                       |
| ,                                 | (Williams and Elms Ditch).     |                       |                      |                      |   | 4.0         |             |           |                        |                     |            |              |                     |               | 3.86                 | 97.22                 | 101.08                    |             | 1                                       |
|                                   | orom Milk Cr to headwaters.    |                       |                      |                      |   | 4.0         |             |           |                        |                     |            |              |                     |               | 8.50                 | 62.00                 |                           |             | 1                                       |
| Camp Cr WF (Burnt)                | oundaries (Williams Ditch).    |                       |                      |                      |   | 4.0         |             |           |                        |                     |            |              |                     |               | 9.30                 | 53.50                 |                           |             | 1                                       |
| NF and SF Camp                    | hin WF Camp Cr watershed.      |                       |                      |                      |   | 4.0         |             |           |                        |                     |            |              |                     |               | 3.52                 | 14.09                 |                           |             | 1                                       |
| Burnt-8                           | Tigar, and Unnamed Ditch).     |                       | _                    |                      |   | 4.0         |             |           |                        |                     |            |              |                     |               | 0.50                 | 79.32                 | 79.81                     |             | 1                                       |
| Job Cr                            | Calvin, and Unnamed Ditch).    |                       |                      |                      |   | 4.0         |             |           |                        |                     |            |              |                     |               | 10.08                | 78.82                 | 88.90                     |             | 1                                       |
| Burnt SF-1                        | ies (Elms and Calvin Ditch).   |                       |                      |                      |   | 4.0         |             |           |                        |                     |            |              |                     |               | 4.45                 | 11.71                 | 16.16                     |             | 1                                       |
| Burnt SF-2                        | arney Creek to headwaters.     |                       |                      |                      |   | 4.0         |             |           |                        |                     |            |              |                     |               | 7.26                 | 7.26                  |                           |             | 1                                       |
| Burnt NF-1                        | Flat, and Unnamed Ditch).      |                       |                      |                      |   | 3.0         |             |           |                        |                     |            |              |                     | _             | 6.47                 | 68.75                 |                           |             | 1                                       |
| Burnt MF                          | m Whited and Tigar Ditch).     |                       |                      |                      |   | 4.0         |             |           |                        |                     |            |              |                     |               | 10.99                | 62,28                 | 73.27                     |             | 1                                       |
| Burnt WF                          | ntire Burnt WF watershed.      |                       |                      |                      |   | 4.0         |             |           |                        |                     |            |              |                     |               | 5.36                 | 51.29                 | 56.65                     |             | 1                                       |
| Burnt NF-2                        | poundaries (Big Flat Ditch).   |                       |                      |                      |   | 4.0         |             |           |                        |                     |            |              |                     |               | 7.30                 | 45.93                 | 53.23                     |             | 1                                       |
| Trout & Camp Cr                   | , except Trout and Camp Cr     |                       |                      |                      |   | 4.0         |             |           |                        |                     |            |              |                     |               | 9.17                 | 38.63                 | 47.80                     |             | 1                                       |
| Burnt NF-3                        | r and Camp Cr watersheds.      |                       |                      |                      |   | 4.0         |             |           |                        |                     |            |              |                     |               | 9.10                 | 29.47                 | 38.56                     |             | 1                                       |
| Burnt NF-4                        | d above highway 7 crossing.    | . 4.0                 | 0 4.0                | 4.0                  | 9 4.0   | 4.0         | 4.0         | 4.0       | 4.0                    | 9 4.0               | 4.0        | 4.0          | 1.0                 |               | 8.66                 | 20.37                 | 29.03                     |             | •                                       |

Table 28. Reference habitat ratings for Burnt River stream reaches.

|                             |  |                 |                       |                      |                      |               |            |            |                |                    |                     |            |                |                     | No Error             |                       |                       |                           |             |  |  |
|-----------------------------|--|-----------------|-----------------------|----------------------|----------------------|---------------|------------|------------|----------------|--------------------|---------------------|------------|----------------|---------------------|----------------------|-----------------------|-----------------------|---------------------------|-------------|--|--|
|                             | Attribute  | Confidence      | 1.5                   | 1.5                  | 1,5                  | 1.5           | 1.5        | 2.0        | 2.0            | 2.0                | 2.0                 | 2.0        | 2.0            |                     |                      |                       | Error                 |                           |             |  |  |
|                             | Attri  | bute Toggle     | 1                     | 1                    | 1                    | 1             | 1          | 1          | 1              | 1                  | 1                   | 1          | 1              |                     |                      | © 2003                | Mobrand               | Biometrics,               | Inc.        |  |  |
| Reach Name                  | Description  | Not Rated       | Riparian<br>Condition | Channel<br>stability | Habitat<br>Diversity | Fine sediment | High Flow  | Low Flow   | Oxygen         | Low<br>Temperature | High<br>Temperature | Pollutants | Obstructions   | Reach<br>Confidence | <b>Documentation</b> | Miles of<br>Mainstern | Miles of<br>Tributary | Total Miles of<br>Habitat | Error Check |  |  |
| Burnt-1                     | From mouth of Burnt R at the Bro                                   | wnlee Resen     | 2,0                   | 2,0                  | 2.0                  | 1.0           | 2,0        | 2.0        | 4.0            | 4.0                | 1.0                 | 3,0        | 3.0            | 1.5                 |                      | 5.55                  | 57.90                 | 63.45                     |             |  |  |
| Burnt 1-Durbin              |  |                 |                       |                      |                      |               |            |            |                |                    |                     |            |                |                     |                      |                       |                       |                           |             |  |  |
| Creek<br>Burnt-2            | Entire Durbin Creek watershed.                                     |                 | 2,0                   | 2.0                  | 2,5                  | 2.0           | 2.0<br>2.0 | 1,5<br>2,0 | 4.0<br>4.0     | 4.0<br>4.0         | 2,0                 | 4.0<br>3.0 | 2.0<br>3.0     | 1.5<br>1.5          |                      | 9.20                  | 22.14<br>78.68        | 31,35<br>84,70            |             |  |  |
| Dixie Cr                    | From bridge at river elevation 216                                 |                 | 2.0                   | 2,0                  | 2.0                  | 1.0           | 2.0        | 2.0        | 4.0            | 4.0                | 1.0                 | 3.0        | 3.0            | 1.5                 |                      | 6.02                  | 78.68                 | 84.70<br>170.86           |             |  |  |
| Dixie Cr NF                 | Entire Dixie Cr watershed, except<br>Entire Dixie Cr NF watershed. | NF/SF.          | 2,0                   | 2.0                  | 1.5                  | 1.5           | 1.5        | 2.0        | 4.0            | 4.0                | 1.0                 | 2.5        | 3.5            | 1.5                 |                      | 11.23                 | 181.97                | 193.20                    |             |  |  |
| Dixie Cr SF                 | Entire Dixle Cr NF watershed.                                      |                 | 3.0                   | 3.0                  | 2.5                  | 2.0           | 2.5        | 2.0        | 4.0            | 4.0                | 3.5                 | 2.5        | 3.0            | 1.5                 |                      | 9.60                  | 145.78                | 155.38                    |             |  |  |
| Burnt-3                     | From Dixie Cr to just above the 24                                 | 100 ft level ne | 2.0                   | 2.0                  | 2.0                  | 1.0           | 2.0        | 2.0        | 4.0            | 4.0                | 1.0                 | 3.0        | 3.0            | 1.5                 |                      | 6.34                  | 20.34                 | 26.68                     |             |  |  |
| Burnt-3 Sisely              |  |                 | 2,0                   | 2.0                  | 2.0                  | 1.0           | 2.0        | 2.0        |                | 7.0                | 2.0                 | 0.0        | 0.0            | 1.5                 |                      | 0.04                  | 20.04                 | 20,00                     |             |  |  |
| and Jordan                  |  |                 |                       |                      |                      |               |            |            |                |                    |                     |            |                |                     |                      |                       |                       |                           |             |  |  |
| Creeks                      | Entire Jordan and Sisley Cr water                                  | sheds combi     | 2.0                   | 2.0                  | 1,5                  | 1,5           | 1.5        | 2.0        | 4.0            | 4.0                | 1.0                 | 2.5        | 2.5            | 1.5                 |                      | 3.03                  | 90.31                 | 93.35                     |             |  |  |
| Burnt-4                     | From Dixie Cr to just above the 24                                 | 100 ft level ne | 2,0                   | 2.0                  | 2.0                  | 1.0           | 2.0        | 2.0        | 4.0            | 4.0                | 1.0                 | 3.0        | 3.0            | 1.5                 |                      | 5.69                  | 63.26                 | 68.95                     |             |  |  |
| Burnt-5                     | From Swayze Cr to Powell Cr, inc                                   | luding all trib | 2,0                   | 2.0                  | 2.0                  | 1.0           | 2.0        | 2.0        | 4.0            | 4.0                | 1.0                 | 3.0        | 3.0            | 1.5                 |                      | 5.28                  | 142.21                | 147.49                    |             |  |  |
| Manning                     | Entire Manning Cr watershed.                                       |                 | 2,0                   | 3.0                  | 2.5                  | 2,5           | 3.0        | 2.5        | 4.0            | 4.0                | 1.5                 | 2.0        | 2.5            | 1.5                 |                      | 11.55                 | 162.10                | 173.65                    |             |  |  |
| Pritchard/Lawre             |  |                 |                       |                      |                      |               |            |            |                |                    |                     |            |                |                     |                      |                       |                       |                           |             |  |  |
| nce Cr                      | Entire Pritchard Cr watershed, exe                                 | cept Durkee     | 2.0                   | 3.0                  | 2.5                  | 2.5           | 3.0        | 2.5        | 4.0            | 4.0                | 1.5                 | 2.0        | 2.0            | 1.5                 |                      | 13.02                 | 229.87                | 242.90                    |             |  |  |
| Durkee Cr                   | Entire Durkee Cr watershed.  |                 | 2,0                   | 3.0                  | 2.5                  | 2.5           | 3.0        | 1,0        | 4.0            | 4.0                | 1.0                 | 1.0        | 1.5            | 1.5                 |                      | 10.01                 | 137.53                | 147.54                    |             |  |  |
| Alder Cr-1                  | From mouth at Pritchard Cr to I-84                                 | 4 E bound cro   | 2,0                   | 2.0                  | 2,0                  | 2.0           | 2,5        | 1,5        | 4.0            | 4.0                | 1,5                 | 1,5        | 1,5            | 1.5                 |                      | 10.05                 | 177.38                | 187.43                    |             |  |  |
| Alder Cr-2                  | Entire Alder Cr watershed I-84 E t                                 | oound crossir   | 2,0                   | 2,0                  | 2.0                  | 2.0           | 2,5        | 1,5        | 4.0            | 4.0                | 1.5                 | 1,5        | 1.5            | 1.5                 |                      | 7.67                  | 117.96                | 125.63                    |             |  |  |
| Burnt-6                     | From Powell Cr to Clarks Cr, inclu                                 | iding all tribs | 3.0                   | 3.0                  | 3,5                  | 2.5           | 2,5        | 2,5        | 4.0            | 4.0                | 1.0                 | 3,5        | 4.0            | 1.5                 |                      | 16.07                 | 189.12                | 205.19                    |             |  |  |
| Clarks Cr                   | Entire Clarks Cr watershed.  |                 | 1.0                   | 1,0                  | 1.0                  | 1,0           | 1,5        | 1,0        | 4.0            | 4.0                | 2.5                 | 2.5        | 1.0            | 1.5                 |                      | 7.95                  | 152.68                | 160.63                    |             |  |  |
| Burnt-7                     | From Clarks Cr to Unity Lake Dan                                   |                 | 2,5                   | 3.0                  | 2,5                  | 1.0           | 2.0        | 2,0        | 4.0            | 4.0                | 1,5                 | 2,5        | 1.0            | 1.5                 |                      | 39.53                 | 165.11                | 204.63                    |             |  |  |
| Auburn Cr                   | Entire Auburn Cr watershed and c                                   | only sections   | 2,0                   | 1.0                  | 2,0                  | 1.0           | 2,0        | 1,0        | 4.0            | 4.0                | 1,5                 | 2,5        | 1.0            | 1.5                 |                      | 6.62                  | 46.26                 | 52.88                     |             |  |  |
| Big Cr-1                    | Entire Big Cr watershed.   |                 | 2,5                   | 2.0                  | 3.0                  | 2.0           | 2.0        | 2.5        | 4.0            | 4.0                | 1,5                 | 2,5        | 1.0            |                     |                      | 11.40                 | 118.96                | 130.36                    |             |  |  |
| Camp Cr-1                   |  |                 |                       |                      |                      |               |            |            |                |                    |                     |            |                |                     |                      |                       |                       |                           |             |  |  |
| (Burnt)                     | From mouth at Burnt R to Higgins                                   | Reservoir in    | 2,0                   | 3,0                  | 2,0                  | 2,0           | 3.0        | 3,0        | 4.0            | 4.0                | 2,5                 | 4.0        | 2,5            |                     |                      | 3.07                  | 15.42                 | 18.50                     |             |  |  |
| Camp Cr-2<br>(Burnt) and EF |  |                 |                       |                      |                      |               |            |            |                |                    |                     |            |                |                     |                      |                       |                       |                           |             |  |  |
| to Milk                     | From Higgins Reservoir to Milk C                                   | eek on EE in    | 2,0                   | 3.0                  | 2,0                  | 2.0           | 3.0        | 3.0        | 4.0            | 4.0                | 2,5                 | 4.0        | 4.0            |                     |                      | 3.86                  | 97.22                 | 101.08                    |             |  |  |
| Camp Cr EF                  |  | CER ON LI III   | 2,0                   | 5.0                  | 2.0                  | 2.0           | 5.0        | 5.0        | <del>.</del> . | 4.0                | 2.5                 | 4.0        | <del>.</del> . |                     |                      | 5.00                  | 31.22                 | 101,00                    |             |  |  |
| (Burnt) above               |  |                 |                       |                      |                      |               |            |            |                |                    |                     |            |                |                     |                      |                       |                       |                           |             |  |  |
| Milk                        | Entire EF watershed from Milk Cr                                   | to headwate     | 3.0                   | 2.0                  | 3.0                  | 2.0           | 2,5        | 3.0        | 4.0            | 4.0                | 2.5                 | 4.0        | 1.0            |                     |                      | 8.50                  | 62.00                 | 70.49                     |             |  |  |
| Camp Cr WF                  |  |                 |                       |                      |                      |               |            |            |                |                    |                     |            |                |                     |                      |                       |                       |                           |             |  |  |
| (Burnt)                     | Entire Camp Cr WF watershed, e                                     | xcept NF and    | 3.0                   | 3,5                  | 3.5                  | 3.0           | 3,5        | 3.0        | 4.0            | 4.0                | 3.0                 | 4.0        | 3.0            |                     |                      | 9.30                  | 53.50                 | 62,80                     |             |  |  |
|                             |  |                 |                       |                      |                      |               |            |            |                |                    |                     |            |                |                     |                      |                       |                       |                           |             |  |  |
|                             | Entire NF and SF watersheds with                                   | nin WF Camp     | 2,0                   | 2,5                  | 2,5                  | 2.0           | 2,5        | 2,0        | 4.0            | 4.0                | 2,5                 | 4.0        | 3,5            |                     |                      | 3.52                  | 14.09                 | 17.60                     |             |  |  |
| Burnt-8                     | From Unity Reservoir Dam to Whi                                    | ited Reservoi   | 3.5                   | 3.5                  | 3.0                  | 3.5           | 3.5        | 2.5        | 4.0            | 4.0                | 2.5                 | 4.0        | 1.0            | 1                   |                      | 0.50                  | 79.32                 | 79.81                     |             |  |  |
| Job Cr                      | Entire Job Cr watershed, and only                                  |                 | 3.5                   | 3,5                  | 3.0                  | 3.5           | 3,5        | 2,0        | 4.0            | 4.0                | 2.0                 | 4.0        | 0.0            | 1                   |                      | 10.08                 | 78.82                 | 88.90                     |             |  |  |
| Burnt SF-1                  | Frrom Whited Reservoir Dam to E                                    |                 | 3.5                   | 3,5                  | 3.0                  | 3,5           | 3,5        | 3.0        | 4.0            | 4.0                | 3,5                 | 4.0        | 1.0            | 1                   |                      | 4.45                  | 11.71                 | 16,16                     |             |  |  |
| Burnt SF-2                  | Entire Burnt SF watershed from B                                   |                 | 3.5                   | 3.5                  | 3.0                  | 3.5           | 3,5        | 3.0        | 4.0            | 4.0                | 3.5                 | 4.0        | 4.0            | 1                   |                      | 7.26                  | 7.26                  | 14.52                     |             |  |  |
| Burnt NF-1                  | From mouth at Burnt R to and inc                                   |                 | 2,5                   | 2,5                  | 2.0                  | 1,0           | 2.5        | 3.0        | 4.0            | 4.0                | 1,5                 | 4.0        | 4.0            | 1                   |                      | 6.47                  | 68.75                 | 75.22                     |             |  |  |
| Burnt MF                    | Entire Burnt MF watershed, and o                                   | nly sections (  | 3,5                   | 3,5                  | 3,5                  | 3.0           | 3.0        | 2,5        | 4.0            | 4.0                | 1,5                 | 4.0        | 1.0            | 1                   |                      | 10.99                 | 62.28                 | 73,27                     |             |  |  |
| Burnt WF                    | Entire Burnt WF watershed.   |                 | 3.0                   | 3,5                  | 3.5                  | 3,0           | 3.0        | 2,5        | 4.0            | 4.0                | 2,5                 | 4.0        | 2.0            | 1                   |                      | 5.36                  | 51.29                 | 56.65                     |             |  |  |
| Burnt NF-2                  | From China Cr at King Ranch to 1                                   | rout Cr inclu   | 3,5                   | 3,5                  | 3,5                  | 3,0           | 3,5        | 2,5        | 4.0            | 4.0                | 3,0                 | 4.0        | 1.0            | 1.5                 |                      | 7.30                  | 45.93                 | 53.23                     |             |  |  |
| Trout & Com- Co             | From Treat Onto Library 7  | ine include     |                       |                      | 2.0                  | 2.0           | 25         | 25         | 10             | 10                 | 2.0                 | 10         | 10             |                     |                      | 0.67                  | 20.00                 | 47.00                     |             |  |  |
| Burnt NF-3                  | From Trout Cr to Highway 7 cross                                   |                 | 2.5                   | 2.5                  | 3.0                  | 2,0           | 2.5        | 2.5        | 4.0            | 4.0                | 3.0                 | 4.0        | 1.0            | 1.5                 |                      | 9.17                  | 38.63                 | 47.80                     |             |  |  |
| Burnt NF-3<br>Burnt NF-4    | Entire Trout Cr and Camp Cr wate                                   |                 | 1,5                   | 1.5<br>3.0           | 1.0<br>3.0           | 1.0<br>2.0    | 1.0<br>3.0 | 1,5<br>3.0 | 4.0<br>4.0     | 4.0<br>4.0         | 2,0<br>2,5          | 4.0<br>4.0 | 1.0<br>4.0     | 1.5<br>1.5          |                      | 9.10<br>8.66          | 29.47                 | 38,56<br>29.03            |             |  |  |
| DUCTU INC-4                 | Entire Burnt NF watershed above                                    | nighway / cr    | 3.0                   | 3.0                  | 3.0                  | 2.0           | 3.0        | 3,0        | 4.0            | 4.0                | 2.5                 | 4.0        | 4.0            | 1.5                 |                      | 0.00                  | 20.37                 | 29.03                     |             |  |  |

 Table 29.
 Current Habitat Ratings for Burnt River subbasin stream reaches.

# Species habitat hypothesis Focal Species: Redband in Burnt River

|                         | pawning/incubation | Summer Rearing  | Vinter Rearing | Migration     | Error Checl |
|-------------------------|--------------------|-----------------|----------------|---------------|-------------|
|                         |                    |                 |                |               |             |
| Life Stage Rank (1-4)   | 4.0                | 3.5             | 2.5            | 2.0           |             |
| Assign a weight to each | attribute (0-2)    | relative to its | s importance   | to the life s | tage        |
| Riparian Condition      | 1.5                | 2.0             | 1.5            | 0.5           |             |
| Channel stability       | 1.5                | 2.0             | 2.0            | 1.0           |             |
| Habitat Diversity       | 1.5                | 2.0             | 2.0            | 1.0           |             |
| Fine sediment           | 2.0                | 1.0             | 2.0            | 0.0           |             |
| High Flow               | 1.5                | 0.5             | 2.0            | 2.0           |             |
| Low Flow                | 1.0                | 2.0             | 0.5            | 1.5           |             |
| Oxygen                  | 2.0                | 2.0             | 2.0            | 2.0           |             |
| Low Temp                | 2.0                | 0.0             | 1.0            | 0.0           |             |
| High Temp               | 1.0                | 2.0             | 0.0            | 0.0           |             |
| Pollutants              | 2.0                | 2.0             | 2.0            | 2.0           |             |
| Obstructions            | 0.0                | 0.0             | 0.0            | 2.0           |             |
|                         |                    |                 |                |               |             |

Error Check

Table 30. Species habitat hypothesis for redband trout in the Burnt River subbasin.

| Confidence Ratings     |              | Species habitat range<br>Focal Species: Redband in Burnt River |         |            |           |                        |              |            |           |            |            |                     |             |  |  |  |
|------------------------|--------------|--|---------|------------|-----------|------------------------|--------------|------------|-----------|------------|------------|---------------------|-------------|--|--|--|
| 0 = Speculative        |              |  | Focal S | pecies: l  | Redband   | l in Burn <sup>.</sup> | t River      |            |           |            |            |                     | Error       |  |  |  |
| 1 = Expert Opinion     |              |  |         | Assign a   | weight to | each attril            | oute (0-2) r | elative to | the reach | 's importa | nce to the | e life stag         | ge          |  |  |  |
| 2 = Well Documented    |              |  |         | -          | -         |                        |              |            |           |            |            | -                   | Error Check |  |  |  |
|                        | 0-100%       |  | Curre   | nt Range ( | (0-2)     |                        | 0-100%       |            | Refere    | (0-2)      |            | © 2003 Mobrand Bion |             |  |  |  |
|                        |              |  |         |            |           |                        |              |            |           |            |            |                     |             |  |  |  |
|                        |              |  |         |            |           |                        |              |            |           |            |            |                     |             |  |  |  |
|                        |              |  |         |            |           |                        |              |            |           |            |            |                     |             |  |  |  |
|                        | Percent      |  |         |            |           |                        | Percent      | Spawn      |           |            |            |                     |             |  |  |  |
|                        | reach        | Spawn and  | Summer  | Winter     |           |                        | Reach        | and        | Summer    | Winter     |            |                     |             |  |  |  |
| Reach Name             | untilization | incubation   | rearing | rearing    | Migration | Confidence             | utilization  | incubation | rearing   | rearing    | Migratior  | Confidence          | <u>Doci</u> |  |  |  |
| Burnt-1                | 20%          | 0.0  | 0.0     | 1.0        | 1.0       | 1                      | 20%          | 0.0        | 0.0       | 1.5        | 2.0        | 0.5                 |             |  |  |  |
| Burnt 1-Durbin Creek   | 5%           | 0.0  | 0.0     | 0.1        | 0.0       | 1                      | 35%          | 0.0        | 0.0       | 0.1        | 0.0        | 0.5                 |             |  |  |  |
| Burnt-2                | 20%          | 0.0  | 0.0     | 1.0        | 1.0       | 1                      | 25%          | 0.0        | 0.0       | 1,5        | 2.0        | 0.5                 |             |  |  |  |
| Dixie Cr               | 30%          | 0.0  | 0.0     | 1.0        | 1.0       | 1                      | 35%          | 1,5        | 1.0       | 1.5        | 2.0        | 0.5                 |             |  |  |  |
| Dixie Cr NF            | 25%          | 1.0  | 0.0     | 1.0        | 1.0       | 1                      | 30%          | 2.0        | 1.0       | 1,5        | 1.5        | 0.5                 |             |  |  |  |
| Dixie Cr SF            | 35%          | 1.0  | 1.5     | 1.5        | 1.0       | 1                      | 40%          | 2.0        | 2,0       | 1.5        | 1.5        | 0.5                 |             |  |  |  |
| Burnt-3                | 20%          | 0.0  | 0.0     | 1.0        | 1.0       | 1                      | 25%          | 0.0        | 0.0       | 1.5        | 2.0        | 0.5                 |             |  |  |  |
| Burnt-3 Sisely and Jor | 25%          | 1.0  | 2.0     | 0.5        | 1.5       | 1                      | 35%          | 1.5        | 2.0       | 0.5        | 1.5        | 0.5                 |             |  |  |  |
| Burnt-4                | 20%          | 0.0  | 0.0     | 1.0        | 1.0       | 1                      | 25%          | 0.0        | 0.0       | 1.5        | 2.0        | 0.5                 |             |  |  |  |
| Burnt-5                | 20%          | 0.0  | 0.0     | 1.0        | 1.0       | 1                      | 25%          | 0.0        | 0.0       | 1.5        | 2.0        | 0.5                 |             |  |  |  |
| Manning                | 25%          | 1,5  | 0.5     | 1.5        | 0.5       | 1                      | 30%          | 2,0        | 2.0       | 1.5        | 1.5        | 0.5                 |             |  |  |  |
| Pritchard/Lawrence C   | 35%          | 2.0  | 1.0     | 1.5        | 1.0       | 1                      | 40%          | 2.0        | 2,0       | 1.5        | 1.5        | 0.5                 |             |  |  |  |
| Durkee Cr              | 15%          | 0.5  | 0.0     | 1.0        | 0.5       | 1                      | 20%          | 1.0        | 0.5       | 1.5        | 1.0        | 0.5                 |             |  |  |  |
| Alder Cr-1             | 25%          | 1.0  | 0.5     | 1.0        | 1.0       | 1                      | 30%          | 2.0        | 1.5       | 1.0        | 1.5        | 0.5                 |             |  |  |  |
| Alder Cr-2             | 30%          | 1.0  | 0.5     | 1.0        | 1.0       | 1                      | 35%          | 2.0        | 1.5       | 0.5        | 1.5        | 0.5                 |             |  |  |  |
| Burnt-6                | 20%          | 0.0  | 0.0     | 1.0        | 1.0       | 1                      | 20%          | 0.0        | 0.0       | 1.5        | 2.0        | 0.5                 |             |  |  |  |
| Clarks Cr              | 20%          | 0.5  | 1.0     | 1.0        | 1.0       | 1                      | 30%          | 2.0        | 2.0       | 1.5        | 1.5        | 0.5                 |             |  |  |  |
| Burnt-7                | 20%          | 0.0  | 0.0     | 1.0        | 1.0       | 1                      | 20%          | 0.0        | 0.0       | 1.5        | 2.0        | 0.5                 |             |  |  |  |
| Auburn Cr              | 10%          | 0.5  | 0.1     | 0.5        | 0.5       | 1                      | 20%          | 1.0        | 0.5       | 1.0        | 1.0        | 0.5                 |             |  |  |  |
| Big Cr-1               | 25%          | 1.0  | 0.5     | 0.5        | 1.0       | 1                      | 35%          | 1.5        | 1.0       | 1.0        | 1.0        | 0.5                 |             |  |  |  |
| Camp Cr-1 (Burnt)      | 15%          | 0.0  | 0.0     | 0.5        | 0.5       | 1                      | 25%          | 1.0        | 1.0       | 1.0        | 1.5        | 0.5                 |             |  |  |  |
| Camp Cr-2 (Burnt) and  | 20%          | 0.0  | 0.0     | 0.5        | 0.5       | 1                      | 25%          | 1.0        | 1.0       | 1.0        | 1.5        | 0.5                 |             |  |  |  |
| Camp Cr EF (Burnt) ab  | 15%          | 0.5  | 0.5     | 0.5        | 0.5       | 1                      | 20%          | 1.5        | 1.5       | 1.5        | 1.5        | 0.5                 |             |  |  |  |
| Camp Cr WF (Burnt)     | 30%          | 1.5  | 1.0     | 1.0        | 1.0       | 1                      | 35%          | 2.0        | 1.5       | 1.5        | 1.5        | 0.5                 |             |  |  |  |
| NF and SF Camp         | 30%          | 1.5  | 1.0     | 1.0        | 1.0       | 1                      | 35%          | 2.0        | 1,5       | 1.5        | 1.5        | 0.5                 |             |  |  |  |
| Burnt-8                | 10%          | 0.5  | 0.0     | 0.5        | 0.0       | 1.5                    | 25%          | 2.0        | 1.0       | 1.5        | 1.5        | 0.5                 |             |  |  |  |
| Job Cr                 | 10%          | 0.2  | 0.2     | 0.2        | 0.2       | 1                      | 10%          | 0.1        | 0.1       | 0.1        | 0.1        | 0.5                 | <b> </b>    |  |  |  |
| Burnt SF-1             | 20%          | 1.5  | 1.5     | 1.0        | 1.5       | 1.5                    | 25%          | 2.0        | 2.0       | 2.0        | 1.5        | 0.5                 | <b> </b>    |  |  |  |
| Burnt SF-2             | 20%          | 1.5  | 1.5     | 1.0        | 1.5       | 1.5                    | 25%          | 2.0        | 2.0       | 2.0        | 1.5        | 0.5                 | <b> </b>    |  |  |  |
| Burnt NF-1             | 5%           | 0.0  | 0.0     | 0.5        | 1.0       | 1                      | 10%          | 0.5        | 0.5       | 1.0        | 1.5        | 0.5                 | <b> </b>    |  |  |  |
| Burnt MF               | 10%          | 0.0  | 0.0     | 0.1        | 0.1       | 1                      | 15%          | 0.2        | 0.1       | 0.5        | 0.5        | 0.5                 | <b> </b>    |  |  |  |
| Burnt WF               | 10%          | 0.5  | 0.1     | 0.5        | 0.5       | 1                      | 15%          | 0.5        | 0.1       | 0.5        | 0.5        | 0.5                 | <b> </b>    |  |  |  |
| Burnt NF-2             | 25%          | 1.0  | 0.5     | 1.0        | 1.5       | 1                      | 35%          | 1.5        | 1.0       | 1.0        | 1.5        | 0.5                 | <b> </b>    |  |  |  |
| Trout & Camp Cr        | 25%          | 1.0  | 0.5     | 1.0        | 1.5       | 1                      | 35%          | 1.5        | 1.0       | 1.0        | 1.5        | 0.5                 | <b> </b>    |  |  |  |
| Burnt NF-3             | 10%          | 0.5  | 0.5     | 1.0        | 1.0       | 1                      | 35%          | 1.0        | 1.5       | 1.5        | 1.0        | 0.5                 | <b> </b>    |  |  |  |
| Burnt NF-4             | 35%          | 1.0  | 1.5     | 1.5        | 1.0       | 1                      | 50%          | 2.0        | 1.5       | 1.5        | 1.0        | 0.5                 | <b> </b>    |  |  |  |
|                        |              |  |         |            |           |                        |              |            |           |            |            |                     | <u> </u>    |  |  |  |

 Table 31. Species habitat range for redband trout in the Burnt River subbasin.

| Reach Name         Reach N   |                            | NPC= Not present currently<br>Protection Habitat Ranking |                    |                   |                   |               |           |          |        |                 |                  |            |              |  |            | NPR = Not present in reference condition<br>Restoration Habitat Ranking |              |                    |               |           |          |        |                 |                  |            |              |  |
|---|----------------------------|--|--------------------|-------------------|-------------------|---------------|-----------|----------|--------|-----------------|------------------|------------|--------------|--|------------|---|--------------|--------------------|---------------|-----------|----------|--------|-----------------|------------------|------------|--------------|--|
| Burnt 1-Durbin Creak       36       8       4       3       4       9       1       4       10       10       36       3       1       3       5       1       6       7 </th <th>Reach Name</th> <th>Reach Rank</th> <th>Riparian Condition</th> <th>Channel stability</th> <th>Habitat Diversity</th> <th>Fine sediment</th> <th>High Flow</th> <th>Low Flow</th> <th>Oxygen</th> <th>Low Temperature</th> <th>High Temperature</th> <th>Pollutants</th> <th>Obstructions</th> <th></th> <th>Reach Rank</th> <th>Riparian Condition</th> <th>Channel form</th> <th>Channel complexity</th> <th>Fine sediment</th> <th>High Flow</th> <th>Low Flow</th> <th>Oxygen</th> <th>Low Temperature</th> <th>High Temperature</th> <th>Pollutants</th> <th>Obstructions</th> | Reach Name                 | Reach Rank   | Riparian Condition | Channel stability | Habitat Diversity | Fine sediment | High Flow | Low Flow | Oxygen | Low Temperature | High Temperature | Pollutants | Obstructions |  | Reach Rank | Riparian Condition  | Channel form | Channel complexity | Fine sediment | High Flow | Low Flow | Oxygen | Low Temperature | High Temperature | Pollutants | Obstructions |  |
| Burnt-2         24         8         4         4         10         3         9         1         7         11         2         6         5         2         2         6         1         8         9 <th< td=""><td></td><td></td><td></td><td></td><td>4</td><td></td><td>-</td><td></td><td>1</td><td>-</td><td></td><td>2</td><td></td><td></td><td></td><td></td><td>2</td><td></td><td></td><td>1</td><td></td><td></td><td></td><td></td><td></td><td></td></th<>   |                            |  |                    |                   | 4                 |               | -         |          | 1      | -               |                  | 2          |              |  |            |   | 2            |                    |               | 1         |          |        |                 |                  |            |              |  |
| Dixie Cr         30         8         3         6         10         5         9         1         7         11         2         3         11         2         13         11         2         13         11         2         13         11         2         10         10         10         10         10         10         10         10         10         10         10         10         10         11         17         6         2         3         4         10         10         10         10         11         17         10         2         10         10         11         17         10         2         10         10         11         2         6         5         7         10         10         2         11         2         6         2         2         4         17         9         9         9         5         8           Burnt-4         24         8         4         4         10         3         9         1         7         11         2         6         2         6         3         4         9         5         8         8         8         6         10 <td></td> <td></td> <td></td> <td></td> <td>3</td> <td></td> <td></td> <td></td> <td>1</td> <td></td> <td></td> <td>2</td> <td></td> <td></td> <td></td> <td></td> <td>2</td> <td></td> <td></td> <td>1</td> <td></td> <td></td> <td></td> <td></td> <td></td> <td></td>   |                            |  |                    |                   | 3                 |               |           |          | 1      |                 |                  | 2          |              |  |            |   | 2            |                    |               | 1         |          |        |                 |                  |            |              |  |
| Dixie Cr NF         15         6         4         7         7         5         9         1         3         11         2         10         7         4         2         1         6         5         8         10         10         7         3         9           Dixie Cr SF         6         4         2         5         9         7         10         1         11         7         6         2         4         1         10         11         10         10         10         10         10         10         10         10         10         10         10         10         10         10         10         10         10         10   |                            |  |                    |                   | 4                 |               |           |          | 1      |                 |                  | _          |              |  |            |   |              | 2                  |               | 5         | _        |        |                 |                  |            |              |  |
| $ \begin{array}{c c c c c c c c c c c c c c c c c c c $   |                            |  |                    | _                 | 7                 |               |           |          | 1      |                 |                  |            |              |  |            |   |              | - 1                |               |           |          |        |                 |                  |            |              |  |
| Sisely and Jordan Creeks       10       4       3       6       9       8       5       1       7       10       2       11       2       4       3       1       8       5       7       10       10       2       6       9       9       9       9       5       8         Burnt-5       24       8       4       4       10       3       9       1       7       11       2       6       2       2       4       1       7       9       9       9       5       8         Manning       9       2       5       7       4       9       1       3       10       6       11       5       2       6       3       4       9       5       9       9       7       1       8         Durkee Cr       20       7       3       5       2       9       1       10       11       4       5       3       6       9       2       10       10       11       4       5       3       6       9       2       10       10       1       1       4       1       1       1       1       1  |                            | 6  | 4                  | 2                 | 5                 | 9             | 7         | 10       | 1      | 8               | 6                |            | 11           |  | 11         | 7   | 6            | 2                  |               | 4         |          | 10     | 10              | 8                | 1          |              |  |
| Burnt-4         24         8         4         4         10         3         9         1         7         11         2         6         25         6         2         2         4         1         7         9         9         9         5         8           Burnt-5         24         8         4         4         10         3         9         1         7         11         2         6         2         5         6         2         2         4         1         7         9         9         9         5         8           Manning         9         8         2         6         5         4         9         1         2         10         6         11         6         2         6         3         4         9         5         9         9         7         1         8           Durkec Cr         20         7         5         5         2         9         1         4         1         6         9         2         10         10         7         1         8         8         6         1         7         1         8         8         8   | Burnt-3                    | 24   | 8                  | 4                 | 4                 | 10            | 3         |          | 1      | 7               | 11               | 2          |              |  | 25         | 6   | 2            | 2                  | 4             | 1         | 7        | 9      | 9               | 9                | 5          | 8            |  |
| Burnt-5       24       8       4       4       10       3       9       1       7       11       2       6       2       2       4       1       7       9       9       9       5       8         Manning       9       8       2       6       5       4       9       1       2       10       7       11       8       2       6       3       4       9       5       9       9       7       1       8         Pritchard/Lawrence Cr       5       8       2       5       7       4       9       1       10       11       5       2       6       3       4       9       5       9       9       7       1       8       4       5       8       2       8       6       6       17       7       3       8       8       8       4       17       3       8       4       4       7       3       9       1       2       10       11       2       6       32       5       2       7       6       1       3       10       10       11       2       10       10       11       2   | 8 Sisely and Jordan Creeks |  |                    | _                 | 6                 | -             |           |          | 1      | -               |                  |            |              |  |            |   |              | 1                  |               | 5         |          |        |                 |                  |            |              |  |
| Manning       9       8       2       6       5       4       9       1       3       10       6       11       5       2       6       3       4       9       5       9       9       7       1       8         Pritchard/Lawrence Cr       5       8       2       5       7       4       9       1       3       10       6       11       5       2       6       3       4       9       5       9       9       7       1       8         Durkee Cr       20       7       1       8       4       7       3       9       1       2       10       6       11       17       3       8       4       5       9       9       7       1       8         Mider Cr-1       12       8       4       7       3       9       1       2       10       11       2       6       13       4       4       5       3       6       10       11       11       11       11       11       11       11       11       11       11       11       11       11       11       13       11       11 <t< td=""><td></td><td></td><td></td><td></td><td>4</td><td></td><td></td><td></td><td>1</td><td></td><td></td><td></td><td></td><td></td><td></td><td></td><td></td><td></td><td></td><td>1</td><td></td><td></td><td></td><td></td><td></td><td></td></t<>   |                            |  |                    |                   | 4                 |               |           |          | 1      |                 |                  |            |              |  |            |   |              |                    |               | 1         |          |        |                 |                  |            |              |  |
| Pritchard/Lawrence Cr       5       8       2       5       7       4       9       1       3       10       6       11       5       2       6       3       4       9       5       9       9       7       1       8         Durkee Cr       20       7       3       5       5       2       9       1       4       11       8       4       5       8       8       6       1       7       3       8       4       5       8       8       6       1       7       1       8       10       10       7       1       8       8       6       1       7       1       8       10       10       7       1       8       10       10       7       1       8       10       10       1       4       4       5       2       6       10       10       7       1       8       10       10       1       10       11         |                            |  |                    |                   | 4                 |               |           |          | 1      |                 |                  |            |              |  |            |   |              |                    |               | 1         |          |        |                 |                  | 5          |              |  |
| Durkee Cr       20       7       3       5       5       2       9       1       4       11       8       10       17       3       8       4       5       8       2       8       8       6       1       7         Alder Cr-1       12       8       4       4       7       3       9       1       2       10       6       11       4       4       5       2       6       9       3       10       10       7       1       8         Mider Cr-2       12       8       4       4       7       3       9       1       2       10       6       11       6       4       5       3       6       9       7       1       8       4       5       5       2       6       10       7       1       8       4       5       8       4       8       10       10       10       11       2       10       2       11       11       2       10       11       11       11       11       11       11       11       11       11       11       11       12       5       1       11       11  |                            |  |                    |                   |                   |               |           |          | 1      |                 |                  | _          |              |  |            |   |              |                    |               |           |          |        |                 |                  | 1          |              |  |
| Alder Cr-1       12       8       4       4       7       3       9       1       2       10       6       11       4       4       5       2       6       9       3       10       10       7       1       8         Alder Cr-2       12       8       4       9       1       10       1       2       10       6       11       6       4       5       2       6       9       3       10       10       7       1       8         Burnt-6       21       7       5       3       8       4       9       1       10       1       2       6       1       3       8       8       8       4       8       1       7       11       2       10       4       2       5       6       10       10       8       7       1       3       2       4       6       10       10       8       1       11       12       10       3       10       4       5       1       10       10       10       10       11       11       12       13       7       1       3       2       4       13   |                            |  |                    |                   | Ű                 |               |           |          | 1      |                 |                  |            |              |  |            |   |              |                    |               |           |          |        |                 |                  | 1          |              |  |
| Burnt-6       21       7       5       3       8       4       9       1       10       11       2       6       32       5       6       10       10       11       2       6       32       5       2       7       6       13       8       8       4       8       7       9         Burnt-7       23       6       3       5       9       4       8       1       7       11       2       10       21       8       7       5       4       1       6       9       9       3       2         Auburn Cr       29       6       7       5       8       4       9       1       3       10       2       11       13       7       1       3       2       4       6       10       10       8       5       9       8       8       8       7       1       4       10       2       11       13       7       13       4       8       10       10       11       12       5       1       10       10       11       12       13       10       10       10       11       11       10 <t< td=""><td></td><td></td><td></td><td></td><td>-</td><td></td><td></td><td></td><td>1</td><td></td><td></td><td>_</td><td></td><td></td><td></td><td></td><td></td><td></td><td></td><td></td><td></td><td></td><td></td><td></td><td>1</td><td></td></t<>   |                            |  |                    |                   | -                 |               |           |          | 1      |                 |                  | _          |              |  |            |   |              |                    |               |           |          |        |                 |                  | 1          |              |  |
| Clarks Cr       16       8       6       6       10       5       9       1       3       4       2       11       1       4       2       3       5       6       10       8       7       9         Burnt-7       23       6       3       5       9       4       8       1       7       11       2       10       21       8       7       5       4       1       6       9       9       3       2         Auburn Cr       29       6       7       5       8       4       9       1       3       10       2       11       13       7       1       3       2       4       6       10       10       8       5       9         Burnt-7       23       6       7       5       8       4       9       1       3       10       2       11       13       7       13       2       4       6       10       10       11       12       11       12       11       12       11       12       11       12       13       14       15       19       2       4       13       5       7   | Alder Cr-2                 | 12   | 8                  | 4                 | 4                 | 7             | 3         | 9        | 1      | 2               | 10               |            | 11           |  | 6          | 4   | 5            | 3                  |               | 9         | 2        | 10     | 10              | 7                | 1          | 8            |  |
| Burnt-7       23       6       3       5       9       4       8       1       7       11       2       10       21       8       7       5       4       1       6       9       9       9       3       2         Auburn Cr       29       6       7       5       8       4       9       1       3       10       2       11       13       7       1       3       2       4       6       9       9       9       3       2         Big Cr-1       14       5       6       3       9       8       7       1       4       10       2       11       12       5       1       7       3       4       8       10       16       2       9         Camp Cr-1 (Burnt)       34       10       4       6       3       7       1       8       11       1       7       18       2       4       1       3       5       7       8       8       7       1       11       1       11       12       13       11       11       12       14       2       6       8       7       8       8  | Burnt-6                    | 21   | 7                  | 5                 | 3                 | 8             | 4         | 9        | 1      | 10              | 11               | 2          | 6            |  | 32         | 5   | 2            | 7                  | 6             | 1         | 3        | 8      | 8               | 8                | 4          | 8            |  |
| Auburn Cr       29       6       7       5       8       4       9       1       3       10       2       11       13       7       1       3       10       2       11         Big Cr-1       14       5       6       3       9       8       7       1       4       10       2       11       12       5       1       7       3       4       8       10       10       6       2       9         Camp Cr-1       14       5       6       3       9       8       7       1       4       10       2       11       12       5       1       7       3       4       8       10       10       6       2       9       8       9       6       8       7       8       8       11       11       7       18       2       4       14       8       16       14       2       3       16       14       2       3       16       10       111       14       5       1       4       2       3       16       17       18       2       14       10       111       12       14       4       2  |                            |  |                    |                   |                   |               |           |          | 1      |                 |                  |            |              |  |            | 1   |              |                    |               | 5         |          |        |                 |                  |            |              |  |
| Big Cr-1       14       5       6       3       9       8       7       1       4       10       2       11       12       5       1       7       3       4       8       10       6       2       9         Camp Cr-1 (Burnt)       34       10       4       5       7       3       6       1       7       11       1       7       18       2       4       1       3       5       7       9       9       8       9       6         Ir-2 (Burnt) and EF to Milk       33       10       4       6       8       3       7       1       8       11       1       5       19       2       4       1       3       5       6       8       8       7       8       8         p Cr EF (Burnt) above Milk       17       4       8       6       9       1       8       10       1       11       14       5       1       4       8       7       8       8         Camp Cr WF (Burnt)       3       6       3       7       5       9       1       4       10       1       11       10       1       4  |                            |  |                    |                   |                   |               |           |          | 1      |                 |                  |            |              |  |            |   |              |                    |               | 1         |          |        |                 |                  |            |              |  |
| Camp Cr-1 (Burnt)       34       10       4       5       7       3       6       1       7       11       1       7       18       2       4       1       3       5       7       9       9       8       9       6         Cr-2 (Burnt) and EF to Milk       33       10       4       6       8       3       7       1       8       11       1       5       19       2       4       1       3       5       7       9       9       8       8       7       8       8       7       1       8       11       1       5       19       2       4       1       3       5       7       9       9       8       9       6       9       8       9       6       9       8       8       7       8       8       7       8       8       7       9       9       6       9       8       9       6       9       8       9       6       9       8       9       10       11       11       14       5       1       4       2       3       7       9       9       8       9       8       8       7<  |                            |  |                    |                   | 5                 |               |           |          | 1      |                 |                  |            |              |  |            |   |              |                    |               |           |          |        |                 |                  |            |              |  |
| tr-2 (Burnt) and EF to Milk       33       10       4       6       8       3       7       1       8       11       1       5       19       2       4       1       3       5       6       8       8       7       8       8         p Cr EF (Burnt) above Milk       17       4       8       3       9       7       5       1       6       10       1       11       14       5       1       4       2       3       7       9       9       6       9       8         Camp Cr WF (Burnt)       3       6       3       3       7       5       9       1       8       10       1       11       14       5       1       4       2       3       7       9       9       6       9       8         NF and SF Camp       7       7       4       4       8       6       9       1       3       10       111       10       1       4       4       2       6       3       9       9       3       9       4         Burnt SF-1       2       4       3       5       7       6       8       1 <t< td=""><td></td><td></td><td>-</td><td>-</td><td>5</td><td></td><td>-</td><td></td><td>1</td><td></td><td></td><td>2</td><td></td><td></td><td></td><td></td><td></td><td>1</td><td></td><td></td><td></td><td></td><td></td><td></td><td></td><td></td></t<>   |                            |  | -                  | -                 | 5                 |               | -         |          | 1      |                 |                  | 2          |              |  |            |   |              | 1                  |               |           |          |        |                 |                  |            |              |  |
| p Cr EF (Burnt) above Milk       17       4       8       3       9       7       5       1       6       10       1       11       14       5       1       4       2       3       7       9       9       6       9       8         Camp Cr WF (Burnt)       3       6       3       3       7       5       9       1       8       10       1       11       22       1       5       5       2       7       3       9       9       6       9       8         NF and SF Camp       7       7       4       4       8       6       9       1       3       10       1       11       10       1       4       4       2       6       3       9       9       7       9       8         Burnt-8       22       7       5       8       3       5       9       1       4       10       11       10       1       4       4       2       6       3       9       9       3       9       4         Burnt-S-1       2       4       3       5       7       6       8       19       10       1  |                            |  |                    |                   |                   |               |           |          | 1      |                 |                  | 1          |              |  |            |   |              | 1                  |               |           |          |        |                 |                  |            |              |  |
| NF and SF Carp       7       7       4       4       8       6       9       1       3       10       1       11       10       1       4       4       2       6       3       9       7       9       8         Burnt-8       22       7       5       8       3       5       9       1       4       10       1       11       20       8       5       2       7       6       1       9       9       3       9       4         Job Cr       32       4       3       5       7       6       9       1       8       10       1       11       35       6       5       2       8       7       1       9       9       3       9       4         Burnt SF-1       2       4       3       5       7       6       8       1       9       10       1       11       23       4       3       1       5       6       2       8       8       7       8       8         Burnt SF-2       1       4       3       5       7       10       3       6       1       9       1  |                            | 17   |                    |                   |                   |               |           |          | 1      |                 |                  | 1          |              |  | 14         |   |              | 4                  |               |           |          |        |                 |                  |            |              |  |
| Burnt-B       22       7       5       8       3       5       9       1       4       10       1       11       20       8       5       2       7       6       1       9       9       3       9       4         Job Cr       32       4       3       5       7       6       9       1       8       10       1       11       35       6       5       2       7       6       1       9       9       3       9       4         Burnt SF-1       2       4       3       5       7       6       8       1       9       10       1       11       23       4       3       1       5       6       2       8       8       7       8       8         Burnt SF-2       1       4       3       5       7       6       8       1       9       10       1       11       23       4       3       1       5       6       2       8       8       7       8       8         Burnt NF-1       31       8       5       7       10       3       6       1       9       1 <t< td=""><td></td><td></td><td></td><td></td><td>3</td><td>7</td><td>_</td><td></td><td>1</td><td></td><td></td><td>1</td><td></td><td></td><td></td><td>1</td><td></td><td></td><td></td><td></td><td></td><td></td><td></td><td></td><td></td><td></td></t<>   |                            |  |                    |                   | 3                 | 7             | _         |          | 1      |                 |                  | 1          |              |  |            | 1   |              |                    |               |           |          |        |                 |                  |            |              |  |
| Job Cr       32       4       3       5       7       6       9       1       8       10       1       11       35       6       5       2       8       7       1       9       9       3       9       4         Burnt SF-1       2       4       3       5       7       6       8       1       9       10       1       11       23       4       3       1       5       6       2       8       8       7       8       8         Burnt SF-2       1       4       3       5       7       6       8       1       9       10       1       11       23       4       3       1       5       6       2       8       8       7       8       8         Burnt NF-1       31       8       5       7       10       3       6       1       9       11       14       30       4       3       2       1       7       5       8       8       8       8       8       10       11       10       34       8       6       6       4       2       3       9       5       9       16<  |                            |  |                    |                   |                   |               |           |          | 1      | -               |                  | 1          |              |  |            | 1   |              |                    |               |           | 3        |        |                 |                  |            |              |  |
| Burnt SF-1       2       4       3       5       7       6       8       1       9       10       1       11       23       4       3       1       5       6       2       8       8       7       8       8         Burnt SF-2       1       4       3       5       7       6       8       1       9       10       1       11       23       4       3       1       5       6       2       8       8       7       8       8         Burnt NF-1       31       8       5       7       10       3       6       1       9       11       1       4       30       4       3       2       1       7       5       8       8       6       8       8         Burnt MF       35       6       4       4       7       3       8       1       9       11       10       34       8       6       6       4       2       3       3       3       3       7       5       9       1         Burnt WF       19       8       3       3       7       5       9       1       8   |                            |  |                    |                   |                   | 3             |           |          | 1      |                 |                  | 1          |              |  |            |   |              |                    |               |           | 1        |        |                 |                  |            |              |  |
| Burnt SF-2       1       4       3       5       7       6       8       1       9       10       1       11       23       4       3       1       5       6       2       8       8       7       8       8         Burnt NF-1       31       8       5       7       10       3       6       1       9       11       1       4       30       4       3       2       1       7       5       8       8       6       8       8       6       6       4       2       3       9       9       5       9       1       1       10       34       8       6       6       4       2       3       9       9       5       9       1       1       10       34       8       6       6       4       2       3       9       9       5       9       1       1       10       34       8       6       6       4       2       3       7       7       3       1       2       9       9       5       9       6       1       1       11       133       8       5       5       2       7   |                            |  |                    | -                 | Ů                 | 7             | _         |          | 1      | -               |                  | 1          |              |  |            |   |              | 2                  |               |           | 2        |        |                 |                  |            |              |  |
| Burnt NF-1       31       8       5       7       10       3       6       1       9       11       1       4       3       2       1       7       5       8       6       8       8         Burnt MF       35       6       4       4       7       3       8       1       9       11       1       10       34       8       6       6       4       2       3       9       9       5       9       1         Burnt WF       19       8       3       3       7       5       9       1       6       10       1       11       33       4       7       7       3       1       2       9       9       5       9       6         Burnt NF-2       8       6       4       4       7       3       9       1       8       5       5       2       7       1       9       9       4       9       3         Trout & Camp Cr       11       7       5       3       9       4       8       1       10       1       11       16       4       2       6       1       3       5  |                            | 1  |                    | _                 | 5                 | 7             |           |          | 1      |                 |                  | 1          |              |  |            |   |              | 1                  |               |           |          |        |                 |                  |            |              |  |
| Burnt WF       19       8       3       7       7       9       1       1       11       11       133       4       7       7       3       1       2       9       9       5       9       6         Burnt NF-2       8       6       4       4       7       3       9       1       8       10       1       11  |                            | 31   | 8                  | -                 | 7                 | 10            |           |          | 1      | -               |                  | 1          |              |  |            |   |              | 2                  | 1             |           |          |        |                 |                  |            |              |  |
| Burnt NF-2       8       6       4       7       3       9       1       8       10       1       11       31       8       5       5       2       7       1       9       9       4       9       3         Trout & Camp Cr       11       7       5       3       9       4       8       1       6       10       1       11       16       4       2       6       1       3       5       2       7       1       9       9       4       9       3         Burnt NF-3       18       5       4       7       10       8       6       1       3       9       1       11       3       5       2       7       1       9       9       7       9       8       9       7         Burnt NF-3       18       5       4       7       10       8       6       1       3       9       1       11       3       5       2       1       3       4       6       9       9       7       9       8   |                            | 35   | 6                  |                   | 4                 | 7             | 3         |          | 1      | 9               |                  | 1          |              |  | 34         |   |              |                    | 4             | 2         | 3        |        |                 |                  |            | 1            |  |
| Trout & Camp Cr         11         7         5         3         9         4         8         1         6         10         1         11         16         4         2         6         1         3         5         9         9         8         9         7           Burnt NF-3         18         5         4         7         10         8         6         1         3         9         1         11         3         5         2         1         3         4         6         9         9         7         9         8   |                            |  |                    |                   | 3                 | 7             |           |          | 1      |                 |                  | 1          |              |  |            |   |              |                    |               | 1         | 2        |        |                 |                  |            |              |  |
| Burnt NF-3 18 5 4 7 10 8 6 1 3 9 1 11 3 5 2 1 3 4 6 9 9 7 9 8   |                            |  |                    |                   | 4                 | 7             | _         |          | 1      |                 |                  | 1          |              |  |            |   |              | _                  | 2             |           | 1        |        |                 |                  |            |              |  |
|   |                            |  |                    |                   | 3                 |               |           |          | 1      | _               |                  | 1          |              |  |            |   |              | 6                  | 1             |           |          |        |                 |                  |            |              |  |
|   | Burnt NF-3<br>Burnt NF-4   | 18   |                    |                   | 3                 | 10<br>9       | 8         | 6<br>7   | 1      | 3               | 9<br>10          | 1          | 11           |  | 3<br>15    | 5   |              | 1                  | 3             | 4         | 6        | 9      | 9               | 7<br>5           | 9          | 8            |  |

**Table 32.** Protection and restoration ranking for stream reaches in the Burnt River subbasin.